LOWER GWYNEDD TOWNSHIP BOARD OF SUPERVISORS REGULAR PUBLIC MEETING

Tuesday, April 25, 2023, 7:00 p.m.

To join the meeting via Zoom: https://us02web.zoom.us/j/85923133885?pwd=bm4rSXFjYzRLZiswaWU1bG8wYkhIQT09 Call #: 1-646-876-9923 Meeting ID: 859 2313 3885 Passcode: 013232



CALL TO ORDER AND PLEDGE OF ALLEGIANCE

ANNOUNCEMENTS AND PRESENTATIONS

The Board of Supervisors met in executive session prior to tonight's meeting to discuss matters of personnel, real estate and litigation.

PUBLIC COMMENTS

Citizen comments, concerns, questions for items not on the agenda (Comments on agenda items will be taken when those items are discussed by the Board)

BUILDING AND ZONING

- 1. Resolution 2023-30 Preliminary/final land development approval for Gwynedd Mercy Academy High School
- 2. Discussion about purpose of cluster zoning requirements and potential amendments
- 3. Discussion about proposed update to traffic impact fee
- 4. Consideration of an amendment to the Zoning Ordinance removing permit requirements for campaign signs
- 5. Approval of the Assignment & Assumption of Lower Gwynedd Township Subdivision and Land Development Agreement, Stormwater Facilities Maintenance and Operation Agreement, Permits and Approvals related to the 1323 Gypsy Hill Road Subdivision

GENERAL BUSINESS

- 1. Consider appointment of Mimi Gleason as Township Manager and approval of contract
- 2. Approval of amended lease agreement with Wells Fargo Bank
- 3. Authorization for James D. Morrissey, Inc. to utilize the Township property located at 901 Sumneytown Pike (former Texaco Station) as a staging area for the Spring House Intersection Improvement for the duration of the project.
- 4. Award bid for annual milling and paving program to James D. Morrissey, Inc. in the amount of \$310,523.40
- 5. Award bid for annual ultra-thin bonded wearing course, as part of the annual paving program, to Asphalt Maintenance Solutions, Inc. in the amount of \$207,429.41

- 6. Authorize Solicitor to sign the stipulation to settle the property assessment appeal for 1252 Meetinghouse Road
- 7. Authorize purchase of budgeted police vehicles through Costars
- 8. Approve resolution designating bank signatories
- 9. Receipt of invoice history March 2023
- 10. Financials YTD and Balance Sheet March 2023
- 11. Approval of minutes April 11, 2023

COMMITTEE REPORTS

Updates on Township Commissions and Board Subcommittees from Supervisor Liaisons

STAFF UPDATES

Updates from staff on municipal activities and projects – Bethlehem Pike pedestrian improvements update

SUPERVISORS COMMENTS

Comments or questions from the Board of Supervisors

Adjournment

UPCOMING MEETING DATES*

HUMAN RELATIONS COMMISSION BOARD OF SUPERVISORS ENVIRONMENTAL ADVISORY COUNCIL ZONING HEARING BOARD PARKS AND RECREATION PLANNING COMMISSION HISTORICAL ADVISORY COMMITTEE BOARD OF SUPERVISORS	THURS TUES WED THURS MON WED THURS	05/04/2023 05/09/2023 05/10/2023 05/11/2023 05/15/2023 05/17/2023 05/18/2023	7:00 P.M. 7:00 P.M. 7:00 P.M. 6:00 P.M. 6:00 P.M. 7:00 P.M. 6:00 P.M.
BOARD OF SUPERVISORS	TUES	05/23/2023	7:00 P.M.
ZONING HEARING BOARD PARKS AND RECREATION PLANNING COMMISSION HISTORICAL ADVISORY COMMITTEE	MON WED THURS	05/11/2023 05/15/2023 05/17/2023 05/18/2023	6:00 P.M. 7:00 P.M. 6:00 P.M.

*Please check the Township website to confirm meeting dates and times.



MEMORANDUM

ATTN: Board of Supervisors

DATE: Friday, April 21, 2023

FROM: Jamie P. Worman, Assistant Township Manager Jamie Worman

SUBJ: Gwynedd Mercy Academy High School (#22-07LD)

RE: Conditional Preliminary/Final Approval of the Gwynedd Mercy Academy High School Land Development (#22-07LD)

This proposed project is for a building addition to the existing high school that will include a cafeteria, meeting space, counseling offices and storage. New concrete walks and a new paved parking area along with associated stormwater management improvements are also proposed at the Gwynedd Mercy Academy High School located at 1345 Sumneytown Pike. The applicant has received the required reviews by the Township Engineer, Township Traffic Engineer, and the Township Fire Marshal and agree to comply with the review comments contained within. These letters along with the Montgomery County Planning Commission review letter are attached. The project received a recommendation for approval from the LG Planning Commission at their meeting on February 15, 2023, and the applicant presented this plan to the BOS at their meeting on April 11th, 2023. The applicant has agreed to the BOS request to provide an easement for a future trail connection and to also provide additional trees, exhibits depicting the easements and the additional landscaping are attached to this memo. These details will be finalized to the satisfaction of the Township BOS prior to the recording of the land development plans. A link to the land development plan is listed below. The recommended action is that the BOS grant preliminary/final approval to the Gwynedd Mercy Academy High School Land Development (#22-07LD) with the conditions noted above and in the approval Resolution.

Gwynedd Mercy Academy High School (#22-07LD) Plan

LOWER GWYNEDD TOWNSHIP BOARD OF SUPERVISORS MONTGOMERY COUNTY, COMMONWEALTH OF PENNSYLVANIA

RESOLUTION NO. 2023-_____

PRELIMINARY AND FINAL LAND DEVELOPMENT APPLICATION OF GWYNEDD MERCY ACADEMY HIGH SCHOOL 1345 SUMNEYTOWN PIKE (#22-07 LD)

PRELIMINARY AND FINAL LAND DEVELOPMENT APPROVAL

BACKGROUND

A. **GWYNEDD MERCY ACADEMY HIGH SCHOOL** (the "**Applicant**"), is the owner of property located at 1345 Sumneytown Pike (Tax Parcel #39-00-03957-00-9), consisting of +/-42 acres located in the A-Residential District, which presently contains an existing high school with several accessory buildings, athletic fields and facilities, parking areas and access drives (collectively, the "**Property**").

B. The Applicant has filed an application (the "**Application**") proposing a building addition to the existing structure, new concrete walks and a new paved parking area. Proposed utilities will be incorporated into existing public sewer and water infrastructure and additional runoff produced by this new construction will be managed by a proposed basin (collectively, the "**Development**").

C. The Development is more particularly depicted and described in the following plans and reports, all as prepared by Woodrow & Associates, Inc. (collectively, the "**Plans**"):

(1) Preliminary/Final Land Development Plans, consisting of sheets 1 through 16 of 16, dated November 21, 2022, last revised March 13, 2023.

(2) Post-Construction Stormwater Management Report dated November 2022, last revised March 2023.

(3) Erosion and Sedimentation Control Report dated November 2022, last revised March 2023.

(4) Drainage Area Boundary Plans, consisting of sheets 1 through 3 of 3, dated November 21, 2022.

D. Applicant has previously obtained (or will obtain) and provided to the Township all applicable permits from all authorities, agencies and municipalities having jurisdiction, as well as any necessary offsite easements (collectively, the "**Third Party Approvals**").

E. The Applicant desires to obtain preliminary and final land development approval of the Plans from Lower Gwynedd Township in accordance with Section 508 (53 P.S. §10508) of the Pennsylvania Municipalities Planning Code ("**MPC**").

RESOLUTION

NOW, THEREFORE, BE IT RESOLVED that the Lower Gwynedd Township Board of Supervisors (the "**Board**") hereby grants preliminary and final approval of the Development (the "**Approval**"), as depicted in the Plans. The Approval is expressly made subject to the following conditions:

1. The Planning Commission and the Township Engineer have recommended, and the Board has determined that the deferral and waivers requested by the Applicant are necessary to alleviate the undue hardship created by peculiar conditions pertaining to the Property, will not be contrary to the public interest and that the purpose and intent of the Codes of Lower Gwynedd Township are observed. Therefore, the Board waives (or defers) strict compliance with the following provisions of the Lower Gwynedd Township Subdivision and Land Development Ordinance ("SALDO"):

(a) **§1230.19.b**. A waiver to allow consideration and approval of a concurrent Preliminary & Final land development application.

(b) **§1230.37(c)&(e)** & **§1230.61**. A waiver from providing curbing and the dedication of additional right-of-way beyond the existing legal right-of-way for Sumneytown Pike and Evans Road.

(c) **§1230.41(a)** & **§1230.42(a)(1)**. A waiver from the requirement of planting street trees along Sumneytown Pike and Evans Road. Notwithstanding the foregoing, this waiver is expressly conditioned upon the Applicant's submission and the Township Engineer's approval of a revised landscape plan depicting additional plantings.

(d) **§1230.41(g)**. A waiver to allow for greater than ten (10) spaces to be permitted without a landscape strip having a width of ten (10) feet and a waiver from the required 10% parking area to be devoted to landscaping.

(e) **§1230.45**. A waiver from the requirement of sidewalks along all existing and new streets and pedestrian trails to be a minimum width of 8 feet except in such locations as may be determined by the Board of Supervisors. This waiver is intended to apply to frontages along Sumneytown Pike and Evans Road. Notwithstanding the foregoing, this waiver is expressly conditioned upon the Applicant's submission and the Township Engineer's approval of a plan depicting a 15' wide public trail easement along the road frontages to be dedicated to the Township without cost or expense. Such deed(s) of dedication of the easements shall be signed by the Applicant and recorded prior to the issuance of any building permits for the Development.

(f) **§1230.59**. A partial waiver from the requirement of installing monuments along all property corners.

(g) **§1241.401(n)**. A waiver from the requirement of all storm piping being a minimum of 18" diameter and reinforced concrete material.

2. Prior to the recording of the Plans, the Applicant shall revise the Plans to resolve to the satisfaction of the Township, all issues set forth in the Township Engineer's review letter dated April 5, 2023, the entire contents of which are incorporated herein by reference.

3. Prior to the recording of the Plans, the Applicant shall revise the Plans to resolve to the satisfaction of the Township, all issues set forth in the Township Fire Marshal's review letter

dated December 9, 2021, which was further revised pursuant to an email and memorandum dated February 13, 2023, the entire contents of which are incorporated herein by reference.

4. Prior to the recording of the Plans, the Applicant shall revise the Plans to resolve to the satisfaction of the Township, all issues set forth in the Township Traffic Engineer's review letter dated April 5, 2023, the entire contents of which are incorporated herein by reference.

5. The Applicant shall revise the Plans to satisfy any and all comments of the Township Planning Commission, the Zoning Officer and the Montgomery County Planning Commission, except to the extent such comments are modified or waived by the terms of this Resolution. The Applicant shall revise the Plans to include the location of not less than five (5) EV charging stations which shall be "roughed in" during construction of the subject improvements.

6. Prior to recording the Plans, the Applicant shall provide the Township with all required Third Party Approvals.

7. Prior to recording the Plans, Applicant shall enter into a Land Development and Financial Security Agreement with the Township, in form and content satisfactory to the Township (the "**Development Agreement**"). In the Development Agreement, the Applicant shall post financial security, in form and amount satisfactory to the Township, to guarantee completion of the public improvements depicted in the Plans, in strict accordance with Township criteria and specifications.

8. The Applicant and the Applicant's successors and assigns shall be responsible for the maintenance of all stormwater collection, detention and conveyance facilities depicted in the Plans. Prior to the recording of the Plans, the Applicant shall sign the Township's form of Stormwater Ownership and Maintenance Agreement.

9. Prior to the recording of the Plans, the Applicant shall pay to the Township:

(a) a recreation impact fee in the amount of <u>Nine Thousand Five Hundred</u> <u>Dollars (\$9,500.00)</u>, as required by the Codified Ordinances of Lower Gwynedd Township.

(b) a Stormwater Management Fee in the amount of <u>Eleven Thousand Two</u> <u>Hundred Fifty-Four Dollars and fifty cents (\$11,254.50)</u>, as required by the Codified Ordinances of Lower Gwynedd Township.

(c) a Transportation Impact Fee shall not be required in accordance with the Lower Gwynedd Township Transportation Impact Fee Ordinance.

10. The Development shall be constructed in strict accordance with all decisions and orders, if any, issued by the Lower Gwynedd Township Zoning Hearing Board.

11. The Development shall be constructed in strict accordance with the content of the Plans, notes on the Plans and the terms and conditions of this Preliminary and Final Approval Resolution.

12. Applicant shall provide the Township Manager and the Township Engineer with at least seventy-two (72) hours' notice prior to the initiation of any grading or ground clearing (whether for the construction of public improvements or in connection with individual buildings or additions), so that the Township may certify that all appropriate erosion and sedimentation control

facilities have been properly installed and also that snow fencing or other types of boundary markers (acceptable to the Township) have been installed to protect such trees as are specifically proposed not to be removed from the Property.

13. Consistent with Section 509(b) of the MPC (53 P.S. §10509(b)), the payment of all applicable fees and the funding of all escrows under the Development Agreement must be accomplished within ninety (90) days of the date of this Resolution, unless a written extension is granted by the Board. Until the applicable fees have been paid and the escrows fully funded, the final plat or record plan shall not be signed or recorded. In the event that the fees have not been paid and the escrow has not been funded within ninety (90) days of this Resolution (or any written extension thereof), this Approval shall expire and be deemed to have been revoked.

14. Under the provisions of the MPC, the Applicant has the right to accept or reject the conditions of Approval imposed by the Board. In the absence of a written appeal or a notice of rejection filed within thirty (30) days from the date of this Resolution, the conditions set forth herein shall be deemed to have been accepted by the Applicant. If the Township receives written notice of an appeal or rejection of any of the conditions set forth herein within thirty (30) days from the date of this Resolution, the Approval, the waivers and deferrals granted herein shall be deemed to be automatically rescinded and revoked and the Application shall be considered denied based upon the failure to fully comply with all of the conditions set forth herein, all as authorized by Section 508 of the MPC (53 P.S. §10508).

15. The cost of accomplishing, satisfying and meeting all of the terms and conditions and requirements of the Plans, notes to the Plans, this Resolution, and the Development Agreement, shall be borne entirely by the Applicant and shall be at no cost to the Township.

16. If any provision of this Resolution or application thereof to any person or circumstance shall be held invalid, such invalidity shall not affect the other provisions, or application thereof, of this Resolution which can be given effect without the invalid provision or application, and to this end the provisions of this Resolution are hereby declared to be severable.

APPROVED at the public meeting of the Lower Gwynedd Township Board of Supervisors held on the 25th day of April, 2023.

ATTEST:

LOWER GWYNEDD TOWNSHIP BOARD OF SUPERVISORS

MIMI GLEASON, TOWNSHIP SECRETARY DUCKETT, CHAIRPERSON

By:_____ DANIELLE A.

ACCEPTED BY THE APPLICANT:

GWYNEDD MERCY ACADEMY HIGH SCHOOL

By:______ AUTHORIZED REPRESENTATIVE

Print Name:_____

Title:_____

Dated:_____, 2023

MONTGOMERY COUNTY BOARD OF COMMISSIONERS

VALERIE A. ARKOOSH, MD, MPH, CHAIR KENNETH E. LAWRENCE, JR., VICE CHAIR JOSEPH C. GALE, COMMISSIONER



MONTGOMERY COUNTY PLANNING COMMISSION

Montgomery Courty Courthouse • PO Box 311 Norristown, Pa 19404-0311 610-278-3722 • FAX: 610-278-3941 <u>WWW.MONTCOPA.ORG</u>

> SCOTT FRANCE, AICP EXECUTIVE DIRECTOR

January 4, 2023

Ms. Jamie Worman, Assistant Township Manager Lower Gwynedd Township 1130 North Bethlehem Pike Post Office Box 625 Spring House, Pennsylvania 19477

Re: MCPC # 22-0288-001 Plan Name: Gwynedd Mercy HS addition (1 lot comprising approximately 42.08 acres) Situate: Sumneytown Pike (cross street: Evans Road) Upper Dublin Township

Dear Ms. Jamie Worman:

We have reviewed the above-referenced land development in accordance with Section 502 of Act 247, "The Pennsylvania Municipalities Planning Code," as you requested on December 1, 2022. We forward this letter as a report of our review.

BACKGROUND

The applicant, Gwynedd Mercy Academy High School, is proposing an expansion to the Gwynedd Mercy Academy High School building. The existing multi-story building has a footprint area of 96,166 square feet. Demolition of a portion of the existing building and other site features would be required, and the new construction would increase impervious coverage by 0.57 acres (from 22.25% to 23.62%). A sidewalk would be installed along the parking lot adjacent to the building, as well as a walkway and terrace area on the side of the building addition that would face the existing ball fields. In addition to the high school building, the property contains parking lots and various outdoor sport facilities. A tributary of the Trewellyn Creek is located north of the building and bisects the property.

The property is located in the A Residential Zoning District. Educational uses are permitted in the A Residential district when authorized as a special exception.

COMPREHENSIVE PLAN COMPLIANCE

The proposal is generally consistent with the county's comprehensive plan, *MONTCO 2040: A Shared Vision*, which shows the area as being located in the "Suburban Residential" future land use area. In addition to low-

density residential, institutional uses are identified as one of the primary uses in Suburban Residential areas. Non-residential buildings should have a residential character, with pitched roofs, small building footprints, residential building materials, and residentially-scaled windows and doors. These uses must also be designed to limit potential impacts of traffic, noise, and light. Trees, steep slopes, wetlands, and other sensitive land should be preserved, and appropriate landscaping, buffers, and street trees should be provided by all developments.

RECOMMENDATION

The Montgomery County Planning Commission (MCPC) generally supports the applicant's proposal, however, in the course of our review we have identified the following issues that the applicant and township may wish to consider prior to final plan approval. Our comments are as follows:

REVIEW COMMENTS

PEDESTRIAN CONNECTIVITY

The applicant is proposing a waiver from the Subdivision and Land Development Ordinance (SALDO) Section 1230.45, which requires that sidewalks be provided along both sides of existing and new streets and that pedestrian trails be provided in locations determined by the Board of Supervisors. Portions of Sumneytown Pike currently have sidewalks, including along the frontage of the adjacent Gwynedd Mercy University property. We recommend that the township consider the long-range goals for pedestrian connectivity when determining whether to grant the applicant the sidewalk requirement waiver.

LANDSCAPING

A landscape plan was not submitted with the proposal; therefore our recommendations are made without having reviewed a landscape plan for the site.

- A. <u>Street Trees</u>. The applicant is requesting a waiver from SALDO Section 1230.41(a), which would require that street trees be planted along existing streets. We believe that this proposed land development presents an opportunity to fill any gaps that may exist between street trees along both Evans Road and Sumneytown Pike. We suggest that the township consider the goals for growing the tree canopy and the importance of streetscape design in the township when evaluating the waiver request. We recommend that the applicant examine the health and conditions of the existing street trees to determine if replacement trees are needed in any location along the street frontage.
- B. <u>Stormwater Best Management Practices (BMP)</u>. The applicant is proposing to construct a bio-retention basin area, located between the existing ball field and the wooded area around the Trewellyn Creek tributary. We commend the applicant for proposing a stormwater BMP, which will help to improve water quality of Trewellyn Creek. We recommend that the applicant landscape the bio-retention basin with appropriate shrubs and grasses, and suggest that the applicant reference the Pennsylvania Department of Environmental Protection (DEP) for <u>specific design considerations</u>.

CONCLUSION

We wish to reiterate that MCPC generally supports the applicant's proposal but we believe that our suggested revisions will help to achieve more pedestrian friendly conditions for the development along Sumneytown Pike.

Please note that the review comments and recommendations contained in this report are advisory to the township and final disposition for the approval of any proposal will be made by the municipality.

Should the governing body approve a final plat of this proposal, the applicant must present the plan to our office for seal and signature prior to recording with the Recorder of Deeds office. A paper copy bearing the municipal seal and signature of approval must be supplied for our files. Please print the assigned MCPC number (22-0288-001) on any plans submitted for final recording.

Sincerely,

Claire Warner, Senior Community Planner <u>cwarner@montcopa.org</u> – 610-278-3755

c: Woodrow & Associates, Applicant's Representative Kenneth Amey, AICP, Township Zoning Officer Craig Melograno, Chairman, Planning Commission Mimi Gleason, Interim Township Manager

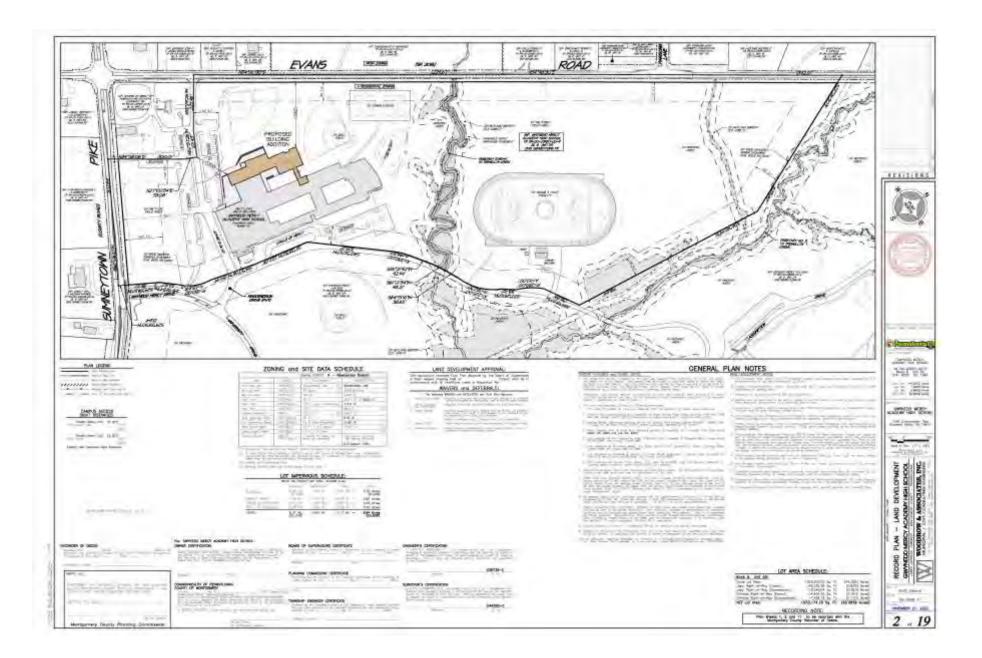
Attachment A: Aerial Image of Site Attachment B: Reduced Copy of Applicant's Proposed Site Plan

ATTACHMENTS A & B



Gwynedd Mercy High School Addition Montgomery Gounty MCPC#220288001







Office of the Fire Marshal

1130 N. Bethlehem Pike--P.O.Box 625--Spring House, PA 19477-0625--(215) 646-5302--FAX (215) 646-3357

MEMORANDUM

TO:	LOWER GWYNEDD PLANNING COMMISSION, PATTY FURBER, MIMI GLEASON, JAMIE WORMAN
FROM:	AL COMLY
DATE:	FEBRUARY 13, 2023

RE: LAND DEVELOPMENT APPLICATION—GWYNEDD MERCY ACADEMY HIGH SCHOOL--BUILDING ADDITION

I have reviewed the most recent submittal of the following drawings prepared in response to questions and concerns raised at a project planning meeting held on January 24, 2023 at Gwynedd Mercy Academy site.

Project Area Development Plan, drawing 6 of 19, dated November 21, 2022, no revisions, prepared by Woodrow & Associates—showing the walkways from the emergency exits on the northwest side of the existing structure and the proposed addition. This plan satisfies the concerns identified in Woodrow letter to the Township (addressed to Patty Furber) dated February 7, 2023 item 1b

First Floor Fire Supression Plan, drawing SKA-002, dated February 3, 2023, received 2-9-2023 electronically, showing the phased plan to achieve full sprinkler installation in the existing building as well as all new construction by the end of the 2034 calendar year. Various interim steps are shown that will be milestone events toward the final 2034 completion. This plan satisfies the concerns identified in Woodrow letter to the Township (addressed to Patty Furber) dated February 7, 2023 item 1a

I find both of these drawings to be acceptable exhibits for inclusion in the final Land Development Documents and to satisfy the fire/ life safety concerns raised by this office in earlier reviews.

Item 1c in the Woodrow letter of February 7, 2023 can be addressed as the construction process continues with the understanding that it will be remote from the building.

Please contact me if questions remain to be answered.



April 5, 2023

File No. 22-12001

Mimi Gleason, Interim Township Manager Lower Gwynedd Township 1130 N Bethlehem Pike P.O. Box 625 Spring House, PA 19477

Reference: Gwynedd Mercy Academy High School TMP #39-00-03957-00-9, Block 8, Unit 55 Preliminary/Final Land Development Plans – Review 2

Dear Ms. Gleason:

Pursuant to your request, Gilmore & Associates, Inc. performed a review of the preliminary/final land development plans for the above-referenced project. Upon review, we offer the following comments for consideration by the Lower Gwynedd Township Board of Supervisors:

- I. <u>Submission</u>
 - A. Preliminary/Final Land Development Plans, consisting of sheets 1 through 16 of 16, dated November 21, 2022, last revised March 13, 2023, as prepared by Woodrow & Associates, Inc. for Gwynedd Mercy Academy High School, located at 1345 Sumneytown Pike.
 - B. Post-Construction Stormwater Management Report dated November 2022, last revised March 2023, as prepared by Woodrow & Associates, Inc.
 - C. Erosion and Sedimentation Control Report dated November 2022, last revised March 2023, as prepared by Woodrow & Associates, Inc., for Gwynedd Mercy Academy High School.
 - D. Drainage Area Boundary Plans, consisting of sheets 1 through 3 of 3, dated November 21, 2022, as prepared by Woodrow & Associates, Inc.
- II. Project Description

The subject property TMP #39-00-03957-00-9, located at 1345 Sumneytown Pike, is situated in the Lower Gwynedd Township A-Residential District. The subject property is accessed from Sumneytown Pike and Evans Road (SR 2016). The tract consists of approximately 42 acres and currently contains an existing high school with several accessory buildings, athletic fields and facilities, parking areas and access drives.

The plans propose a building addition to the existing structure, new concrete walks and a new paved parking area. Proposed utilities will be incorporated into existing public sewer and water infrastructure and additional runoff produced by this new construction will be managed by the proposed basin.

- III. <u>Review Comments</u>
 - A. Zoning Ordinance

We defer all comments with respect to the Lower Gwynedd Township Zoning Ordinance to the Township's Zoning Officer.

65 East Butler Avenue | Suite 100 | New Britain, PA 18901 | Phone: 215-345-4330 | Fax: 215-345-8606

B. <u>Waivers Requested</u>

Pursuant to §1230.09, the Township Board of Supervisors may grant a waiver of the requirements of one or more provisions of this ordinance provided the Applicant proves undue hardship. All waivers shall be formally requested from the Township and shall be in writing and shall accompany and be part of the application for development. The Record Plan shall list the waivers, applicable section numbers, and the date granted as applicable, including any conditions.

The following waiver requests shall be noted on the Record Plan, Sheet 1:

- 1. §1230.19.b A waiver to allow concurrent Preliminary & Final land development application and approval of the project.
- 2. <u>§1230.37(c)&(e) &§1230.61</u> A waiver from providing curbing and the dedication of additional right-ofway beyond the existing legal right-of-way for Sumneytown Pike and Evans Road.
- 3. <u>§1230.41(a) & §1230.42(a)(1)</u> A waiver from the requirement of planting street trees along Sumneytown Pike and Evans Road.
- 4. <u>§1230.41(g)</u> A waiver to allow for greater than ten (10) spaces to be permitted without a landscape strip having a width of ten (10) feet and a waiver from the required 10% parking area to be devoted to landscaping.
- 5. <u>§1230.45</u> A waiver from the requirement of sidewalks along all existing and new streets and pedestrian trails to be a minimum width of 8 feet except in such locations as may be determined by the Board of Supervisors. This waiver is intended to apply to frontages along Sumneytown Pike and Evans Road.
- 6. <u>§1230.59</u> A partial waiver from the requirement of installing monuments along all property corners.
- 7. <u>§1241.401(n)</u> A waiver from the requirement of all storm piping being a minimum of 18" diameter and reinforced concrete material.
- C. Subdivision and Land Development Ordinance

We offer the following comments with respect to the current Lower Gwynedd Township Subdivision and Land Development Ordinance:

- 1. <u>§1230.15</u> The Applicant is responsible for all required approvals, permits, etc. (e.g., Montgomery County Conservation District, PennDOT HOP, Fire Marshal, PADEP, etc.).
- 2. <u>§1230.19</u> The following general information shall be provided or revised on the plans:
 - a. The Landscape Requirements Table on the Development and Landscape Plan, Sheet 6, shall be revised to note the correct tree replacement section, §1230.41(i).
 - b. The plans shall be revised to provide additional spot elevations at the proposed ADA curb ramp to ensure the accessibility slope requirements are met.
- 3. <u>§1230.33</u> The Applicant is required to obtain an NPDES and Erosion & Sediment Control permit from the Montgomery County Conservation District. The Township should be copied on all future correspondence with the Conservation District.
- 4. <u>§1230.40</u> We defer the review of the Traffic Impact Study to the Township Traffic Engineer.
- 5. <u>§1230.62</u> The Applicant shall obtain a "will serve" letter from the water supplier. A copy of the letter shall be provided to the Township. Additionally, the plans shall be submitted to the water supplier for review/approval.

- 6. <u>§1230.63</u> The Applicant shall confirm the existing allocated sewer capacity and prior PA DEP planning approval for the site/project. Additionally, documentation shall be provided as to whether or not the proposed project improvements will increase the need for additional sewer capacity, and if any PA DEP sewage planning is necessary.
- <u>§1236.12(a)&(b)</u> In accordance with this section of the ordinance, the Applicant is required to pay a Recreation Impact Fee for non-residential developments. The required fee is to be calculated as \$500 per 1000 square feet being constructed. As such, for the building addition of approximately 19,000 sf, the total Recreation Impact Fee would be \$9,500.00.
- 8. We defer to the Township Traffic Engineer to calculate the impact fee in accordance with the Township's Act 209 Study, if applicable.
- B. Stormwater Management Ordinance

We offer the following comments with respect to the Lower Gwynedd Township Stormwater Management Ordinance (SWMO):

- 1. <u>§1241.401</u> The Applicant shall address the following general plan issues regarding the stormwater management design:
 - a. The plans shall be revised to provide details of the proposed area drains (ST-01 to ST-04) and the 2'x2' box with M Top (ST-05).
 - b. We note that the Profile: ST-01 to ST-07 indicates a pipe size of 8" from ST-05 to ST-07, however, the Profile ST-06 to ST-10 indicates and 12" pipe into ST-07. The plans shall verify all pipe sizes and revise accordingly.
- 2. <u>§1241.704</u> The Applicant will be required to enter into a Stormwater Ownership & Maintenance Agreement with the Township for the proposed on-site stormwater improvements. The document will be prepared by the Township Solicitor and should be executed prior to the plans being recorded.
- 3. In accordance with Lower Gwynedd Township Resolution 2005-16, the Applicant is required to pay a Stormwater Management Facility fee in the amount of \$500 per 1000 cubic feet of storage volume within the proposed BMP's. We calculate the fee to be based on the 100-year water surface elevation to be \$11,254.50.

In order to expedite the review process of the resubmission of the plan, the Applicant should submit a response letter which addresses each of the above comments. Changes that have been made to the application that are unrelated to the review comments should also be identified in the response letter. Additional review comments not referenced in this letter may be made upon review of the revised plan submission.

If you should have any questions, please feel free to contact our office.

Sincerely,

JF.B_111

Edward Brown, P.E. Project Manager Gilmore & Associates, Inc.

EB/sl

cc: Steve Ware, Township Zoning Officer Jamie Worman, Assistant Township Manager Neil A Stein, Esq., Township Solicitor Patty Sexton-Furber, Building Codes Administrator Al Comly, Township Fire Marshal Chad Dixon, AICP, PP, McMahon Associates, Inc. Timothy Woodrow, P.E., Woodrow & Associates, Inc. James Hersh, P.E., Gilmore & Associates, Inc.



April 5, 2023

Ms. Mimi Gleason Interim Manager Lower Gwynedd Township 1130 N. Bethlehem Pike P.O. Box 625 Spring House, PA 19477

RE: **Traffic Review #2 – Preliminary/Final Land Development Plans** Gwynedd Mercy Academy High School Campus Lower Gwynedd Township, Montgomery County, PA McMahon Project No. 822C62.11

Dear Mimi,

Per your request, McMahon, a Bowman company (McMahon) has completed our second (2nd) traffic review for the proposed site modifications to be located on the Gwynedd Mercy Academy High School Campus in Lower Gwynedd Township, Montgomery County, PA. The proposed site modifications will consist of constructing an approximate 19,600 square-foot building addition and parking lot modifications. Access to the school campus will continue to be provided via the existing driveways along Sumneytown Pike and Evans Road (SR. 2016).

The following documents were reviewed in preparation of our comments:

- <u>Preliminary/Final Land Development Plans Gwynedd Mercy Academy High School,</u> prepared by Woodrow & Associates, Inc., last revised March 13, 2023.
- <u>Response to Comments Letter Gwynedd Mercy Academy High School,</u> prepared by Woodrow & Associates, Inc., dated March 13, 2023.

Based on our review of the documents listed above, McMahon offers the following comments for consideration by the Township and action by the applicant's team to address:

- 1. The applicant is requesting a waiver from the following ordinance requirements:
 - Section 1230.37(c) requiring curbing along Sumneytown Pike and Evans Road (S.R. 2016) and provision of a 100-foot ultimate right-of-way along the Sumneytown Pike site frontage and an 80-foot ultimate right-of-way along the Evans Road (S.R. 2016) site frontage.
 - Section 1230.45 requiring sidewalk along the Sumneytown Pike and Evans Road (S.R. 2016) site frontages and pedestrian trails to be a minimum of 8 feet in width.
- 2. According to Section 1230.40(a)(1)D of the Subdivision and Land Development Ordinance, a traffic impact study is required for the proposed building addition. Based on the plans referenced above and supplemental correspondence provided by the applicant, the additional square footage with the expansion will not be utilized to increase the number of students or staff. Therefore, it is unlikely that the expansion of the school will generate additional site traffic.
- 3. Since the existing striped parallel parking spaces located along Reiley's Way will no longer be needed at the start of the Fall 2023 school year due to enrollments projections as noted in the applicant's engineer's



response to comment 5, a "To Be Removed" label should be shown on the plans for these parking spaces and "No Parking" signs should be shown along both sides of the entire length of Reiley's Way.

- 4. A Stop bar should be shown on the plans at following locations:
 - At the stop sign on the northbound and southbound approaches of the westernmost driveways along Reiley's Way leading to/from the parking areas to the southwest of the school.
 - At the stop sign on the southbound approach of the driveway along Reiley's Way on the southwestern corner of the existing building.
- 5. The proposed development is subject to the transportation impact fee of \$2,285 per "new" weekday afternoon peak hour trip. Based on the plans referenced above and supplemental correspondence provided by the applicant, the additional square footage with the expansion will not be utilized to increase the number of students or staff. Therefore, the proposed expansion is not expected to generate "new" weekday afternoon peak hour trips subject to the transportation impact fee.
- 6. If a Highway Occupancy Permit is required from PennDOT or Montgomery County for any modifications to the site frontage within the right-of-way along Evans Road (S.R. 2016) or Sumneytown Pike, the Township and our office must be copied on any plan submissions and correspondence and invited to any meetings.
- 7. In all subsequent submissions, the applicant's engineer must provide a response letter that describes how each specific review comment has been addressed, where each can be found in the plan sheets, or other materials.

We trust that this review letter responds to the Township's request and addresses our review of the materials related to the proposed development apparent to us at this time. If the Township has any questions, or requires further clarification, please contact me.

Sincerely,

Chad Dixson, AICP, PP Senior Project Manager

BMJ/CED

cc: Jamie Worman, Assistant Township Manager Patty Sexton-Furber, Building Codes Administrator James Hersh, P.E., Gilmore & Associates, Inc. Neil Stein, Esquire, Solicitor Steve Ware, Zoning Officer Tim Woodrow, P.E., Woodrow & Associates, Inc.

I:\eng\LOWERGW1\822C62 - Gwynedd Academy HS\Project_Management\Submissions\2023-03-15 LD\Review\2023-04-05 Review Letter #2_Gwynedd Mercy HS.docx

LOWER GWYNEDD TOWNSHIP PLANNING COMMISSION Minutes of February 15, 2023

Present:Rich Valiga, Vice-Chair
Danielle Porreca
Joel Mayor
Maureen Nunn
Stephen Paccione
Rusty Beardsley

Patty Furber, B&Z Administrator Ed Brown, Gilmore & Associates Chad Dixson, McMahon & Assoc.

Absent: Craig Melograno, Chairman

Call to Order:

The meeting of the Lower Gwynedd Township Planning Commission was called to order at 7:00 PM.

Approval of Minutes: January 18, 2023

A motion was made by Ms. Porreca and seconded by Mr. Mayor to approve the minutes of the Lower Gwynedd Township Planning Commission meeting of January 18, 2023. The motion carried unanimously.

1345 Sumneytown Pike Building Addition Gwynedd Mercy Academy High School

#22-07LD

Present for the continuation of the applicant was Mr. Tim Woodrow from Woodrow & Associates, Ms. Christen Pionzio from HRMM&L, Ms. Shannon Abraham from KCBA Architects and Gwynedd Mercy Academy High School President, Ms. Denise Marbach.

Ms. Pionzio stated that during their last appearance in front of the board, she left with a list and wanted to inform the board of their progress. They consolidated the street improvements along Sumneytown Pike which consisted of the curbing along Sumneytown Pike & Evans Rd. which was submitted. Ms. Pionzio explained that their landscape architect went out to the site, calculated the required trees versus the existing street trees and found that they do comply with the required number and quantity, but

spacing was an issue. Ms. Pionzio stated that they submitted a landscaping chart with Mr. Woodrow's latest submission. Ms. Pionzio stated that she met with both the Fire Marshal, Mr. Al Comly and Mr. Dixson from McMahon & Associates.

Ms. Pionzio stated that during the site meeting, they decided that the construction entrance would be moved to avoid headlights shining into the adjacent neighboring houses. Ms. Pionzio stated that they have been in touch with one neighbor and that Ms. Marbach would be in touch with the rest of the neighbors on Evans Rd. Mr. Valiga wanted to know more about moving the construction entrance. Mr. Woodrow explained that during his walk with Mr. Dixson that they found it would be more appropriate to slide the construction entrance down due to sight distance issues and the impact on the adjacent neighbors. Mr. Woodrow stated that the placement of the revised entrance would utilize the existing softball field for the construction staging area, and parking for the contractors.

Ms. Pionzio wanted to discuss the environmentally friendly list that was submitted by KCBA's letter dated February 6, 2023. Ms. Pionzio went through the list that included all stainable strategies that would be implemented with the new building addition. Ms. Pionzio stated that the school will be adding five EV charging stations and could possibly add fifteen more in the future (if the demand is needed). Ms. Nunn stated that the list was very well received by the members of the EAC (Environmental Advisory Council).

Ms. Pionzio stated that they met with Mr. Comly on January 24th and they came up with a sprinkler plan. Mr. Woodrow stated that the phasing plan would include a trunk line that would set up the rest of the building for future sprinklers. This work is to be completed by 2034. Mr. Woodrow stated that Mr. Comly felt comfortable with the proposed plan and that they are making good progress. Mr. Woodrow stated that Mr. Comly requested to extend the sidewalk to make sure there was a safe passageway for escape if needed. Mr. Mayor wanted to know how much of the building is sprinklered? Ms. Marbach stated around 20%, Mr. Woodrow stated once the addition is completed more than half the building would be sprinklered. Mr. Beardsley wanted to know why would this take so long to complete? Ms. Pionzio stated that this is all cost-driven, and funds need to be raised in order to do this in phases.

Mr. Woodrow explained to the board members that they had a site meeting with Mr. Dixson regarding sight distance. Mr. Woodrow explained about the existing drive off of Evans Rd., there was a concern regarding the sight distance from the driveway to the signal on Sumneytown Rd. Mr. Woodrow stated that to make sure this is a safe drive, McMahon went out and conducted sight distance measurements and found the sight distance sufficient for the driveway. Mr. Woodrow stated they discussed circulation patterns through the parking lots and EMS access and felt comfortable that everything is generally in order. Mr. Dixson stated that they did go out and the concern was if someone

was sitting at the drive looking to exit to the left, there was a slight change on the vertical grade. He stated they did measurements and it does meet PennDOT's minimum criteria for safe sight distance. Mr. Dixson stated that there are still a few outstanding issues with internal circulation, flows and signage, but felt comfortable that they would be able to work it out.

Mr. Valiga wanted to know about the trees. Mr. Woodrow stated that after the sight walk with their landscape architect, they feel comfortable that they can comply with everything in Gilmore's review letter. Mr. Valiga brought up the MCPC review letter that stated the health and quality of the existing trees, he wanted to know if anyone assessed the existing trees? Mr. Woodrow stated that they didn't see many dead or dying trees, but some of the parking lot trees should be replaced. Their landscape architect would work with Gilmore's office regarding what trees should be replaced and they would come up with a parking lot landscaping plan. Mr. Woodrow stated that they are not removing any trees and that even if they did take down a few, there would be plenty of area for replacement trees. Mr. Woodrow stated that the only requirement would be for the parking lot landscaping. Mr. Woodrow stated that this would be part of the revised plans. Mr. Valiga wanted to know more about native and non-native species. Mr. Woodrow stated there are not required to plant any major trees but will plant native species and the new plantings will be 75% native. Ms. Pionzio stated that there are 31 existing trees but are unaware if they are native. Mr. Valiga stated that he wanted to make sure that the trees that are removed are identified and that they are in compliance with the 75% minimum of native species. Mr. Brown stated that he would work with their landscape architect to make sure they are in compliance.

Ms. Nunn wanted to discuss sidewalks. Ms. Nunn explained that she drove out to the site, drove around and there are no sidewalks. She explained that she would like more walkability within the township and that there is no safe way to walk along Sumneytown Pike and Evans Rd. Ms. Nunn stated that it would be nice to have a connection to the Parsons Ln. trail and to see the connections continue. Ms. Pionzio stated there are no sidewalks for a purpose, due to safety concerns for the students. Ms. Pionzio stated that this is a private institution and they do not want to encourage people to walk on their property. Ms. Pionzio stated that there is a big difference between the university and high school, the university has more of an opportunity for the trail connections. Ms. Jamie Worman, Assistant Township Manager and Director of Building & Zoning, was in the audience and stated that the county also identified the same issue with pedestrian connectivity in their review letter. Ms. Worman stated that the township would like them to revisit this issue. Ms. Pionzio stated that she would explain the same security issue to the county. Mr. Paccione stated that he would rather see the funds be spent on sprinklers for the remainder of the building.

Mr. Valiga wanted to know more about the stormwater. Mr. Woodrow stated that the vast majority of all the stormwater runoff from the new building would be directed to the new basin that would be discharged through the channel that bisects the property. Mr. Woodrow stated that they had meetings with the county conservation district and that they will soon apply for an NPDES permit. Mr. Brown stated he had no issue with the waiver. Mr. Brown wanted to know about the manhole (D9) for the stormwater pipe if the location could be shifted from the outfield of the softball field. Mr. Woodrow replied that the manhole would be relocated.

A motion was made by Mr. Paccione and seconded by Mr. Beardsley to recommend this application for preliminary/final land development approval by the Board of Supervisors based on the following conditions listed below by Mr. Valiga:

- 1) The PC recommends approval of the following waivers regarding:
 - a. Not providing curbing, dedications, tree plantings and sidewalks along Sumneytown Pike and Evans Rd.;
 - b. Storm piping at a minimum of 18" and reinforced concrete material.
- 2) There should be a determination after an evaluation of the health of existing trees and replacement trees to ensure they comply with the 75% requirement of native species;
- 3) Applicant is to comply with the Gilmore review letter dated January 12, 2023, and McMahon's review letter dated January 12, 2023 (Ms. Pionzio stated that some of the comments would go away since they have met with Mr. Dixson and requested this condition be to the extent required by McMahon's next review letter);
- 4) Applicant to follow the recommendation letter from KCBA Architects dated February 6, 2023 and Fire Marshal, Al Comly's review letter dated February 13, 2023.

The motion passed with a 6-0 vote.

Lower Gwynedd Township:

1. Proposed Zoning Ordinance Amendment - Flag Lots:

There were no comments from the board members regarding the proposed ordinance.

A motion was made by Mr. Paccione and seconded by Mr. Beardsley to recommend the Proposed Zoning Ordinance Amendment – Flag Lots for final approval to the Board of Supervisors. The motion carried unanimously.

2. Proposed Ordinance SALDO Amendment – Tree Preservation, Maintenance & Replacement:

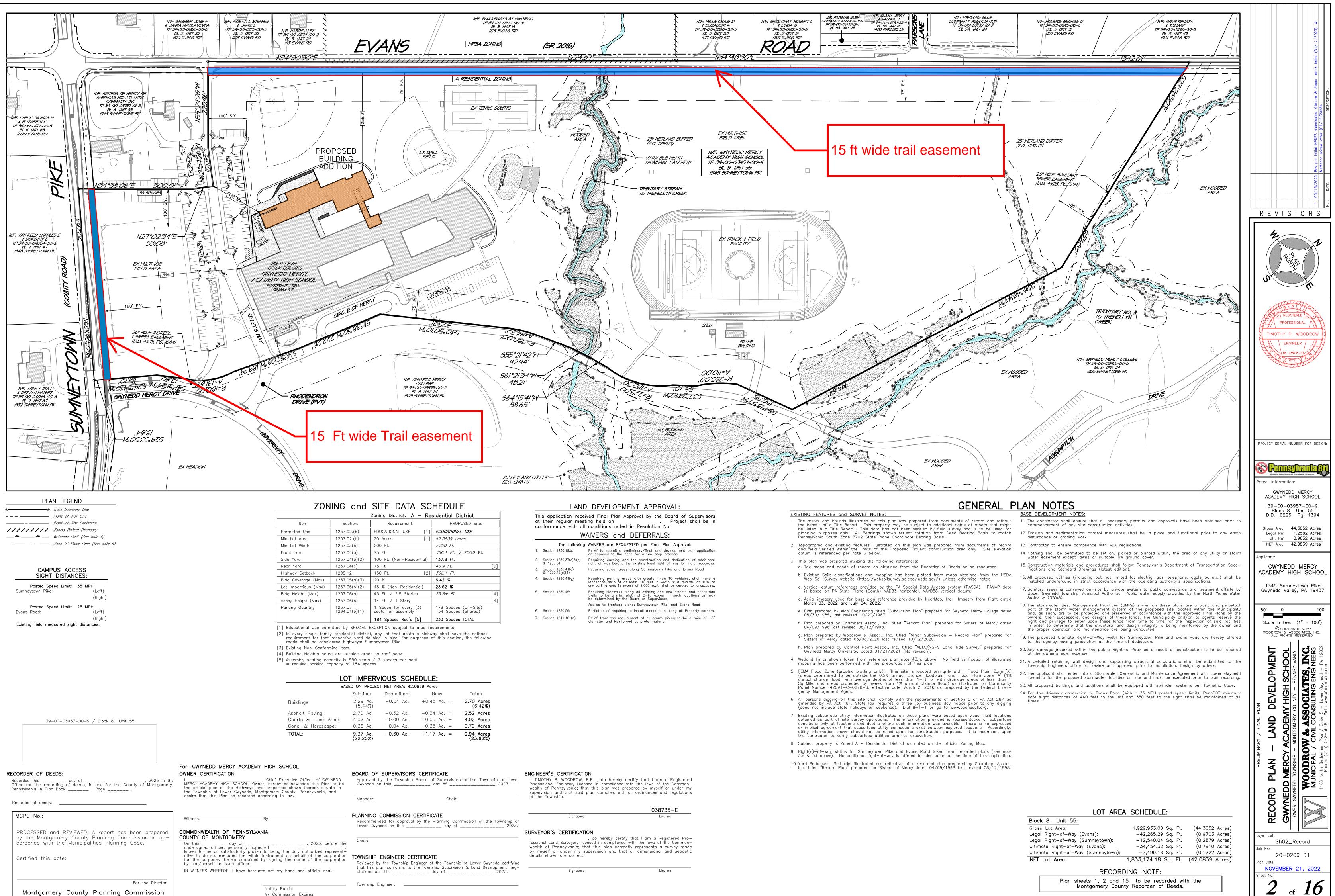
The board members found that Section 2 paragraph (j), specifically "any tree lost or destroyed within (5) years prior to the submission of a subdivision" was confusing and that it should be rewritten for more clarification.

A motion was made by Mr. Paccione and seconded by Mr. Beardsley to recommend Section 2; paragraph (j) be rewritten.

The motion passed with 6-0 vote.

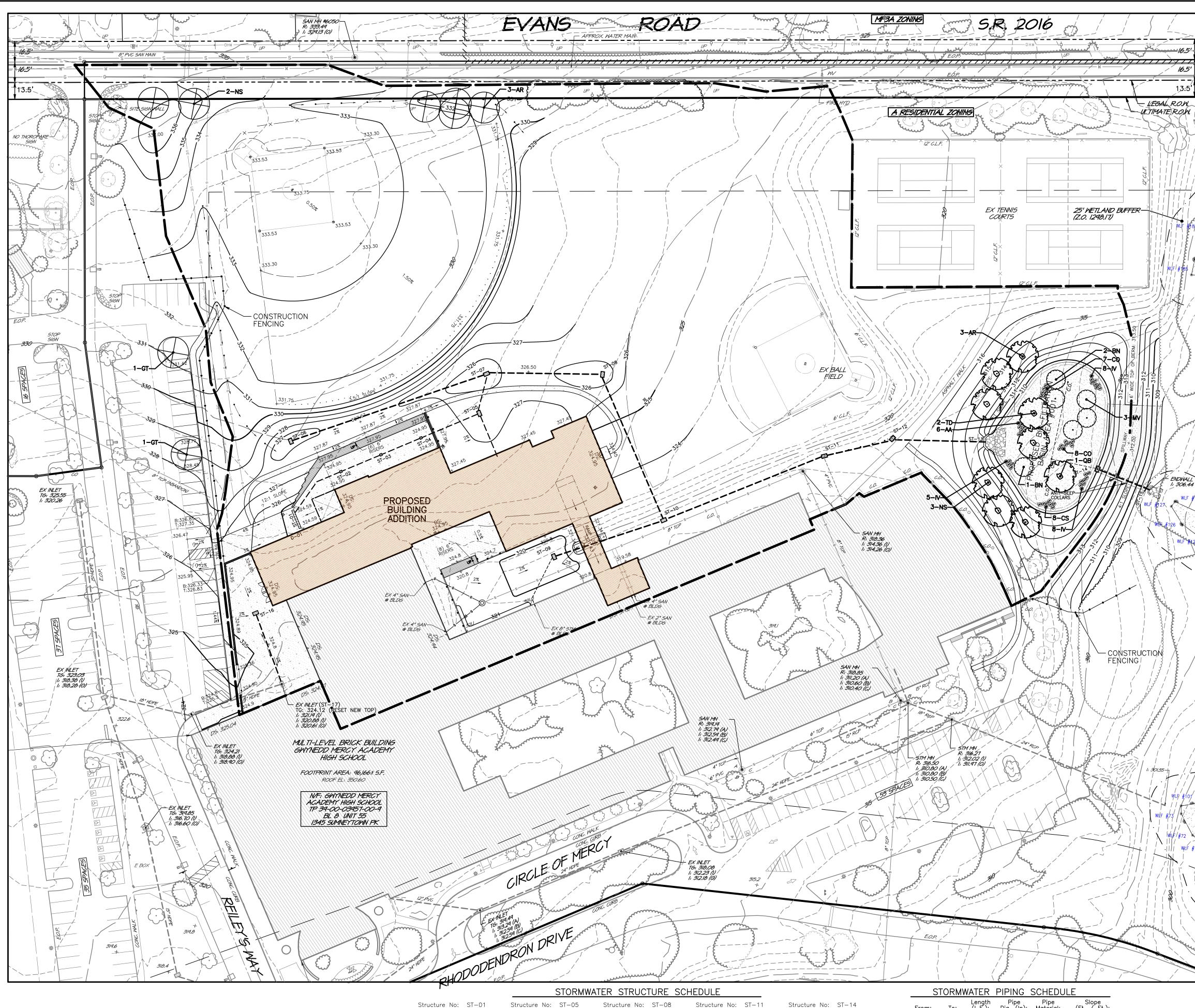
ADJOURNMENT

There being no further business, the meeting was adjourned at 8:30 P.M. Respectfully submitted, Patty Furber, Secretary



ntial District	
PROPOSED Site:	
UCATIONAL USE	
.0839 Acres	
200 Ft.	
6.1 Ft. / 256.2 Ft.	
7.8 Ft.	
.9 Ft.	[3]
6.1 Ft.	
2 %	
.62 %	
.6± Ft.	[4]
	[4]
9 Spaces (On-Site) 4 Spaces (Shared)	
3 Spaces TOTAL	

c. =	9.94 Acres
c. =	0.70 Acres
c. =	4.02 Acres
c. =	2.52 Acres
c. =	2.70 Acres (6.42%)
:	Total:



- - - -

G G Gas Main / Service

W Water Main / Service

Woodlands Dripline

____×____×____ Fence Line

PLAN	LEGEND

──⊙ Tract Boundary Line -222 _____ Right_of_Way Centerline **///////** Zoning District Boundary ------ Soil Series Limits ---- Wetlands Limit (See note 4) • ---- Vone 'A' Flood Limit (See note 5) ---- Storm Sewer Piping ____s____s____s____Sanitary Main / Lateral

— Proposed Final Contour - - - Proposed Stormwater Piping Drainage Area Boundary to BMPs Structure No: ST-01 Type: Trench Drain Loc: Court Yard Entrance Gr.: 324.59 Inv.: 322.84 (8"0)

Structure No: ST–02 Type: Area Drain Loc: Court Yard Gr.: 324.79 Inv.:322.58 (8"C) Structure No: ST-03

Type: Area Drain Loc: Court Yard Gr.: 324.79 Inv.: 322.23 (8" C) Structure No: ST-04 Type: Area Drain Loc: Court Yard Gr.: 324.79 Inv.: 321.88 (8" C)

Type: Yard Drain 2' x 2' Box w/ 'M' Loc: Lawn Area Gr.: 326.50 Inv.: 321.37 (8" I) Inv.: 321.04 (12" 0) Structure No: ST-06 Type: Std Inlet Box w/'M' Top Loc: Lawn Area Gr.: 326.85 Inv.: 323.85 (18"0) Structure No: ST-07 Type: Std Inlet Box w/'M' Top w/ M TOP Loc: Lawn Area Gr.: 325.50 Inv.: 320.72 (12" I) Inv.: 320.22 (18" I) Inv.: 320.05 (18" O)

5 top	Structure No: ST-08 Type: Std Inlet Box w/'M' Top Loc: Lawn Area Gr.: 325.50 Inv.: 319.11 (18" I) Inv.: 318.94 (18" 0)
6	Structure No: ST-09 Type: Std Inlet Box w/'M' Top Loc: Court Yard Lawn Gr.: 319.15 Inv.: 314.50 (18"0)
7	Structure No: ST-10 Type: Std Inlet Box w/'M' Top Loc: Rear Swale Gr: 318.60 Inv.: 314.14 (18" I) Inv.: 314.04 (18" I) Inv.: 313.54 (24" O)

Structure No: ST-11 Type: Std Inlet w/'M' Top Loc: Rear Swale Gr.: 317.40 Inv.: 312.57 (24" I) Inv.: 312.40 (24" 0) Structure No: ST-12 Type: Std Inlet w/'M_Top ucc: Rear Swale Gr.: 315.70 Inv.: 311.60 (24" I) Inv.: 311.10 (30" 0) Structure No: ST-13 Type: DW-Endwall Loc: Basin Area T.W.: 313.37 Inv.: 309.87 (30" 0)

Structure No: ST-14 Type: Mod. Inlet Box w/ Rack Loc: Basin Area T.B.: 311.65 Inv.: 310.50 (4" C.O.) Inv.: 309.00 (6" U.D.) Inv.: 307.25 (18" 0) Structure No: ST-15 Type: Ex. DW-Endwall Loc: Wetlands Area T.W.: 308.94 +/-Inv.: 306.44 (18" 0) Structure No: ST—16 Type: Std Inlet Box 2'x 2'Box Loc: Loading Area Gr.: 324.70 Inv.: 321.75 (12"I)

1	1	\	1 3		3 /
S	TORMW	/ATER	PIPING	SCHEDU	LE
From:	To:	Length (L.F.):	Pipe Dia. (In):	Pipe Material:	Slope (Ft. / Ft.):
ST-01	ST-02	51 35	8 8	HDPE	0.0050
ST-02 ST-03	ST-03 ST-04	35	о 8	HDPE HDPE	0.0100 0.0100
ST-04 ST-05	ST-05 ST-07	51 32	8 12	HDPE HDPE	0.0100 0.0100
ST-06 ST-07	ST-07 ST-08	165 94	18 18	HDPE HDPE	0.0220 0.0100
ST-08	ST-10	128	18	HDPE	0.0375
ST-09	ST-10	92	18	HDPE	0.0050
ST-10 ST-11	ST-11 ST-12	140 57	24 24	HDPE HDPE	0.0069 0.0140
ST-12	ST-13	75	30	RCP	0.0164
ST-14	ST-15	45	18	0-RING RC	D 0.0180
ST-16	ST-17	56	18	RCP	0.0170

- 8. The proposed finished grading shown on this plan has been based on the proposed building(s) finished floor elevations and has been used to design the storm water management facilities. The contractor shall comply with the grading scheme indicated unless otherwise approved by the Township and the Project design engineers. 9. A minimum of six (6) inches of clean topsoil shall be provided on all lawn and planting areas.
- 10. Site grading shall be performed in accordance with these plans. The contractor shall be responsible for removing and replacing all soft, yielding or unsuitable materials and replacing with suitable materials. All excavated or filled areas shall be compacted to 95% of modified proctor maximum density per A.S.T.M. Test D-1557. moisture content at time of placement shall be no more than 2% above nor 3% below optimum. contractor shall submit a compaction report prepared by a qualified soils engineer, registered within the state where the work is performed, verifying that all filled areas and subgrade areas within the building pad area and areas to be paved have been compacted in accompacted in accompact. accordance with these plans.
- 11. Subbase material for sidewalks, curb, or asphalt shall be free of organics and other unsuitable materials. Should subbase be deemed unsuitable, subbase is to be removed and filled with approved fill material compacted to 95% optimum density (as determined by modified proctor method).
- 12. The minimum slope in grassed areas shall not be less than 2% and the minimum in paved areas shall not be less than 1.
- 13. Erosion control matting shall be provided on all earth slopes at 3:1 or greater.
- 14. Construction Fencing (as shown on the plans) shall be installed to prevent any pedestrian traffic from entering the proposed area of work.

ITEM	REQUIREMENT	PROVIDED
SALDO Sect 1230-42(a)(1) Street Trees	Two shade trees per 40' of street length (assuming 2—sided street)	
Street frees	Sumneytown Pike: 503' 503/40 = 13 trees	13 existing trees
	Evans Road: 1225' 1225/40 = 31 trees	31 existing trees 5 Shade trees
SALDO Sect 1230—42(a)(2) Detention Basin Landscaping	One shade tree per 30' of basin perimeter May substitute up to 50% of shade trees with flowering trees at a rate of 2:1 *	
	Detention Basin: 507' 507/30 = 17 Shade trees	9 Shade Trees* 6 Flowering Trees 50 Shrubs
SALDO Sect 1230-42(i) Replacement Trees	Each tree 6" caliper or greater removed shall be replaced with a shade tree(s) from thelist of recommended plants which have a total caliper equal to or greater than the tree removed.	
	3 trees totaling 30 inches are proposed to be removed. These trees are dead / diseased / dying, therefore replacement trees are not required.	2 Shade Trees ^
SALDO Sect 1230-41(g) Parking Lot Landscape	Parking areas with greater than 10 vehicles, shall have a landscape strip of at least 10 feet in width. The modified parking row proposes 18 spaces prior to the proposed island.	waiver requested
	A minimum of 10% of any parking area in excess of 2,000 sf shall be devoted to landscaping The Applicant is modifying existing parking and not adding more than 2,000 sf of parking.	waiver requested
TOTAL PLANTINGS PROVIDED:		16 Shade Trees 6 Flowering Trees 50 Shrubs

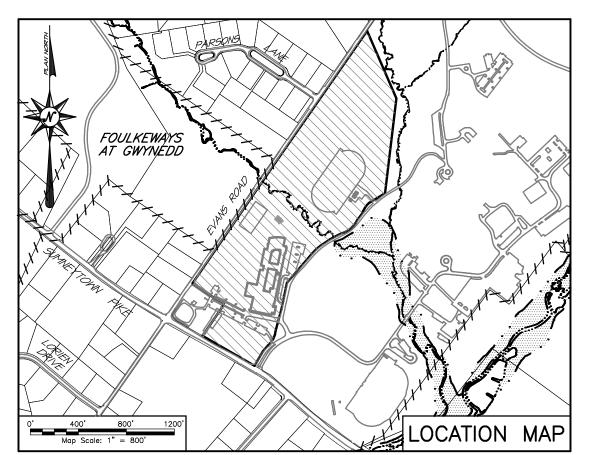
Evergreen and flowering trees proposed at a rate of 2:1 and shrubs proposed at a rate of 10:1 to promote greater diversity.

 $\widehat{}$ Shade trees proposed to provide parking lot shade where dead existing trees are to be removed.

PLANTING SCHEDULE

Plan Symbol	Quantity	Botanical Name	Common Name	Minimum Planting Caliper	Planting Spread	Minimum Planting Height	Remarks
AR	6	Acer rubrum 'October Glory'	'October Glory' Red Maple	2.5"	5-6'	14–16'	B&B
GT	2	Gleditsia triacanthos var. inermis	Thornless Honeylocust	2.5"	5–6'	14–16'	B&B
NS	5	Nyssa sylvatica	Blackgum	2.5"	5-6'	14–16'	B&B
QB	1	Quercus bicolor	Swamp White Oak	2.5"	5–6'	14–16'	B&B
TD	2	Taxodium distichum	Bald Cypress	2.5"	5-6'	14-16'	B&B
	11	TOTAL SHADE TREES	· · · · · ·				
BN	3	Betula nigra	River Birch	_	-	8'	B&B
MV	3	Magnolia virginiana	Sweetbay Magnolia	-	-	8'	B&B
	6	TOTAL ORNAMENTAL TREES			-		
AA	6	Aronia arbutifolia	Red Chokeberry	-	-	36"	CONT
со	15	Cephalanthus occidentalis	Buttonbush	_	-	36"	CONT
cs	8	Cornus sericea	Red Twig Dogwood	_	-	36"	CONT
IV	21	llex verticillata	Winterberry	-	_	36"	CONT
	50	TOTAL SHRUBS TREES	·				

50 TOTAL SHRUBS TREES



								1 03/13/2023 Rev per initial NPDES submission, Gilmore & Assoc review letter (01/12/2023), &	McMahon reivew letter (01/12/2023).	No.: DATE: DESCRIPTION:
R	E	V		S		0	N		S	
			RECORDER					With the second s		
	el II ACA 39 E D.E Leg UI	GWY DEM 9-00 Bloc Bloc Bloc Are al R	mat NE 1Y 0-(k { s22 a: W: W:	DD HIC 039 5 44	M GH 957 Ur P 4.30	ER SC	CY CY 55 13			N:
G — Appli	el li ACA 39 D.E D.E VI NET Can	kvateh fur hforr DEM DEM 3.: 6 Are al R1 t. R1 Are	mat NE 17 0-(k { 8: 22 a: W: a: NE		M H 957 Ur P 1.29 2.00	ER SC 7-0 1 5822 5822 5339				
G Appli AC	ACA 39 E D.E UI NET Can Can Can Can Can Can Can Can Can Can	Are al R\ Are al R\ Are t: WYN EM	The format of the format oo th	DD HIC 039 5 42 42 DD HIC		ER SO 20522 339 ME Sowr				
G Appli AC G 20	ACA 39 D.E Can Can G AD 134 wyn Scal	Are Are Are Are Are Are Are Are	mat NE AY 0-(k 22 a: W: a: NE Y Vo Fe	DDDHIC 03935 44 42 DDDHIC 0DDHIC 0DDHIC 0DDHIC		ERC 50 7-00 5822 5339 AE Sowr PA				
G Appli AC G V V			mat NE AY 0-(k 22 a: W: a: NE Y Vc 0, Fe							Web: www.Woodrowinc.com
G Appli AC G U U U U U U U U U U U U U U U U U U	ACA 39 Legul NET Carl GA 34 AV CARLEN COLOR AND CARLEN				$\mathbf{M}_{H} = \mathbf{M}_{H} $				1108 North Bethlehem Pike / Suite 5 - Lower Gwynedd - PA 19002 2 20 20 20 20 20 20 20 20 20 20 20 2	Web: www.Woodrowinc.com



MEMORANDUM

Date:	March 30, 2023
To:	Jim Hersh
From:	Judith Stern Goldstein and Stacy Yoder
Reference:	Lower Gwynedd Township Cluster Development Analysis

The intent of cluster subdivision development (also known as "open space development", "conservation design", etc.) is the preservation of open space, usually in perpetuity for the benefit of residents, the general public or as protected natural areas. Typically, cluster development directs development away from natural, scenic, historic, and agricultural areas by limiting construction to small areas.

The benefits traditionally associated with cluster development include:

- Open space preservation.
- Protection of environmental resources by excluding resources from lot area of individual lots and reducing disturbance to natural resource areas such as woodlands and steep slopes, minimizing stormwater runoff off into wetlands and streams, and limiting impervious surfaces.
- Opportunities for passive and active recreational areas.
- Neighborhood development and a greater sense of community due to the closer proximity of homes and the requisite pedestrian facilities.
- Reduced energy consumption associated with less land disturbance and infrastructure.
- Lower infrastructure construction and maintenance costs due to shorter roads, sidewalks, and water and sewer lines.

Cluster developments differ from traditional developments in several ways. Cluster developments usually site homes on smaller lots and there is less emphasis on minimum lot size. However, the total number of homes, or density, on a given acreage does not necessarily increase over that allowed in the traditional subdivision designs. The same number of homes is clustered on a smaller portion of the total available land. The remaining land, which would have been allocated to individual home sites, is now converted into protected open space and shared by the residents of the subdivision and possibly the entire community. Road frontages, lot size, setbacks, and other traditional regulations must be redefined to permit the preservation of environmentally sensitive areas, rural architecture, historical sites, and other unique characteristics of the parcel of land being developed.

The Lower Gwynedd Township Zoning Ordinance includes provisions for cluster development. The ordinance has provisions for cluster development use and cluster development zoning district.

	Cluster Development Use	Cluster Development Zoning District
Use	Permitted by conditional use in the A, Residential District, A-1 Residential District, AA-1 Residential District	Single-family detached dwelling permitted by right

Minimum tract size	5 to 10 acres depending on the underlying district	45 to 50 acres
Density	The number of dwelling units shall not exceed 0.50 to 1.00 per developable acre over the developable area of the entire tract, including that portion of the tract to be permanently reserved as common open space.	The overall density of development within this district shall not exceed one single- family detached dwelling unit per 30,000 to 40,000 square feet of developable acreage area, provided that the total number of lots that may be approved within such district shall be computed by subtracting from the developable acreage area in the cluster development tract, 20% thereof for street right-of-way purposes.
Lot area	Not less than 23,000 square feet (A-1 District) not less than 50,000 square feet (AA-1 District)	14,000 to 20,000 square feet
Open space	Not less than 10% of the total developable area of the tract and all nondevelopable area shall be preserved as common open space	No minimum required
Building coverage	Maximum 25%	Maximum 20%
Impervious coverage	Maximum 35%	Maximum 55%

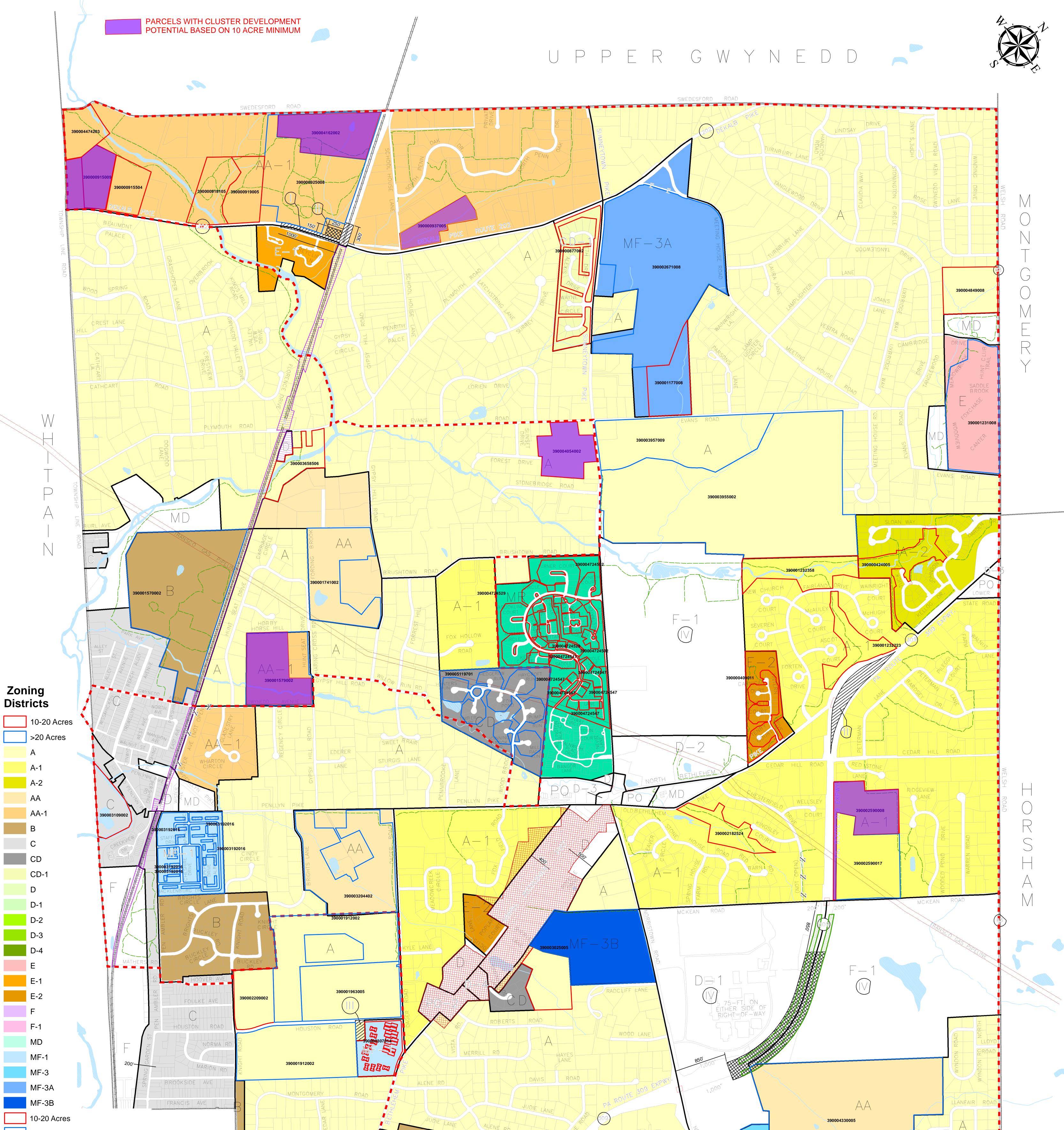
We offer the following comments for consideration:

- 1. <u>Cluster Development Districts (CD and CD-1)</u>
 - a. There appears to be three areas zoned as cluster development districts. These areas are already built out and do not include any land available for new development.
 - b. It should be noted that the cluster development districts do not have any provisions for a minimum open space requirement. Typically, the intent of cluster design is to preserve/protect areas of open space and natural resources.
 - c. The maximum impervious coverage permitted in the cluster development districts is 55 percent. This seems particularly high for a cluster development district.
 - d. The method for calculating density is unclear.
- 2. <u>Cluster Development Use</u>
 - a. Comparison of cluster use versus traditional single-family use.

	Minimum Lot Area		Minimum Yards	
Zoning District	Traditional	Cluster	Traditional	Cluster
A Residential	80,000 sf (no public utilities)23,000 sf (density 1 d.u. per 	Front 75 ft	Front 50 ft	
		per	Side 50 ft	Side 35 ft
	water or sewer)	acre)	Rear 75 ft	Rear 60 ft
	40,000 sf			

	(both public water and sewer)			
AA-1 Residential	70,000 sf (density 0.45 d.u. per developable	50,000 sf (density 0.50 d.u. per developable	Front 80 ft Side 55 ft	Front 75 ft Side 45 ft
	acre)	acre)	Rear 75 ft	Rear 75 ft
A-1 Residential	80,000 sf (no public utilities)	23,000 sf (density 1 d.u.	Front 65 ft	Front 50 ft
Recidential	60,000 sf (either public	per developable	Side 45 ft	Side 35 ft
	water or sewer) 35,000 sf (both public water and sewer) (density 0.90 d.u. per developable acre)	acre)	Rear 65 ft	Rear 60 ft

- b. Based on the minimum lot area/density requirements the number of dwelling units permitted as part of the cluster development use does not yield more dwelling units than the traditional single-family detached use (excluding density bonuses for additional open space or historic resource preservation).
- c. The required minimum open space provision (10%) is less than typically required, especially if the intent of cluster development is the preservation of environmentally sensitive areas or open space. We would recommend increasing the minimum open space requirement to at least 25%, with a recommendation of 40%. It should be noted that many cluster ordinances require.50% open space.
- d. The current ordinance contains both zoning districts (CD and CD-1) and separate use regulations for cluster development in other districts (A, A-1 and AA-1). It may be more appropriate to create a well-defined and developed cluster use option that would be permitted either by-right or by conditional use in specific zoning districts.
- e. The intent/purpose of the cluster development use should be clearly defined i.e. conservation of open space, preservation of natural resources, design flexibility, etc.
- f. The use should specify limitations such as the number of lots permitted as part of a cluster development cannot exceed the number of lots which would be permissible under traditional development procedures (require by right yield plan).
- g. The cluster regulations should include performance standards for the design and configuration of the open space areas.
- h. The cluster regulations should include requirements regarding maintenance and ownership of open space areas.
- i. In general, cluster development options will not be utilized unless there is some clear benefit to developers to do so. Benefits to be considered include the following:
 - i. Increased density (which does not appear to be desired by the Township).
 - ii. Reduced lot sizes and setbacks, which would then reduce the cost of infrastructure improvements.
 - iii. Requirements to cluster all of the development in one area of the site (rather than the maximum number of units per cluster, per the current ordinance) which would then reduce infrastructure costs.
 - iv. Less impervious surface overall on the site would result in less need for stormwater management facilities.
 - v. Potential option to expedite and/or streamline the review process.





Lower Pike Overlay District (LPO)

Mass Transit (MT) Overlay District

Off Premises Sign Overlay District

BOROUGH

B

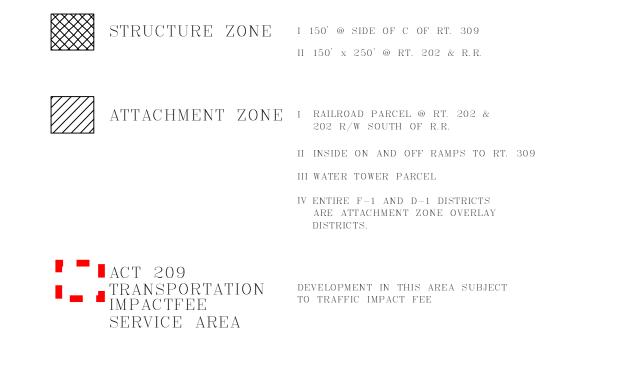
MOUNT

SINGLE FAMILY RESIDENTIAL DISTRICTS: A, A, A-2, B, C, CD, CD-1 MULTI-FAMILY RESIDENTIAL DISTRICTSE, E-1, E-2, MF-1, MF-3, MF-3A NONRESIDENTIAL DISTRICTS: D, D-1, D-2, D-3, D-4, F, F-1, MD, PO, PO-2 PARCEL INFORMATION IS ILLUSTRATIVE ONLY, SEE TAX PLANS FOR PARCEL INFORMATION.

 \bigvee

A

COMMUNICATION FACILITIES OVERLAY DISTRICTS



<u>ULTIMATE RIGHT OF WAY WIDTHS(IN FEET)</u>

 \mathbb{B}

ROAD

PLEASANT

R

100	80	60	50
ROUTE 309 NORRISTOWN ROAD BETHLEHEM PIKE SUMNEYTOWN PIKE DEKALB PIKE	EVANS ROAD PEN AMBLER ROAD PENLLYN PIKE PLYMOUTH ROAD WELSH ROAD	BRUSHTOWN ROAD DAGER ROAD GRASSHOPPER ROAD GYPSY HILL ROAD HOUSTON ROAD KNIGHT ROAD MCKEAN ROAD MEETING HOUSE ROAD SWEDESFORD ROAD TENNIS AVENUE TOWNSHIP LINE ROAD	ALL OTHER STREETS

А

PPER DUBL

390002955003

MF-3

ZONING MAP

Lower Gwynedd Township, Montgomery County, PA





MEMORANDUM

TO:	Mimi Gleason, Interim Manager Lower Gwynedd Township	
FROM:	Chad Dixson, AICP, PP	
DATE:	April 20, 2023	
SUBJECT:	Transportation Impact Fee Adjustment	

Based upon the current state law, which governs the enactment and administration of transportation impact fees, the Township may request its Transportation Impact Fee Advisory Committee (TIFAC) to review the impact fee charges within the Township. The proposed transportation improvement costs may be recalculated based upon the construction cost index as published in the *American City/County Magazine* or the *Engineering News Record* magazine. In addition, the impact fee may be adjusted to reflect improvements that have been completed from the *2004 Future Development Transportation Capital Improvements Plan (CIP)*.

The current impact fee for Lower Gwynedd Township is \$2,285 per "new" weekday afternoon peak hour trip. Below is a chart indicating the prior and most recent Construction Cost Index (CCI) values as published by the *Engineering News Record* magazine.

	December 2004	April 2023
Construction Cost Index (CCI)	8728.02	15506.19

A comparison of the CCI's identified above indicates that an increase in the index of 77.66% has occurred since December 2004. Applying this percent change to the existing impact fee established in 2004 and removing the completed project at the intersection of Welsh Road (S.R. 0063) and McKean Road results in an increase of **\$1,580**, updating the Township's transportation impact fee to **\$3,865 per "new" afternoon peak hour trip**.

McMahon and Township staff held two meetings with the Township's TIFAC on February 15 and April 19, 2023. At the April 19 meeting, the TIFAC unanimously recommended that the Township consider approving the updated transportation impact fee, based upon the construction cost indices of today.

In addition, The *Future Development Transportation CIP* has been revised (attached to this memorandum) to reflect the increase in the CCI, and the estimated construction completion date has been revised to 2028. As requested for informational purposes, we have also provided a list of some municipalities in Montgomery County that have adopted transportation impact fees including the amount of the per trip impact fee and date of adoption.

If you have any questions, please do not hesitate to contact us.

BMJ/CED

Int.			Total Project	Allocated Funding		Construction	
No.	Intersection or Corridor	Improvements Required	Cost	PennDOT Costs	Others Costs	Developer Costs	Completion
4	Welsh Road and Bethlehem Pike (S.R. 0309)	Welsh Road WB RT Lane, Traffic Signal Modifications	\$499,225	\$249,613	\$0	\$249,612	2028
6	Welsh Road and McKean Road	McKean NB and SB Road LT Lanes, Traffic Signal Modifications	\$0	\$0	\$0	\$0	COMPLETED
7	Welsh Road and Tennis Avenue	Welsh Road EB RT Lane, Tennis Avenue NB RT Lane, Traffic Signal Modifications	\$655,565	\$245,837	\$0	\$409,728	2028
10	Moore Drive and Bethlehem Pike	Traffic Signal Modifications	\$12,436	\$3,109	\$0	\$9,327	2028
11	Sumneytown Pike and Dekalb Pike	Widen Sumneytown Pike to a 4-lane cross section for Dekalb Pike to Sumneytown Pike	\$14,960,749	\$0	\$7,480,375	\$7,480,374	2028
12	Sumneytown Pike and Evans Road	Sumneytown Pike EB and WB additional Thru Lanes, Traffic Signal Modifications (Included in Intersection 11)	\$0	\$0	\$0	\$0	2028
13	Sumneytown Pike and Wellington Way	Sumneytown Pike Additional WB Thru Lane (Included in Intersection 11)	\$0	\$0	\$0	\$0	2028
14	Sumneytown Pike/Norristown Road and Bethlehem Pike	Bethlehem Pike additional NB Left Turn Lane, two- way connector roadway between Bethlehem Pike and Norrisotwn Road, Traffic Signal Modifications	\$6,083,078	\$1,824,924	\$1,216,616	\$3,041,538	2028
15	Norristown Road and McKean Road	Norristown Road EB LT Lane, Traffic Signal Modifications	\$454,810	\$151,604	\$0	\$303,206	2028
18	Dager Road and Penllyn Pike	Dager Road WB LT Lane, Traffic Signal Modifications	\$469,022	\$0	\$156,341	\$312,681	2028
19	Gypsy Hill Road and Penllyn Pike	Penllyn Pike NB LT Lane, Traffic Signal	\$421,054	\$70,176	\$140,351	\$210,527	2028
20	Dager Road and Bethlehem Pike	Traffic Signal Modifications	\$24,872	\$8,291	\$0	\$16,581	2028
	1	Totals	\$23,580,811	\$2,553,554	\$8,993,683	\$12,033,574	

Table 18. Future Development Transportation Capital Improvement Program - Revised April 2023

MONTGOMERY COUNTY MUNICIPALITIES WITH TRANSPORTATION IMPACT FEES

MUNICIPALITY	DATE	PER TRIP IMACT FEE
New Hanover – TSA 2	2018	\$4,152
Worcester – TSA 2	2015	\$3,977
Upper Merion	2014	\$3,623
Worcester – TSA 1	2015	\$3,125
Whitpain	2006	\$3,089
Lower Salford	2018	\$2,948
Whitemarsh – TSA North	2006	\$2,825
Upper Providence – TSA 2	2019	\$2,766
Douglass	2020	\$2,760
Whitemarsh – TSA South	2006	\$2,529
New Hanover – TSA 1	2018	\$2,406
Horsham – TSA East	2013	\$2,366
Limerick – TSA 2	2021	\$2,291
Lower Gwynedd	2004	\$2,285
Hatfield	2012	\$2,281
Upper Moreland	2022	\$2,238
Horsham – TSA West	2013	\$2,235
Towamencin	1996	\$2,197
Upper Providence – TSA 1	2019	\$1,955
Lower Providence – TSA 1	2009	\$1,822
Limerick – TSA 1	2021	\$1,792
Plymouth – TSA 2	2012	\$1,668
Plymouth – TSA 1	2012	\$1,638
Lower Providence – TSA 2	2009	\$413

TSA = Transportation Service Area



MEMORANDUM

ATTN:	BOARD OF SUPERVISORS
DATE:	Friday, April 21, 2023
FROM:	Jamie P. Worman, Assistant Township Manager/Director Building & Zoning
SUBJ:	Proposed Zoning Ordinance Amendment-Removing Permit Requirements for Campaign Signs

The proposed ordinance is to remove the permit requirement for campaign signs and delete the definition by amending Chapter 1292 as described in the attached ordinance. As required by the provisions of the Municipalities Planning Code (MPC) the proposed zoning ordinance amendment was sent to the Montgomery County Planning Commission (MCPC) and the Lower Gwynedd Township Planning Commission (LGPC) for their review on March 23, 2023. The MCPC issued a review letter dated April 13, 2023 (attached). The LGPC discussed the ordinance at their meeting held April 19, 2023 and recommended the ordinance for approval by the BOS, the minutes from this meeting are also attached. The ordinance is ready for consideration by the BOS.

A red-lined version of the section of the zoning ordinance that would be changed by this Ordinance is included in the packet.

LOWER GWYNEDD TOWNSHIP MONTGOMERY COUNTY, PENNSYLVANIA BOARD OF SUPERVISORS

ORDINANCE NO.

AN ORDINANCE OF LOWER GWYNEDD TOWNSHIP, MONTGOMERY COUNTY, COMMONWEALTH OF PENNSYLVANIA, AMENDING CERTAIN PROVISIONS OF THE CODE OF LOWER GWYNEDD TOWNSHIP; SPECIFICALLY APPROVING CERTAIN AMENDMENTS TO THE LOWER GWYNEDD TOWNSHIP ZONING ORDINANCE; AMENDING CHAPTER 1292, TO DELETE THE DEFINITION OF "CAMPAIGN SIGN" IN SECTION 1250.04(a)(60)E, AND TO DELETE SECTION 1292.06(c), ENTITLED "CAMPAIGN SIGNS"; REPEALING ANY OTHER INCONSISTENT ORDINANCES OR PARTS OF ORDINANCES; PROVIDING A SEVERABILITY CLAUSE; AND PROVIDING FOR AN EFFECTIVE DATE.

WHEREAS, Lower Gwynedd Township previously adopted certain zoning regulations as set forth in the Lower Gwynedd Township Zoning Ordinance (the "**Zoning Ordinance**"), codified as Title Six of the Code of Lower Gwynedd Township; and

WHEREAS, the Township has determined that certain amendments are necessary to revise and update certain provisions of the Zoning Ordinance; and

WHEREAS, the Board of Supervisors (the "Board") is invested with the authority from time to time to approve certain amendments and updates to the Zoning Ordinance under the Municipalities Planning Code ("MPC"), 53 P.S. 10609; and

WHEREAS, the Board desires to enact certain amendments to the Zoning Ordinance; and

NOW THEREFORE, it is hereby **ORDAINED** and **ENACTED** by the Board of Supervisors of Lower Gwynedd Township as follows:

SECTION ONE. Title Six (Zoning) of the Lower Gwynedd Township Code, is hereby amended as follows:

(a) Chapter 1250, entitled "Definitions," specifically **§1250.04(a)(60)E**, entitled "Campaign Sign," is hereby deleted in its entirety; and

(b) Chapter 1292 of the Lower Gwynedd Township Code, entitled "Signs," specifically §1292.06(c), entitled "Campaign Signs," is hereby deleted in its entirety.

SECTION TWO. Nothing in this Ordinance or in the Lower Gwynedd Township Code, as hereby amended, shall be construed to affect any suit or proceedings in any Court, any rights acquired or liability incurred, any permit issued, or any cause of causes of action existing under the Lower Gwynedd Township Code prior to the adoption of this Ordinance.

SECTION THREE. The provisions of this ordinance are severable, and if any section, sentence, clause, part, or provision thereof shall be held illegal, invalid, or unconstitutional by any Court of competent jurisdiction, such decision of this court shall not affect or impair the remaining sections, sentences, clauses, parts or provisions of this ordinance. It is hereby declared to be the intent of the Board of Supervisors that this ordinance would have been adopted if such illegal, invalid, or unconstitutional section, sentence, clause, part, or provision had not been included herein.

SECTION FOUR. This Ordinance shall take effect and be in force from and after its approval as required by law.

ORDAINED AND ENACTED by the Board of Supervisors of Lower Gwynedd Township, Montgomery County, Pennsylvania, this ______ day of ______, 2023.

ATTEST:

LOWER GWYNEDD TOWNSHIP BOARD OF SUPERVISORS

MIMI GLEASON, INTERIM SECRETARY

By:_____ DANIELLE A. DUCKETT, CHAIRPERSON

§ 1250.04 Definitions.

- (a) As used in this Zoning Code the following words and terms shall have the following definitions. Any word or term not defined herein shall have the meaning found in the Subdivision Regulations or in the Pennsylvania Municipalities Planning Code (Act 247 of 1968, as amended) or shall have the meaning of common or standard usage.
 - (60) Sign. "Sign" means a structure, other outdoor surface or any device used for visual communication, which is used to bring the subject thereof to the attention of the public or to display, identify and publicize the name and product or service of an individual, business organization or institution. "Sign" includes any object, device, display or structure or part thereof situated outdoors or indoors, which is used to advertise, identify, display, direct or attract attention to an object, person, institution, organization, business, product, service, event or location by any means, including words, letters, figures, designs, symbols, fixtures, colors, illumination or projected images. Specifically:
 - E. Campaign sign" means a temporary sign advertising the name of a candidate for election, including party affiliation, if any.
 - F. " Temporary sign" means a sign intended to be erected for a relative short period of time, which time shall be terminated by the occurrence of the work or event or the sale of the premises or product to which such sign refers. A temporary sign shall comply with the provisions of this Zoning Code for permanent signs regarding location, construction and public safety.

§ 1292.05. General regulations.

The following regulations shall apply to signs in all districts:

- (a) No sign shall be erected or maintained at the intersection of streets or at a driveway entrance or exit so as to obstruct free and clear vision. If located near or within a direct line of vision of any traffic control sign or signal, such sign shall have no red, green or amber illumination.
- (b) No sign, other than an official street sign, shall be erected or maintained within the ultimate right of way of any street.
- (c) Signs may be painted on or affixed flat against the walls of buildings, or may project therefrom not more than 30-six inches. The latter shall be deemed to be projecting signs. The lowest part of any projecting sign shall be not less than 10 feet above the ground.
- (d) Directional signs of a public or semipublic nature, not exceeding eight square feet in area, may be erected in any district, provided that no advertising matter shall be contained thereon. Such signs may be used for the following purposes:
 - (1) The name or location of a municipality, village, community center, school, place of worship or service club, and the name and place of a meeting; and

- (2) For an event of general public interest or a temporary sign for a fair, exhibition, general election or similar event. Such signs may be erected for not more than 30 days, upon approval of the Township Code Official.
- (e) Temporary directional signs, not exceeding two square feet, referring to sample homes, openings and the like, shall be permitted in any district, provided that such signs refer to such events in the Township only, and provided, further, that the spacing of such signs along a straight line shall be not closer together than 1,000 feet, except that one sign may be placed at each change in direction or at street intersections.
- (f) Whenever a sign becomes dilapidated or structurally unsafe, or endangers the safety of the public, a building or premises, the Township shall give written notice to the owner of the premises upon which such sign is located, and such sign shall be made safe, repaired or removed, as applicable, within 10 days from receipt of such written notice.
- (g) Any nonconforming sign may continue to be maintained if such sign existed on the effective date of this section, but after such date no such sign shall be increased in number or in total area.
- (h) No flashing or intermittent lighting of any kind on any sign shall be permitted in any district. The source of the light on or from any sign shall not be directly visible. All illumination on any sign shall be extinguished between 10:00 p.m. and 7:00 a.m. of the following day, prevailing time.
- (i) Except as otherwise provided in this section, any permitted sign, building or structure in any district may be illuminated, subject to the following regulations:
 - (1) There shall be no lighting or floodlighting of a flashing, intermittent or moving type, and no lighting or floodlighting shall change color or intensity.
 - (2) Illumination shall be shielded so that the source of light shall not be visible from any point off the premises on which the sign, building or structure is located.
 - (j) Signs such as "no parking," "entrance," "exit," "keep off," "beware of dog," "parking" and similar devices for the convenience or protection of the public shall not be considered in computing total sign area on the premises. Such signs shall be less than 1 1/2 square feet in area.
 - (k) No sign shall exceed the height limitation set forth for buildings or other structures in the district in which such sign is located, and no attached sign shall project above the building to which it is attached.
 - (1) Any sign no longer in use shall be promptly removed.

§ 1292.06. Special regulations.

The following special regulations shall apply to all signs erected or maintained in the specific instances listed below:

- (a) Service Stations. In addition to the signs permitted in a "D" Business District, gasoline service stations may erect or maintain one additional business sign of 20 square feet per street frontage and such other signs as are legally required to identify the service, product and cost of the same to their customers. Temporary signs of any kind, attached or freestanding, are prohibited.
- (b) Temporary Signs. Temporary signs, including mobile and portable signs, advertising a public or community event of general public interest may be erected upon approval of the Building/Zoning Officer subject to the following:
 - (1) Such signs shall not exceed 12 square feet in area.
 - (2) Such signs are permitted on-site only and are limited to one for each street on which the site fronts.
 - (3) Such signs shall not be displayed for a period exceeding 14 days except upon good cause shown and written permission for longer display received from the Board of Supervisors.
- (c) Campaign Signs. Campaign signs may be erected only after registration with the Township, by a Township resident, and upon payment of a fee of \$25. Such signs shall be removed within 10 days after the election to which they pertain.

MONTGOMERY COUNTY BOARD OF COMMISSIONERS

KENNETH E. LAWRENCE, JR., CHAIR JAMILA H. WINDER, VICE CHAIR JOSEPH C. GALE, COMMISSIONER



MONTGOMERY COUNTY PLANNING COMMISSION

Montgomery County Courthouse • PO Box 311 Norristown, Pa 19404-0311 610-278-3722 • FAX: 610-278-3941 <u>WWW.MONTCOPA.ORG</u>

> SCOTT FRANCE, AICP EXECUTIVE DIRECTOR

April 13, 2023

Ms. Jamie Worman, Assistant Township Manager Lower Gwynedd Township 1130 North Bethlehem Pike Post Office Box 625 Spring House, Pennsylvania 19477

Re: MCPC # 23-0055-001 Plan Name: Removal of Campaign Signs Lower Gwynedd Township

Dear Ms. Worman:

We have reviewed the above-referenced zoning ordinance text amendment in accordance with Section 609 of Act 247, "The Pennsylvania Municipalities Planning Code," as you requested on March 23, 2023. We forward this letter as a report of our review.

BACKGROUND

Lower Gwynedd Township is proposing a zoning ordinance amendment that would delete the definition for Campaign Sign, from Chapter 1250 Definitions, Section 1250.04(a)(60)E. In addition, the proposal would delete the special regulations for Campaign Signs in Chapter 1292 Signs, Section 1292.06(c).

RECOMMENDATION

The Montgomery County Planning Commission (MCPC) generally supports the township's proposal to remove specific regulations for campaign signs; however, in the course of our review we have identified the following issues that the township may wish to consider prior to zoning amendment adoption. Our comments are as follows:

REVIEW COMMENTS

CAMPAIGN SIGNS

We commend the township for the proposed zoning amendment removing the category and regulations of campaign signs, which we believe will move the township towards more content-neutral sign regulations. Our

comments are informed by the MCPC <u>Model Sign Ordinance</u>, which provides the legal framework for sign regulations and model ordinance language. We recommend that the township reference the <u>Model Sign</u> <u>Ordinance</u> for further guidance on content-neutral sign regulations.

PERSONAL EXPRESSION SIGNS

Campaign signs are currently defined by the township as a type of temporary sign (§ 1250.04(a)(60)E). It is our interpretation that campaign signs should be considered a type of personal expression sign. Personal expression signs are defined in the MCPC <u>Model Sign Ordinance</u> as "an on-premises sign that expresses an opinion, interest, position, or other non-commercial message." We recommend the township consider adding a category for Personal Expressions signs, which would be exempt from permit requirements, as an avenue of free speech.

A. <u>Content Neutrality</u>. Regulations of personal expression signs should be content-neutral, meaning that the content of the sign message cannot be regulated by regulated due to free speech rights. The <u>Model Sign</u> <u>Ordinance</u> restricts the size of personal expression signs, but allows an unlimited number of personal expression signs on a property and places no restrictions on the length of time such signs can be displayed. If the township wishes to impose further limits on the number of personal expression signs permitted per property, we defer to the township solicitor on this issue.

TEMPORARY SIGNS

We feel that the proposed amendment to remove the campaign sign regulations is a good move toward content-neutral sign regulations. However, we recommend that the township also consider revising the temporary sign regulations, which are currently very restrictive. The Temporary Sign regulations in § 1292.06(b) restrict the number of signs permitted to "one for each street on which the site fronts" and the length of time limited to 14 days, except when permission is received from the Board of Supervisors. In addition, the definition of temporary sign in § 1250.04(a)(60)F conflicts with the special regulations for temporary signs in § 1292.06(b). The township may want to consider how the temporary sign definition and specific regulations can be regulated without being overly restrictive.

- A. <u>Non-permanent Signs</u>. In the absence of regulations for campaign signs, currently defined as a type of temporary sign, the township may want to amend the temporary sign definition and regulations to include a broader category of "non-permanent" signs. In order to strive for content-neutral regulations, the model sign ordinance defines non-permanent signs according to their non-permanent status, rather than to the message of the sign, and are regulated based on size, height, and type. The <u>Model Sign Ordinance</u> regulates two types of non-permanent signs: Limited Duration Signs and Temporary Signs.
 - 1. Limited Duration Signs are a type of non-permanent sign that can be displayed on private property for greater than 30 days, but are not intended to be displayed for an indefinite period. Limited duration signs require a sign permit, which is valid for up to one year, and can be renewed annually.
 - 2. Temporary Signs are a type of non-permanent sign that can be displayed on private property for no more than 30 consecutive days, up to twice per calendar year. Temporary signs do not require a permit.

Regulating two types of non-permanent signs is meant to ensure that the regulations remain contentneutral. The distinction between limited duration and temporary signs allows municipalities to regulate nonpermanent signs that may require longer display times without having to regulate non-permanent signs according to the message.

We defer to the township to determine the most appropriate way for regulating signs in their community; however, we hope that the model ordinance may provide guidance on how to address future sign regulation amendments.

CONCLUSION

We wish to reiterate that MCPC generally supports the township's proposal but we believe that our suggested revisions will better achieve the Lower Gwynedd's planning objectives for sign regulations. Please note that the review comments and recommendations contained in this report are advisory to the township and final disposition for the approval of any proposal will be made by the municipality.

Should the governing body adopt this proposed zoning ordinance amendment, Section 609 of the Municipalities Planning Code requires that we be sent an official copy within 30 days.

Sincerely,

Claire Warner, Senior Community Planner <u>claire.warner@montgomerycountypa.gov</u> – 610-278-3755

c: Kenneth Amey, AICP, Township Zoning Officer Craig Melograno, Chairman, Planning Commission Mimi Gleason, Interim Township Manager

LOWER GWYNEDD TOWNSHIP PLANNING COMMISSION Minutes of April 19, 2023

Present:Rich Valiga, Vice-Chair
Danielle Porreca
Maureen Nunn
Stephen Paccione
Rusty Beardsley

Patty Furber, B&Z Administrator Steve Ware, Interim Zoning Officer Chad Dixson, McMahon & Assoc.

Absent: Craig Melograno, Chairman, Joel Mayor

Call to Order:

The meeting of the Lower Gwynedd Township Planning Commission was called to order at 7:00 PM.

Approval of Minutes: February 15, 2023

A motion was made by Mr. Paccione and seconded by Ms. Porreca to approve the minutes of the Lower Gwynedd Township Planning Commission meeting of February 15, 2023. The motion carried unanimously.

Lower Gwynedd Township:

1. Proposed Zoning Ordinance Amendment - Campaign Signs:

Ms. Jamie Worman, Assistant Township Manager and Director of Building & Zoning was in attendance. Mr. Valiga thanked Ms. Worman for emailing a further detailed summary of the proposed ordinance to the PC. Mr. Valiga stated that the proposed zoning ordinance does not state where you can erect signs within the township. Ms. Worman stated that under the current ordinance, there is no provision that permits signs on Township property. The sign requirements pertain to signs on private property would be added to the code. Ms. Worman explained that such language is not proposed through the ordinance before the PC and should the BOS determine that signs are permitted on Township property, they would do so by board policy, not through an ordinance. Ms. Worman explained further to the PC that any property owner can permit or not permit signs on their property. Ms. Porreca wanted to know if there was a map that shows township properties. She stated that it would be helpful to the

political parties so they are aware of the placement of their signs. Ms. Worman stated there is no map that lists township-owned parcels, just a current zoning map. Mr. Valiga stated that a map that shows township properties may be helpful. Mr. Valiga wanted to know if anyone had any comments regarding the Montgomery County Planning Commission's review letter dated April 13, 2023. Mr. Valiga wanted to know if the township should take their recommendations into consideration for this ordinance. Mr. Paccione stated that those are just considerations and the township does not have to adopt them. Ms. Porreca wanted to know how long signs can stay up. Ms. Worman stated the ordinance lists a 14-day display period for temporary signs. Ms. Porreca stated that a lot of people put up campaign signs months earlier, does the township have any enforcement removing the signs, if someone calls or someone sees the signs then it is addressed. She added that typically it there are not many issues. Mr. Paccione stated that Public Works does a sweep to remove campaign signs after the election.

A motion was made by Mr. Valiga and seconded by Mr. Beardsley to recommend the Proposed Zoning Ordinance Amendment – Campaign Signs as written.

The motion passed with 5-0 vote.

2. Traffic Impact Fee Update:

Chad Dixson from McMahon & Associates gave a brief update to the PC members regarding updating the traffic impact fee. Mr. Dixson showed the PC an Excel spreadsheet that lists the current TIF's in other townships. He explained that some of the fees have not been updated for over 25 yrs. while some are more current. Lower Gwynedd Township is in the middle fee-wise at \$2,258.00 and hasn't been updated since 2004. Mr. Dixson stated that for the last couple of months, he has been working with an advisory committee to update the township's traffic impact fee. Mr. Dixson stated that he just had his final meeting with the advisory committee in order to move this forward to the BOS. Mr. Dixson stated that they used a construction cost index to come up with the revision and that construction costs have increased significantly since 2004. Mr. Dixson stated that the new traffic impact fee will be \$3,865.00 per trip. Mr. Dixson stated that this would be a stand-alone ordinance. Mr. Dixson stated that any revision to the SALDO has to be reviewed by the Montgomery County Planning Commission, Lower Gwynedd's Planning Commission, and the Board of Supervisors. Mr. Dixson stated that the advisory committee recommended the ordinance to move forward for BOS approval with the new fee of \$3,865.00. Mr. Dixson stated that the ordinance could be fully adopted by the BOS at their meeting in June. Mr. Valiga wanted to know if this could be done annually instead of every 10 years.

Mr. Dixson stated it could, it just becomes cumbersome. Mr. Dixson stated that some municipalities update more than others, usually a number of years between updates. Mr. Valiga brought up the comprehensive plan and wanted to know if this would be considered in this update? Mr. Dixson stated that there are two types of updates, one would be an increase in construction costs and the other would be after the comprehensive plan has been updated. Mr. Dixson stated that the intent of the township is to come back in 2-3 years after this update for a future land use plan. Mr. Dixson stated that he would likely be back in May if the board moves forward with the adoption of the ordinance.

ADJOURNMENT

There being no further business, the meeting was adjourned at 7:30 P.M. Respectfully submitted, Patty Furber, Secretary

PUBLIC NOTICE IS HEREBY GIVEN - NOTICE OF INTENT TO ADOPT ORDINANCE LOWER GWYNEDD TOWNSHIP

NOTICE IS HEREBY GIVEN that the Lower Gwynedd Township Board of Supervisors, Montgomery County, Pennsylvania, at its regular meeting to be held on **Tuesday, April 25, 2023 at 7:00 PM**, will consider the adoption of the following proposed Ordinance summarized below:

AN ORDINANCE OF LOWER GWYNEDD TOWNSHIP, MONTGOMERY COUNTY, COMMONWEALTH OF PENNSYLVANIA, AMENDING CERTAIN PROVISIONS OF THE CODE OF LOWER GWYNEDD TOWNSHIP; SPECIFICALLY APPROVING CERTAIN AMENDMENTS TO THE LOWER GWYNEDD TOWNSHIP ZONING ORDINANCE; AMENDING CHAPTER 1292, TO DELETE THE DEFINITION OF "CAMPAIGN SIGN" IN SECTION 1250.04(a)(60)E, AND TO DELETE SECTION 1292.06(c), ENTITLED "CAMPAIGN SIGNS"; REPEALING ANY OTHER INCONSISTENT ORDINANCES OR PARTS OF ORDINANCES; PROVIDING A SEVERABILITY CLAUSE; AND PROVIDING FOR AN EFFECTIVE DATE.

This meeting with be conducted in-person at the Lower Gwynedd Township Building, 1130 N. Bethlehem Pike, Spring House, Pennsylvania, 19477, as well as via the Zoom telecommunication device platform (call-in information is provided in this public notice). The Zoom information is below:

https://_____

Meeting ID:_____

Passcode:_____

Call In #:_____

Copies of the complete text of the proposed ordinance are available at the Lower Gwynedd Township Municipal Building (located at 1130 N. Bethlehem Pike, Spring House, PA 19477, Telephone: (215) 646-5302 and may be examined by appointment only from Monday through Friday between the hours of 8:00 AM and 4:30 PM (excepting holidays). All interested persons and parties are invited to attend the meeting and offer any public comment prior to the Board of Supervisors taking any official action on the adoption of the proposed ordinance.

Mimi Gleason, Interim Township Manager

Publish:

Proof of Publication Required

media MediaNews Group

PHILADELPHIA GROUP

AFFIDAVIT OF PUBLICATION

390 Eagleview Boulevard • Exton, PA 19341

LOWER GWYNEDD TOWNSHIP **1130 N BETHLEHEM PIKE** PO BOX 625 SPRING HOUSE, PA 19477 **Attention: Michelle Farzetta**

STATE OF PENNSYLVANIA,

The undersigned

Elijun al

being duly sworn

the he/she is the principal clerk of The Reporter, The Reporter Digital, published in Montgomery County for the dissemination of local or transmitted news and intelligence of a general character, which are duly qualified newspapers, and the annexed hereto is a copy of certain order, notice, publication or advertisement of:

LOWER GWYNEDD TOWNSHIP

Published in the following edition(s):

The Reporter, The Reporter Digital 04/11/23, 04/18/23

> Commonwealth of Pennsylvania - Notary Seal Mary D. Allison, Notary Public Delaware County My commission expires October 7, 2025 Commission number 1406447

Member. Pennsylvania Association of Notarles

Sworn to the subscribed before me this

Notary Public, State of Pennsylvania Acting in County of Delaware

Advertisement Information

Client Id: 881248 Ad Id: 2459080 PO: M. Farzetta PUBLIC NOTICE NOTICE OF INTENT TO ADOPT ORDINANCE LOWER GWYNEDD TOWNSHIP

NOTICE IS HEREBY GIVEN that the Lower Gwynedd Township Board of Supervisors, Mont-gomery County, Pennsylva-nla, at its regular meeting to be held on **Tuesday, April 25, 2023 at 7:00 PM**, will consider the adoption of the following proposed Ordinance summa-rized below:

AN ORDINANCE OF LOWER GWYNEDD TOWNSHIP, MONT-GOMERY COUNTY, COM-MONWEALTH OF PENNSYL-VANIA, AMENDING CERTAIN PROVISIONS OF THE CODE OF LOWER GWYNEDD TOWN-SHIP: SPECIFICALLY APPROV-ING CERTAIN AMENDMENTS TO THE LOWER GWYNEDD TOT HE LOWER GWYNEDD TOT HE LOWER GWYNEDD TOWNSHIP ZONING ORDI-NANCE: AMENDING CHAPTER 1292, TO DELETE THE DEFINI-TION OF "CAMPAGEN SIGN" IN SECTION 1250-04(a)(60) 1292, TO DELETE THE DEFINIT TION OF "CAMPAGN SIGN" IN SECTION 1250-04(a)(60) E, AND TO DELETE SECTION 1292.06(c), ENTITLED "CAM-PAIGN SIGNS"; REPEALING ANY OTHER INCONSISTENT ORDINANCES: PROVIDING A SEVERABILITY CLAUSE; AND SEVERABILITY CLAUSE; AND SEVERABILITY CLAUSE; AND NOT ON THE SECTION OF THE SECTION THE DESTINATION OF THE SECTION SEVERABILITY CLAUSE; AND SEVERA PROVIDING TIVE DATE.

This meeting with be con-ducted in-person at the Lower Gwynedd Township Build-ing, 1130 N. Bethlehem Pike, Ing, 1130 N. Betnienem Pike, Spring House, Pennsylvania, 19477, as well as via the Zoom telecommunication device platform (call-in information is provided in this public no-tice). The Zoom information is below:

Link: https://us02web.zoom. us/)/85923133885?pwd=bm4 rSXFjYzRLZiswaWU1bG8wYk hlQT09

Meeting ID: 859 2313 3885 Passcode: 013232 Call In #: 1 646 876 9923

Copies of the complete text of the proposed ordinance Copies of the complete text of the proposed ordinance are available at the Lower Gwynedd Township Munici-pal Building (located at 1130 N. Bethlehem Pike, Spring House, PA 19477, Telephone: (215) 646-5302 and may be ex-amined by appointment only from Monday through Friday between the hours of 8:00 AM and 4:30 PM (excepting holi-days). All interested persons and parties are invited to at-tend the meeting and offer any public comment prior to the Board of Supervisors tak-ing any official action on the adoption of the proposed or-dinance. Mimi Gleason, Interim Foundhard States and acader

Mimi Gleason. Interim Township Manager LAN: Apr. 11, 18. a-1

Sales Person: 063308



MEMORANDUM

ATTN:	Board of Supervisors
-------	----------------------

DATE: Thursday, April 20, 2023

Jamie P. Worman, Assistant Township Manager Jamie Worman FROM:

SUBJ: Assignment & Assumption of Agreements-1323 Gypsy Hill Road Subdivision (#18-05SUBD)

Listed on the BOS agenda for April 25, 2023 is authorization to approve an assignment and assumption agreement amending the responsibilities under the land development and stormwater management agreements for the 1323 Gypsy Hill Road Subdivision (#18-05SUBD), in which EK Construction LLC will assume the responsibilities contained within and Senate R.E. Holdings, LLC will be relieved of their obligation. The project, which was originally the Mackell Subdivision, has been sold and the obligations under the approved subdivision are being reassigned to the new owners. The appropriate financial security has been posted by EK Construction, LLC. Recommended action: It is recommended that the BOS approve the Assignment & Assumption Agreement of Lower Gwynedd Township Subdivision and Land Development Agreement, Stormwater Facilities Maintenance and Operation Agreement Permits and Approvals for the 1323 Gypsy Hill Road Subdivision as described in the attached document.

ASSIGNMENT AND ASSUMPTION OF LOWER GWYNEDD TOWNSHIP SUBDIVISION AND LAND DEVELOPMENT AGREEMENT, STORMWATER FACILITIES MAINTENANCE AND OPERATION AGREEMENT PERMITS AND <u>APPROVALS</u>

THIS ASSIGNMENT AND ASSUMPTION OF LOWER GWYNEDD TOWNSHIP SUBDIVISION AND LAND DEVELOPMENT AGREEMENT, STORMWATER FACILITIES MAINTENANCE AND OPERATION AGREEMENT, PERMITS AND APPROVALS ("Assignment") is made this _____ day of _____, 2023, by and between Senate R. E. Holdings, LLC, ("Assignor"), and EK Construction, LLC, a Pennsylvania limited liability company ("Assignee").

WITNESSETH:

WHEREAS, Assignor and Assignee entered into an Agreement for the Sale of Real Estate (the "Agreement"), wherein Assignor agreed to sell, and Assignee agreed to purchase, certain real estate situated in Lower Gwynedd Township, Montgomery County, Pennsylvania, containing approximately 65,073 square feet, and having an address of Lot 2 on Plan prepared by Hibbeln Engineering, LLC dated May 4, 2018 as revised from time to time and recorded at Montgomery County, Pennsylvania (the "**Property**"); and

WHEREAS, pursuant to the Agreement, Assignor desires to transfer and assign to Assignee all of Assignor's right, title and interest in and to any and all permits, licenses, plans, authorizations, approvals and certificates relating to the subdivision, development, ownership, operation or occupancy of the Property and Assignee desires to take and assume same.

NOW, THEREFORE, intending to be legally bound hereby, Assignor and Assignee agree as follows:

1. Assignor hereby transfers and assigns to Assignee all of Assignor's right, title and interest in, to and under the LOWER GWYNEDD TOWNSHIP SUBDIVISION AND LAND **DEVELOPMENT AGREEMENT**, the STORMWATER FACILITIES MAINTENANCE AND OPERATION AGREEMENT and all permits, licenses, plans, authorizations, approvals, and certificates relating to the subdivision, development, and ownership, operation or occupancy of the Property, including but not limited to any approvals from Lower Gwynedd Township, Montgomery County, the Department of Environmental Protection and/or any other municipality, agency or authority (collectively, the "Assigned Approvals"), subject to the terms and conditions thereof and the Agreement of Sale. Assignee hereby assumes all obligations with respect to the Assigned Approvals, including all obligations under the LOWER GWYNEDD TOWNSHIP SUBDIVISION AND LAND DEVELOPMENT AGREEMENT, the STORMWATER FACILITIES MAINTENANCE AND OPERATION AGREEMENT, subject to the terms and conditions of the Agreement of Sale. Assignee specifically agrees to replace the Assignor's existing Letter of Credit posted with Lower Gwynedd Township to the full satisfaction of the Township within thirty (10) days of Closing and to post its own deposit as may be requested by the Township to cover any future costs or expenses incurred by the Township and to refund or reimburse Assignor for any unused funds previously on deposit under Assignor's account.

2. After Settlement, Assignor shall provide all reasonable cooperation required to implement this assignment, including to execute, acknowledge and deliver, for no additional consideration, all assignments, transfers, and other documents as Assignee may reasonably request in order to vest in Assignee and perfect Assignee's right, title and interest in and to the Property and/or the LOWER GWYNEDD TOWNSHIP SUBDIVISION AND LAND DEVELOPMENT AGREEMENT, the STORMWATER FACILITIES MAINTENANCE AND OPERATION AGREEMENT and any other of the Assigned Approvals.

4. This Assignment shall be binding upon and inure to the benefit of Assignor, and Assignee and their respective successors and assigns.

5. This Assignment, its construction, validity and effect, its interpretation, performance and enforcement, and the remedies therefor, shall be governed and construed by and in accordance with the laws of the Commonwealth of Pennsylvania, without regard to its conflicts of laws doctrine.

IN WITNESS WHEREOF, Assignor and Assignee, being authorized to do so, have executed this Assignment as of the day and year first above written, each by its duly authorized representative, under seal.

ASSIGNEE: EK CONSTRUCTION LLC

ASSIGNOR: SENATE R. E. HOLDINGS, LLC

TOWNSHIP: LOWER GWYNEDD TOWNSHIP BOARD OF SUPERVISORS

By: Dancie a. xluett

ATTEST:

TOWNSHIP ACKNOWLEDGEMENT

COMMONWEALTH OF PENNSYLVANIA COUNTY OF MONTGOMERY SS

On this the, 11 day of April, 2023 before me the undersigned officer, personally appeared Danielle Duckett , who acknowledged himself/herself to be the Chair of the Board of Supervisors of Lower Gwynedd Township, and that he/she as such Chair, being authorized to do so, executed the foregoing instrument for the purposes therein contained by signing the name of the Township by himself/herself as such officer.

IN WITNESS WHEREOF, I have hereunto set my hand and official seal.

Notary Public My Commission Expires:

COMMONWEALTH OF PENNSYLVANIA COUNTY OF MONTGOMERY

Commonwealth of Pennsylvania - Notary Seal MICHELLE LOUISE FARZETTA - Notary Public Montgomery County My Commission Expires May 2, 2026 Commission Number 1419752

On this the, 21 day of lorch, 2023 before me the undersigned officer, personally appeared Eugene J. McNelly, III, , who acknowledged himself/herself to be the Member of Senate R. E. Holdings, LLC, and that he/she as such Member, being authorized to do so, executed the foregoing instrument for the purposes therein contained by signing the name of the Limited Liability Company by himself/herself as such officer.

f

IN WITNESS WHEREOF, I have hereunto set my hand and official seal.

oberta U Mongra **Notary Public**

My Commission Expires: 08/02/2025

COMMONWEALTH OF PENNSYLVANIA COUNTY OF MONTGOMERY

Roberta A. Dougert, Notary Public Montgomery County My Commission Expires August 02, 2025 Commission Number 1041867

SS

SS

On this the, 24th day of March, 2023 before me the undersigned officer, personally appeared , who acknowledged himself/herself to be the Member of EK Construction, LLC, and that he/she as such Member, being authorized to do so, executed the foregoing instrument for the purposes therein contained by signing the name of the Limited Liability Company by himself/herself as such officer.

IN WITNESS WHEREOF A have hereunto set my hand and official seal.

Notary Public

My Commission Expires:

Commonwealth of Pennsylvania - Notary Seal Michael G. Wade, Notary Public **Bucks County** My Commission Expires August 24, 2026 Commission Number 1172670 Member, Pennsylvania Association of Notaries

Memo

То:	Board of Supervisors
From:	Mimi Gleason, Interim Township Manager
Date:	April 21, 2023
Re:	Wells Fargo Lease Extension

Recommended action: Approve the amendment to the lease with Wells Fargo for the 2024-2029 term and two renewal options.

Lower Gwynedd signed a lease with Wells Fargo in 2012, a continuation of a lease going back to at least 1989. The 2012 lease provided for a 5-year term from May 1, 2014 to April 30, 2019 with 3% annual rent increases and 2 additional 5-year options that Wells Fargo could elect to exercise as long as they were in good standing with the terms of the lease. They exercised the first option in 2018, resulting in the current term that continues through April 30, 2024.

With the attached proposed amendment to the lease, Wells Fargo is confirming that they wish to exercise the second option, but with amended terms for the next 5-year period, as well as the addition of two more 5-year options. Rent would increase by 2.5% each year.

AMENDMENT TO LEASE

Spring House, PA – 1140 N. Bethlehem Pike (BE #140350)

THIS AMENDMENT TO LEASE ("<u>Amendment</u>") is entered into by LOWER GWYNEDD TOWNSHIP ("<u>Landlord</u>"), and WELLS FARGO BANK, N.A. ("<u>Tenant</u>"), as of the date this Amendment is executed by the last to sign of Landlord and Tenant as shown on the signature page(s) attached hereto, with reference to the following recitals of facts.

A. Landlord and Tenant are parties to that certain Lease dated February 21, 1989, as amended by that certain Extension and Amendment to Lease dated June 2, 2003; that certain Lease Renewal Amendment dated April 26, 2012; and that certain Wells Fargo "Living Will" Letter Agreement dated March 15, 2017 (executed by Landlord on May 1, 2017) (collectively, the "Lease"), with respect to certain premises located at 1140 N. Bethlehem Pike, Spring House, Pennsylvania, as more fully described in the Lease (the "**Premises**").

B. Section 4 of the Lease Renewal Amendment grants Tenant two (2) options to extend the term for five (5) additional years each. Tenant exercised one of the options and, therefore, the term of the Lease expires April 30, 2024. Tenant hereby exercises the second of the options. Subject to the terms of this Amendment, the parties desire to confirm the exercise of the second option, to provide for the rent to be paid during the option term, and to otherwise modify the Lease as set forth below.

The parties agree as follows:

1. <u>Capitalized Terms & Recitals</u>. Capitalized terms used in this Amendment that are not specifically defined herein have the meanings given such terms in the Lease. The above recitals are incorporated herein as if fully set forth below.

2. <u>Renewal Term</u>. The current term of the Lease expires April 30, 2024. The term of the Lease is hereby renewed for an additional term beginning May 1, 2024, and expiring at midnight at the end of April 30, 2029. During the renewal term, Tenant shall pay to Landlord annual rent in equal monthly installments on or before the due date as set forth in the Lease in the amounts set forth in the table below.

Lease Period (Dates)	Annual Rent	Monthly Rent
May 1, 2024 – April 30, 2025	\$152,768.00	\$12,730.67
May 1, 2025 – April 30, 2026	\$156,587.20	\$13,048.93
May 1, 2026 – April 30, 2027	\$160,501.88	\$13,375.16
May 1, 2027 – April 30, 2028	\$164,514.43	\$13,709.54
May 1, 2028 – April 30, 2029	\$168,627.29	\$14,052.27

3. <u>Further Renewal Options</u>. Tenant may renew the Lease for two (2) additional terms of five (5) years each (i.e., May 1, 2029, to April 30, 2034, and May 1, 2034, to April 30, 2039) by giving written notice of renewal to Landlord at least twelve (12) months prior to expiration of the then current term of the Lease. If Tenant so renews, during the additional renewal term(s) Tenant shall pay to Landlord annual rent in equal monthly installments on or before the due date as set forth in the Lease in the amounts set forth in the table below.

Lease Period (Dates)	Annual Rent	Monthly Rent
May 1, 2029 – April 30, 2030	\$172,842.97	\$14,403.58
May 1, 2030 – April 30, 2031	\$177,164.04	\$14,763.67
May 1, 2031 – April 30, 2032	\$181,593.15	\$15,132.76

Lease Period (Dates)	Annual Rent	Monthly Rent
May 1, 2032 – April 30, 2033	\$186,132.97	\$15,511.08
May 1, 2033 – April 30, 2034	\$190,786.30	\$15,898.86
May 1, 2034 – April 30, 2035	\$195,555.96	\$16,296.33
May 1, 2035 – April 30, 2036	\$200,444.85	\$16,703.74
May 1, 2036 – April 30, 2037	\$205,455.98	\$17,121.33
May 1, 2037 – April 30, 2038	\$210,592.38	\$17,549.36
May 1, 2038 – April 30, 2039	\$215,857.18	\$17,988.10

4. <u>**Operations.**</u> Landlord covenants that it will not allow a drug-involved premises (21 U.S.C. § 856) within the development where the Premises are located.

5. <u>Regulatory Closure Period</u>. As a national banking association, Tenant is required to provide at least 90 days' notice to customers in case of a branch closing. Therefore, if Tenant's right to possess the Premises is terminated for any reason (other than the scheduled expiration of the term of the Lease in accordance with the Lease), whether for default, casualty, eminent domain, or otherwise, Tenant may, if it so elects, and if it continues to pay rent, have a period of 150 days after any such termination to wind up its affairs, send out required notices, and vacate the Premises.

6. <u>Brokers</u>. Each party represents to the other that it has had no dealings with any real estate broker, agent, or finder in connection with the negotiation of this Amendment and that it knows of no real estate broker or agent entitled to any commission or finder's fee in connection with this Amendment. Each party shall indemnify and hold harmless the other party from and against any and all claims, demands, losses, liabilities, lawsuits, judgments, costs, and expenses (including attorneys' fees and costs) with respect to any leasing commission, finder's fee, or equivalent compensation alleged to be owing on account of the indemnifying party's dealings with any real estate broker, agent, or finder.

7. <u>Confirmation of Lease</u>. Except as otherwise set forth in this Amendment, the Lease remains in full force and effect in accordance with its original terms and is binding on Landlord and Tenant, their respective heirs, executors, administrators, successors, and assigns. If there is a conflict between this Amendment and the Lease, this Amendment will control.

8. <u>Authority & Consent</u>. Each party represents to the other party that this Amendment: (i) resulted from an arm's-length negotiation; (ii) has been duly authorized, executed, and delivered by and on behalf of such party; and (iii) constitutes the valid, binding, and enforceable agreement of such party in accordance with the terms of this Amendment. In addition, Landlord represents to Tenant that no consent of any third party (e.g., any lender) is required for Landlord to execute this Amendment.

9. <u>No Construction Against Drafting Party</u>. Landlord and Tenant acknowledge that each of them and their respective counsel have had an opportunity to review this Amendment and that this Amendment will not be construed for or against either party merely because such party prepared or drafted this Amendment or any particular provision thereof.

10. <u>Counterparts & Digital Signatures</u>. The parties may execute this Amendment in multiple counterparts, each of which constitutes an original, and all of which, collectively, constitute only one agreement. The signatures of all parties need not appear on the same counterpart. This Amendment is valid, binding, and enforceable against a party only when executed by an authorized individual on behalf of a party by means of (i) an electronic signature that complies with the federal Electronic Signatures in Global and National Commerce Act, state enactments of the Uniform Electronic Transactions Act, or any other relevant and applicable electronic signatures law; (ii) an original manual signature; or (iii) a faxed, scanned, or photocopied manual signature. Each electronic signature or faxed, scanned, or photocopied

manual signature has for all purposes the same validity, legal effect, and admissibility in evidence as an original manual signature. This Amendment is effective upon delivery of one executed counterpart from each party to the other parties. In proving this Amendment, a party must produce or account only for the executed counterpart of the party to be charged.

11. <u>Access to Premises</u>. Due to the sensitive and regulated nature of Tenant's business, Landlord shall not allow any person convicted of a Violent Crime (defined below) to enter the Premises on behalf of Landlord pursuant to Landlord's access rights set forth in the Lease or to provide, directly or indirectly, any service, repair, maintenance, etc., on behalf of Landlord pursuant to the Lease. "<u>Violent</u> <u>Crime</u>" means an offense that has as an element the use, attempted use, or threatened use of physical force against the person or property of another (e.g., murder, non-negligent manslaughter, rape/sexual assault, robbery, aggravated assault, harassment, stalking, etc.). In addition, Landlord, its agents, employees, and contractors, are not permitted entry to any restricted area of the Premises (i.e., the vault, behind the teller counter, or other secured area).

12. <u>Anti-Money Laundering, Sanctions, and Anti-Corruption</u>.

"AML Laws" means all U.S. anti-money laundering laws that criminalize money 12.1. laundering or any predicate crimes to money laundering. "Anti-Corruption Laws" means the U.S. Foreign Corrupt Practices Act and any similar applicable statute, rule, or regulation relating to bribery or corruption. "Sanctions" means any economic, trade, or financial sanctions, sectoral sanctions, secondary sanctions, trade embargoes, or anti-terrorism laws imposed from time to time by the United States government including but not limited to those administered or enforced by the U.S. Department of Treasury's Office of Foreign Assets Control. Each party represents to the other party that it is not a target of Sanctions and will not directly or indirectly transfer any of its interest in the Lease to a target of Sanctions. At all times during the term of the Lease each party shall not violate applicable Sanctions, AML Laws, or Anti-Corruption Laws to the extent that such violation results in it being unlawful for the non-violating party to transact business under the Lease with the violating party. If a violation occurs that results in it being unlawful for the non-violating party to transact business under the Lease with the violating party, the non-violating party may suspend, upon written notice thereof to the violating party, any monetary obligations under the Lease until such time as the violating party is no longer in violation. In addition, if such violation is not cured promptly, the non-violating party may terminate the Lease upon prior written notice thereof to the violating party.

12.2. "<u>Sanctions Info</u>" means (i) full legal name, (ii) TIN/SSN for an entity or individual, as applicable, that is a party to this Amendment or the Lease, and (iii) full current business street address. "<u>Entity Signatory</u>" (collectively, "<u>Entity Signatories</u>") means an entity that executes this Amendment or the Lease directly or indirectly for an entity party. Landlord shall, prior to execution of the Amendment, deliver to Tenant a notice setting forth Sanctions Info for all entities and individuals that are a party to the Amendment and for all Entity Signatories (e.g., if the entity executing the Amendment is John Smith LLC (the entity party) by Peter Jones LLC, its sole manager (the Entity Signatory), by Jack Miller, its sole manager, then the notice must include Sanctions Info for John Smith LLC and for Peter Jones LLC, but not for Jack Miller). Thereafter, each party shall, within five (5) business days after receipt of written notice thereof from the other party, deliver to the requesting party a notice setting forth the Sanctions Info (see example above) for all entities and individuals that are a party to the Lease and for all Entity Signatories.

13. <u>Amendment Date</u>. The date this Amendment is signed by the last party to sign it (as indicated by the date associated with that party's signature) will be deemed the date of this Amendment. If a party signs but fails to date a signature the date that the other party receives the signing party's signature will be deemed to be the date that the signing party signed this Amendment and the other party may in-

scribe that date as the date associated with the signing party's signature; provided, however, if only one party dated this Amendment, then such date is the date of this Amendment.

14. <u>Merger/Prior Agreements</u>. THIS AMENDMENT CONSTITUTES THE FINAL AGREEMENT BETWEEN THE PARTIES WITH RESPECT TO THE LEASE AS AMENDED BY THIS AMENDMENT. IT IS THE COMPLETE AND EXCLUSIVE EXPRESSION OF THE PAR-TIES' AGREEMENT ON THE MATTERS CONTAINED IN THIS AMENDMENT. ALL PRIOR AND CONTEMPORANEOUS NEGOTIATIONS AND AGREEMENTS BETWEEN THE PAR-TIES ON THE MATTERS CONTAINED IN THIS AMENDMENT ARE EXPRESSLY MERGED INTO AND SUPERSEDED BY THIS AMENDMENT. THE PROVISIONS OF THIS AMEND-MENT MAY NOT BE EXPLAINED, SUPPLEMENTED, OR QUALIFIED THROUGH EVI-DENCE OF TRADE USAGE OR A PRIOR COURSE OF DEALINGS. IN ENTERING INTO THIS AMENDMENT, THE PARTIES HAVE NOT RELIED UPON ANY STATEMENT, REPRE-SENTATION, WARRANTY, OR AGREEMENT OF THE OTHER PARTY EXCEPT FOR THOSE EXPRESSLY CONTAINED IN THIS AMENDMENT AND IN THE LEASE. THERE IS NO CONDITION PRECEDENT TO THE EFFECTIVENESS OF THIS AMENDMENT OTHER THAN THOSE EXPRESSLY STATED IN THIS AMENDMENT.

> [Remainder of Page Left Blank Intentionally – Signatures on Following Page(s)]

The parties hereby execute this Amendment as of the dates set forth below.

Landlord:

Tenant:

EDOCS-#23357485-v1-WF_as_T_-_Amendment_2022-09-30_(Final).doc



MEMORANDUM

- TO: Mimi Gleason, Lower Gwynedd Township
- **FROM:** Chad Dixson, AICP, PP Sean Hughes
- **CC:** Jamie Worman, Lower Gwynedd Township Michelle Eve, P.E., McMahon, a Bowman company
- **DATE:** April 19, 2023
 - RE: Spring House Phase 2 Roadway Improvement Project Contractor Staging Area Request Lower Gwynedd Township, Montgomery County, PA McMahon Project No. 815182.2A

Please find attached the Contractor's Request for use of the Lower Gwynedd Township corner property on the western side of the Spring House intersection during the project construction.

If you have any questions on the request, please contact Sean Hughes at (215) 530-3670 or shughes@bowman.com.

SLB/ Attachment

I:\eng\LOWERGW1\815182.2A Springhouse Phase 2\Const_Services\11_Correspondence

Sean,

James D. Morrissey Inc is requesting to use the vacant lot adjacent to the SW corner of Sumneytown Pike and N Bethlehem Pike for the duration of the job.

During our stay, we anticipate storing the following:

- Small Utility Trailer or Box
- Stone
- Precast drainage materials
- MPT signage
- Porto Jon
- 2-3 Pieces of Equipment
- Misc. Job site materials

In return we will retore the area to its original condition.

If you have any questions, please let me know

Thank you,

Chris Hook Project Manager/Estimator James D. Morrissey, Inc. 9119 Frankford Avenue Philadelphia, PA. 19114 Phone: 215-333-8000 Fax: 215-624-3308 Cell: 215-651-8345



April 7, 2023

File No. 999-1022-02-A

Mimi Gleason, Interim Township Manager Lower Gwynedd Township 1130 N. Bethlehem Pike, Spring House, PA 19477

Reference: 2023 Lower Gwynedd Township Milling and Paving Program Bid Award Recommendation

Dear Ms. Gleason:

Pursuant to your request, Gilmore & Associates, Inc. has reviewed the six (6) bids submitted for the above referenced project. (A copy of the complete bid tabulation and the cost per roadway based on the low bidder's unit prices have been attached for your review.)

Upon review, we have determined that James D. Morrisey, Inc. is the low bidder for the project. All the required bid documents were properly completed, and a Bid Bond was included. James D. Morrisey, Inc. has previously worked on in other municipalities on similar projects. As such, we feel comfortable they are capable of handling this project.

After discussions with Township staff, we recommend the items under the Base Bid be awarded at this time. As such, we recommend that the contract for the 2023 Lower Gwynedd Township Milling and Paving Program be awarded to **James D. Morrisey, Inc.**, in the amount of **\$310,523.40**.

If you have any questions regarding the above, please contact this office.

Sincerely,

1 F. B. 111

Edward Brown, P.E. Project Manager Gilmore & Associates, Inc.

EB/

Enclosure: As referenced

cc: Fred Zollers, Public Works Director Jamie Worman, Assistant Manager Neil A Stein, Esq., Township Solicitor. James Hersh, P.E., Gilmore & Associates, Inc.

65 East Butler Avenue | Suite 100 | New Britain, PA 18901 | Phone: 215-345-4330 | Fax: 215-345-8606

G GILMORE & ASSOCIATES, INC.

&A BID TABULATION

CLIENT: Lower Gwynedd Township

PROJECT NAME: 2023 Milling and Paving Program

Total: Base Bid + Alternates 1 & 2

PROJECT NUMBER: 999-1022-02-A PROJECT BID OPENING: April 5, 2023		9	ames D. Morrissey, Inc. 119 Frankford Avenue Philadelphia PA, 19114	104	Glasgow, Inc. Willow Grove Avenue Glenside PA, 19038	Innovative	Construction Services 1851 Maple Avenue Folcroft, PA 19032		
[QUA	NTITY	UNIT		UNIT		UNIT	
#	DESCRIPTION	&	JNITS	PRICE	TOTAL	PRICE	TOTAL	PRICE	TOTAL
BASE B	BID								
1	1.5" Full Width Roadway Mill	21447	SY	\$3.20	\$68,630.40	\$2.80	\$60,051.60	\$2.80	\$60,051.60
2	Adjust Manhole Rim Elevations	31	EA	\$830.00	\$25,730.00	\$966.00	\$29,946.00	\$960.00	\$29,760.00
3	Pavement Repair Type I	365	SY	\$20.00	\$7,300.00	\$55.40	\$20,221.00	\$26.75	\$9,763.75
4	1.5" Superpave Wearing Course	21447	SY	\$9.00	\$193,023.00	\$9.00	\$193,023.00	\$9.70	\$208,035.90
5	24" White Thermoplastic Pavement Marking	118	LF	\$10.00	\$1,180.00	\$9.70	\$1,144.60	\$10.75	\$1,268.50
6	4" Double Yellow Thermoplastic Pavement Marking	2182	LF	\$3.00	\$6,546.00	\$2.60	\$5,673.20	\$2.10	\$4,582.20
7	4" White Thermoplastic Pavement Marking	4264	LF	\$1.00	\$4,264.00	\$1.02	\$4,349.28	\$1.05	\$4,477.20
8	Bike Lane Symbol	8	EA	\$400.00	\$3,200.00	\$484.50	\$3,876.00	\$425.00	\$3,400.00
9	Crosswalk Striping	1	EA	\$650.00	\$650.00	\$479.40	\$479.40	\$690.00	\$690.00
	NATE 1 - SCHOOL HOUS ROAD - DEKALB PIKE (PA 20) - NOT AWARDED	2) TO PLYMO	OUTH						
A1.1	1.5" Full Width Roadway Mill	3680	SY	\$2.70	\$9,936.00	\$2.80	\$10,304.00	\$2.80	\$10,304.00
A1.2	Pavement Repair Type I	30	SY	\$15.00	\$450.00	\$55.40	\$1,662.00	\$26.75	\$802.50
A1.3	1.5" Superpave Wearing Course	3680	SY	\$9.00	\$33,120.00	\$9.00	\$33,120.00	\$9.70	\$35,696.00
A1.4	24" White Thermoplastic Pavement Marking	24	LF	\$10.00	\$240.00	\$10.66	\$255.84	\$10.75	\$258.00
	NATE 2 - GWYNEDD AVENUE - GYPSY HILL ROAD TO WARDED	GATE AT RA	AILROAD -						
A2.1	1.5" Full Width Roadway Mill	3837	SY	\$2.70	\$10,359.90	\$2.80	\$10,743.60	\$2.80	\$10,743.60
A2.2	Pavement Repair Type I	20	SY	\$15.00	\$300.00	\$55.40	\$1,108.00	\$26.75	\$535.00
A2.3	1.5" Superpave Wearing Course	3837	SY	\$9.00	\$34,533.00	\$9.00	\$34,533.00	\$9.70	\$37,218.90
A2.4	24" White Thermoplastic Pavement Marking	20	LF	\$10.00	\$200.00	\$10.20	\$204.00	\$10.75	\$215.00
	Total Base Bid			Г	\$310,523.40	Г	\$318,764.08	Г	\$322,029.15
	Alternate 1				\$43,746.00		\$45,341.84		\$47,060.50
	Alternate 2				\$45,392.90		\$46,588.60		\$48,712.50

\$417,802.15

\$399,662.30

\$410,694.52

G GILMORE & ASSOCIATES, INC.

&A BID TABULATION

CLIENT: Lower Gwynedd Township

PROJECT NAME: 2023 Milling and Paving Program

PROJECT NUMBER: 999-1022-02-A PROJECT BID OPENING: April 5, 2023		Bloo	oming Glen Contractors 901 Minsi Trail Perkasie, PA 18944		Harris Blacktopping 082 Taylorsville Road n Crossing, PA 18951	125	onizio Contractors, Inc. 0 Conshohocken Road Ishohocken, PA 19428		
ĺ		QUA	NTITY	UNIT		UNIT		UNIT	
#	DESCRIPTION	&	UNITS	PRICE	TOTAL	PRICE	TOTAL	PRICE	TOTAL
BASE B	ID								
1	1.5" Full Width Roadway Mill	21447	SY	\$3.25	\$69,702.75	\$2.70	\$57,906.90	\$3.30	\$70,775.10
2	Adjust Manhole Rim Elevations	31	EA	\$1,275.00	\$39,525.00	\$1,460.00	\$45,260.00	\$1,560.00	\$48,360.00
3	Pavement Repair Type I	365	SY	\$41.00	\$14,965.00	\$42.20	\$15,403.00	\$34.00	\$12,410.00
4	1.5" Superpave Wearing Course	21447	SY	\$9.30	\$199,457.10	\$9.65	\$206,963.55	\$10.00	\$214,470.00
	24" White Thermoplastic Pavement Marking	118	LF	\$10.25	\$1,209.50	\$10.75	\$1,268.50	\$12.00	\$1,416.00
6	4" Double Yellow Thermoplastic Pavement Marking	2182	LF	\$2.00	\$4,364.00	\$2.10	\$4,582.20	\$2.40	\$5,236.80
7	4" White Thermoplastic Pavement Marking	4264	LF	\$1.00	\$4,264.00	\$1.05	\$4,477.20	\$1.20	\$5,116.80
8	Bike Lane Symbol	8	EA	\$400.00	\$3,200.00	\$424.00	\$3,392.00	\$500.00	\$4,000.00
9	Crosswalk Striping	1	EA	\$650.00	\$650.00	\$688.00	\$688.00	\$800.00	\$800.00
	NATE 1 - SCHOOL HOUS ROAD - DEKALB PIKE (PA 202) 7 NOT AWARDED	O PLYMO	OUTH						
A1.1	1.5" Full Width Roadway Mill	3680	SY	\$4.00	\$14,720.00	\$2.70	\$9,936.00	\$3.30	\$12,144.00
	Pavement Repair Type I	30	SY	\$52.00	\$1,560.00	\$42.20	\$1,266.00	\$34.00	\$1,020.00
	1.5" Superpave Wearing Course	3680	SY	\$9.50	\$34,960.00	\$9.65	\$35,512.00	\$10.00	\$36,800.00
A1.4	24" White Thermoplastic Pavement Marking	24	LF	\$9.50	\$228.00	\$10.75	\$258.00	\$12.00	\$288.00
	NATE 2 - GWYNEDD AVENUE - GYPSY HILL ROAD TO GA VARDED	ATE AT R.	AILROAD -						
A2.1	1.5" Full Width Roadway Mill	3837	SY	\$4.00	\$15,348.00	\$2.70	\$10,359.90	\$3.30	\$12,662.10
A2.2	Pavement Repair Type I	20	SY	\$75.00	\$1,500.00	\$42.20	\$844.00	\$34.00	\$680.00
	1.5" Superpave Wearing Course	3837	SY	\$9.50	\$36,451.50	\$9.65	\$37,027.05	\$10.00	\$38,370.00
A2.4	24" White Thermoplastic Pavement Marking	20	LF	\$10.00	\$200.00	\$10.75	\$215.00	\$12.00	\$240.00
	Total Base Bid			Г	\$337,337.35	Г	\$339,941.35	Г	\$362,584.70
	Alternate 1				\$51,468.00		\$46,714.00		\$49,964.00
	Alternate 2				\$53,499.50		\$48,445.95		\$51,952.10

Total: Base Bid + Alternates 1 & 2 \$442,304.85 \$435,359.30 \$464,78	Total: Base Bid + Alternates 1 & 2	\$442,304.85	\$435,359.30	\$464,788.80
---	------------------------------------	--------------	--------------	--------------



April 7, 2023

File No. 999-1022-02-B

Mimi Gleason, Interim Township Manager Lower Gwynedd Township 1130 N. Bethlehem Pike P.O. Box 625 Spring House, PA 19477

Reference: 2023 Lower Gwynedd Township: Ultra-Thin Bonded Wearing Course Bid Award Recommendation

Dear Ms. Gleason:

Pursuant to your request, Gilmore & Associates, Inc. has reviewed the one (1) bid submitted for the above referenced project. (A copy of the complete bid tabulation has been attached for your review.)

Upon examination, we have determined that Asphalt Maintenance Solutions, Inc. is the low bidder for the project. All the required bid documents were properly completed and a Bid Bond was included. Asphalt Maintenance Solutions, Inc. has performed similar work in Lower Gwynedd Township in recent years. As such, we feel comfortable they are capable of handling this project.

After discussions with Township Staff, we recommend the items under the Base Bid be awarded at this time. As such, we recommend that the contract for the 2023 Lower Gwynedd Township Ultra-Thin Bonded Wearing Course project be awarded to **Asphalt Maintenance Solutions, Inc.**, in the amount of **\$207,429.41**.

If you have any questions regarding the above, please contact this office.

Sincerely,

F.R. 111

Edward Brown, P.E. Project Manager Gilmore & Associates, Inc.

EB/

Enclosure: As referenced

cc: Fred Zollers, Public Works Director Jamie Worman, Assistant Manager Neil A Stein, Esq., Township Solicitor. James Hersh, P.E., Gilmore & Associates, Inc.

65 East Butler Avenue | Suite 100 | New Britain, PA 18901 | Phone: 215-345-4330 | Fax: 215-345-8606

G GILMORE & ASSOCIATES, INC.

&A **BID TABULATION**

CLIENT: Lower Gwynedd Township

PROJECT NAME: 2023 Ultra-Thin Bonded Wearing Course

PROJECT NUMBER: 999-1022-02-B

PROJECT BID DATE: April 5, 2023

#	DESCRIPTION	QUANTITY & UNITS		UNIT PRICE	TOTAL
BASE	BID				
1	1" Mill at Driveway Aprons	418	SY	\$45.39	\$18,973.02
2	Crack Sealant	130	GAL	\$46.50	\$6,045.00
3	Ultra-Thin Bonded Wearing Course	19021	SY	\$9.59	\$182,411.39
ALTE	RNATE 1 - PENNBROOKE LANE - NOT AWARDED				
4	1" Mill at Driveway Aprons	50	SY	\$45.39	\$2,269.50
5	Crack Sealant	20	GAL	\$46.50	\$930.00
6	Ultra-Thin Bonded Wearing Course	2730	SY	\$10.34	\$28,228.20
ALTE	RNATE 2 - PARSONS LANE - NOT AWARDED				
4	1" Mill at Driveway Aprons	115	SY	\$45.39	\$5,219.85
5	Crack Sealant	25	GAL	\$46.50	\$1,162.50
6	Ultra-Thin Bonded Wearing Course	4950	SY	\$10.34	\$51,183.00

Total: Base Bid	\$207,429.41
Alternate 1	\$31,427.70
Altermnate 2	\$57,565.35

Total: Base Bid +Alternates 1 & 2	\$296,422.46
-----------------------------------	--------------

Asphalt Maintenance Solutions, Inc. P.O. Box 387

Center Valley, PA 18034

Memo

То:	Board of Supervisors
From:	Mimi Gleason
Date:	April 21, 2023
Re:	Settlement of Property Assessment

Recommended action: Authorize the Solicitor to sign the stipulation to settle the property assessment appeal for 1252 Meetinghouse Road.

The owner of the residential property at 1232 Meeting House Road appealed their property assessment, which is the tax base to which school, county and township real estate tax rates are applied. The Board of Assessment had initially reduced the assessment from \$1,680,160 to \$1,219,400, effective January 1, 2021.

The Taxpayers then appealed to the Court of Common Pleas. Montgomery County and Lower Gwynedd Township, but not the Wissahickon School District, are parties to the appeal.

The Board of Assessment and Taxpayer have agreed to a settlement wherein the Property's assessment would be decreased from \$1,219,400 to \$1,031,800. The Property's assessment shall remain at \$1,031,800 for each subsequent tax year until there is another subsequent successful assessment appeal, a change in the Property or a change in the Property's assessment as permitted by applicable law.

The property recently appraised for \$2.6 million Given the current common level ratio (i.e. assessed value to market value) of 40% for Montgomery County, the assessment in the settlement is generally consistent with the appraised market value of the property.

IN RE: APPEAL OF R. BRUCE AND	: IN THE COURT OF COMMON PLEAS
AUDREY M. CARNEVALE FROM THE DECISION OF THE MONTGOMERY	: Montgomery County, Pennsylvania
COUNTY BOARD OF ASSESSMENT APPEALS, LOWER GWYNEDD TOWNSHIP,	
MONTGOMERY COUNTY, PA FOR THE TAX	: CIVIL ACTION – LAW
YEAR 2021	: TAX ASSESSMENT APPEAL
TAX PARCEL NO. 39-00-02711-00-4	: No. 2020-15821

<u>ORDER</u>

AND NOW, this _____ day of _____, 2022, it is hereby ORDERED and

DECREED that the terms and conditions of the attached Stipulation to Settle are accepted as terms and conditions of a binding Order.

IT IS FURTHER ORDERED and DECREED that the Montgomery County Board of

Assessment Appeals shall make the appropriate change in assessment as agreed to in the attached Stipulation to Settle and that the Prothonotary shall marked the above-captioned action "settled, discontinued and ended."

BY THE COURT:

 J_{\cdot}

UNRUH, TURNER, BURKE & FREES, P.C. BY: JOHN K. FIORILLO, ESQUIRE ATTORNEY I.D. NO. 55658 P.O. BOX 515 WEST CHESTER, PA 19381-0515 610-692-1371 : ATTORNEYS FOR APPELLANT

IN RE: APPEAL OF R. BRUCE AND AUDREY M. CARNEVALE FROM THE DECISION OF THE MONTGOMERY COUNTY BOARD OF ASSESSMENT APPEALS, LOWER GWYNEDD TOWNSHIP, MONTGOMERY COUNTY, PA FOR THE TAXX YEAR 2021 : TAX ASSESSMENT APPEAL TAX PARCEL NO. 39-00-02711-00-4 : No. 2020-15821

STIPULATION TO SETTLE

WHEREAS, this matter involves a property located at 1252 Meetinghouse Road,

Gwynedd, PA in of Lower Gwynedd Township ("Township"), Montgomery County ("County"),

PA, and further identified as Tax Parcel No. 39-00-02711-00-4 ("Property"); and

WHEREAS, the Property is located within the Wissahickon School District ("School

District"); and

WHEREAS, Appellants, R. Bruce and Audrey M. Carnevale, the owners of the Property,

prior to the deadline for filing 2021 annual assessment appeals, filed an appeal to the

Montgomery County Board of Assessment Appeals ("Board of Assessment") challenging the

Property's assessment of \$1,680,160.; and

WHEREAS, the Board of Assessment rendered a decision that the assessment of the Property reducing the assessment from \$1,680,160 to \$1,219,400, effective January 1, 2021 for County and Township real estate taxes and July 1, 2021 for School District real estate taxes; and

WHEREAS, the Appellants appealed to the Montgomery County Court of Common Pleas ("Court") the Board of Assessment's decision that set the Property's assessment at \$1,219,400 as above noted; and

WHEREAS, based upon the risk and hazards of litigation, the parties – the Appellant, the Board of Assessment, the Township and the County – decided it is in their best interests to settle the above-captioned matter based upon the terms and conditions outlined in this Stipulation to Settle.

NOW THEREFORE, the undersigned, intending to be legally bound and to bind their respective clients, agree to the following settlement:

1. Effective January 1, 2021 for the County's and the Township's 2021 tax years and July 1, 2021 for the School District's 2021-2022 tax year, the Property's assessment shall be decreased from \$1,219,400 to \$1,031,800.

2. Effective January 1, 2022 for the County's and Township's 2022 tax years and July 1, 2022 for the School District's 2022-2023 tax year, the Property's assessment shall be remain at \$1,031,800.

3. Effective January 1, 2023 for the County's and Township's 2022 tax years and July 1, 2023 for the School District's 2023-2024 tax year, the Property's assessment shall remain at \$1,031,800.

4. The Property's assessment shall remain at **\$1,031,800** for each subsequent tax year until there is another subsequent successful assessment appeal, a change in the Property or a change in the Property's assessment as permitted by the Board of Assessment by applicable law.

- 2 -

5. The County (including Montgomery County Community College), the Township, and the School District are collectively known as the "Taxing Authorities."

6. As a result of the decrease in assessment, there may have been an overpayment in real estate taxes for the Property to the County (including the Montgomery County Community College) and the Township for tax years 2021 and 2022 and to the School District for tax year 2021-2022 and possibly 2022-2023. Upon approval of the Stipulation to Settle by this Honorable Court, the tax collectors and/or business managers for the Tax Authorities, shall refund to the Appellants, if applicable, the above referenced overpayments, without interest.

7. If the Appellants paid their taxes during the discount period, then two percent shall be deducted from the amount of the overpayment of taxes as calculated based on the payment of taxes at the face amount to adjust for the payment of taxes during the discount period.

8. This Stipulation to Settle shall be binding upon the undersigned, the undersigns' clients, their clients' successors, grantees and assigns.

9. The parties hereto request that this Honorable Court enter the foregoing Court Order attached hereto approving and confirming this Stipulation to Settle.

10. All refunds from the Taxing Authorities, if any, and assuming the tax collectors cooperate with the Taxing Authorities in determining the amount of refunds, if any, shall be issued within 60 days of the date of the Honorable Court's Order approving this Stipulation to Settle.

- 3 -

11. If there are any outstanding tax liens or taxes due and owing on the

Property, or any outstanding interest or penalties, then the refunds shall be applied toward those outstanding taxes, tax liens, interest or penalties before issuance of any refund to Appellants.

12. The undersigned represent and warrant that they have received the

appropriate authorization from their clients to execute this Stipulation to Settle.

13. This Stipulation to Settle may be executed in counterparts.

14. The parties further agree that any facsimile or electronic signature shall be deemed to have been fully delivered and shall be as effective as an original signature and shall be equally binding as though delivered directly by hand to each other.

John K. Fiorillo, Esquire, Attorney for R. Bruce and Audrey M. Carnevale Samantha Magee, Esquire, Attorney for Montgomery County Board of Assessment Appeals

Brian O. Phillips, Esquire Attorney for Montgomery County Neil Andrew Stein, Esquire, Attorney for Lower Gwynedd Township

APPRAISAL OF REAL PROPERTY



LOCATED AT

1252 Meetinghouse Rd Gwynedd, PA 19454 LOT#054, TAX MAP#005; MSA#33874

FOR

UNRUH TURNER BURKE & FREES P.O. BOX 515 WEST CHESTER, PA 19381

OPINION OF VALUE

2,100,000

AS OF

06/17/2020

BY

MATTHEW MCCABE BENCHMARK APPRAISAL GROUP, LTD 200 S CLINTON ST SUITE 100 DOYLESTOWN, PA 18901 (215) 938-1300 matthew@benchmarkapr.com Benchmark Appraisal Group

R	ESIDENTIAL APPRAISAL R	EPORT	File No.: 20068124		
	Property Address: 1252 Meetinghouse Rd	City: Gwynedd	State: PA Zip Code: 19454		
┝	County: MONTGOMERY Legal	Description: LOT#054, TAX MAP#005; MSA#33874			
С			02711-004		
SUBJECT		ssessments: \$ N/A Borrower (if applicable): N/A			
SU	Current Owner of Record: R Bruce & Audrey M Carrent Project Type: PUD Condominium Cooperat		Vacant Manufactured Housing		
		ive Other (describe) HOA: \$ Map Reference: 33874	\$ per year per month Census Tract: 2012.01		
_	e	Market Value (as defined), or other type of value (describe)	Census Haci. 2012.01		
	This report reflects the following value (if not Current, see comments):		Retrospective Prospective		
F	Approaches developed for this appraisal: Sales Comparison Approach Cost Approach Income Approach (See Reconciliation Comments and Scope of Work)				
H					
ASSIGNMEI	Intended Use: MARKET VALUE				
SSI					
¥					
	Client: UNRUH TURNER BURKE & FREES Appraiser: MATTHEW MCCABE	Address: P.O. BOX 515, WEST CHESTER, PA			
	Appraiser: MATTHEW MCCABE	Address: 200 S CLINTON ST SUITE 100, DOYL Predominant One-Unit Housing Present	Land Use Change in Land Use		
	Built up: X Over 75% 25-75% Under 2	0	83 % Not Likely		
z	Growth rate: 🗌 Rapid 🔀 Stable 🗌 Slow	X Owner \$(000) (yrs) 2-4 Unit	1 % Likely * X In Process *		
I 음	Property values: 🗌 Increasing 🛛 🗙 Stable 🗌 Declining		3 % * To: RESIDENTIAL		
E	Demand/supply: 🗌 Shortage 🛛 🗙 In Balance 🗌 Over Su		3% DWELLINGS		
SCI	Marketing time: 🗌 Under 3 Mos. 🔀 3-6 Mos. 🗌 Over 6 N		10 %		
Ш	Market Area Boundaries, Description, and Market Conditions (including	support for the above characteristics and trends):	EE ADDENDUM		
EA					
AR					
Ē					
MARKET AREA DESCRIPTION					
È					
_	Dimensions: 142 X IRREGULAR	Site Area: 4.81 ac			
	Dimensions: 142 X IRREGULAR Zoning Classification: A	Site Area: 4.81 ac Description: RESIDENT	ΤΙΔΙ		
		Zoning Compliance: 🔀 Legal 🗌 Legal nonconforming (gra			
	Are CC&Rs applicable? 🗌 Yes 🔀 No 🗌 Unknown 🛛 Ha		ent (if applicable) \$ /		
	Highest & Best Use as improved: 🛛 🗙 Present use, or 🗌 Ot	her use (explain)			
	Actual Use as of Effective Date: SINGLE FAMILY HOME				
Z		<u>TZONING AND CONSIDERATION GIVEN TO THE 4</u> .E, PHYSICALLY POSSIBLE, FINANCIALLY FEASIE			
CRIPTION		TS HIGHEST AND BEST USE AS A SINGLE FAMILY			
CRI		Improvements Type Public Private Topograp			
ES	Electricity X Street	MACADAM Size	Above Average For Area		
SITE DES	Gas 🛛 Curb/Gu		IRREGULAR		
ST	Water X Sidewal				
	Sanitary Sewer Image: Street Lights NONE Image: View AVERAGE Storm Sewer Image: Street Lights NONE Image: View AVERAGE				
	Other site elements: X Inside Lot Corner Lot Cul de Sac Underground Utilities Other (describe)				
	FEMA Spec'l Flood Hazard Area 🗌 Yes 🗙 No FEMA Flood Zone 🗶 FEMA Map # 42091C0278G FEMA Map Date 03/02/2016				
	Site Comments: SUBJECT SITE IS LEVEL AT STREET GRADE, AND IMPROVED WITH A TWO STORY SINGLE FAMILY DETACHED				
	DWELLING.				
	General Description Exterior Description	Foundation Basement	None Heating		
	# of Units <u>1</u> Acc.Unit Foundation <u>M</u>		3,001 Type FWA		
			<u>65</u> Fuel <u>GAS</u>		
			JOIST/DW		
	Design (Style) <u>COLONIAL</u> Gutters & Dwnspts. <u>A</u> Existing Proposed Und.Cons. Window Type	LUM Sump Pump X Walls ISULATED Dampness □ N/A Floor	DW/CONCR Cooling TILE/CON Central YES		
S		O/YES Settlement UNKNOWN Outside Entry			
	Effective Age (Yrs.) 5	Infestation UNKNOWN			
ME	Interior Description Appliances	Attic None Amenities	Car Storage None		
Ň		Stairs 🛛 Fireplace(s) # Woodstove(s) #	Garage # of cars (29 Tot.)		
IMPROVEMENT		Drop Stair Patio 2	Attach. 9		
ž		Scuttle 🗌 Deck <u>1</u> Doorway 🔲 Porch 2	Detach BltIn		
뷤	Bath Floor CERAMIC Dishwasher Bath Wainscot CERAMIC Fan/Hood		Carport		
OF T		Heated Pool IN-GROUND	Driveway 20		
	Washer/Dryer	Finished	Surface MACADAM		
E	Finished area above grade contains: 14 Rooms 6 Bedrooms 4.2 Bath(s) 8,477 Square Feet of Gross Living Area Above Grade				
RIP		JDE A TWO REAR PATIOS, I/G POOL, REAR DECK	, FRONT AND REAR PORCHES,		
ESCRIPTION	PARTIAL FINISHED BASEMENT, W/ BATH. Describe the condition of the property (including physical, functional ar				
В	Describe the condition of the property (including physical, functional and external obsolescence): COMMON AND TYPICAL TO THE AREA. OVERALL QUALITY WAS GOOD. AT THE TIME OF INSPECTION THE SUBJECT WAS				
	FOUND TO BE IN GOOD OVERALL CONDITION. THE SUBJECT'S SIZE AND VALUE OF IMPROVEMENTS DO CONFORM TO THE				
	SUBJECT"S MARKET AREA.				
	Convrightic 2007	by a la mode, inc. This form may be reproduced unmodified without written permission,	however, a la mode, inc. must be acknowledged and crediter		
G		DTAL" appraisal software by a la mode, inc 1-800-ALAMODE	3/2007		

. . . ----

HISTORY	My research did 🗅							e No.: 20068		
TORY			ales or transfers of the subje	ct property for the	three years prio	r to the effe	ctive date of this a	opraisal.		
<u>10</u>	Data Source(s): Core									
	1st Prior Subject S	Sale/Transfer Ana	lysis of sale/transfer history a	and/or any current	agreement of sa	ıle/listing:	PER PU	BLIC RECOR	D, NO	
ဟ	Date: SOLD 04/0)8/2011 TF	ANSACTIONS WITH	IN THE PAST	THREE YE	ARS.				
Ξ	Price: S.P. \$1,260									
TRANSFER	Source(s): CoreLogic									
E S	2nd Prior Subject									
ž										
2	Date:									
-	Price:									
	Source(s):									
	SALES COMPARISON AF	PPROACH TO VALUE (if de		e Sales Comparisor				al.		
	FEATURE	SUBJECT	COMPARABLE S	ALE # 1	COM	PARABLE SA	ALE # 2	COMPA	RABLE SA	LE # 3
	Address 1252 Meetinghouse Rd		1308 Meetinghous	e Rd	212 Cathca	art Rd		1343 Fordin	q Brool	k Rd
	Gwynedd, PA 19454		Gwynedd, PA 1945		Gwynedd,	PA 1943	87	Ambler, PA	19002	
	Proximity to Subject		2.60 blocks E		1.85 miles		-	1.48 miles S		
	Sale Price	\$ N/		2,000,000		\$	1,872,500		, \$	2,300,000
	Sale Price/GLA	\$ /sq.f	•	2,000,000		3 /sq.ft.	1,672,500			2,300,000
		+ / • •						200112		
	Data Source(s)	PHYS INSPECT	MLS#1002769792		MLS#PAM			MLS#PAMC		
	Verification Source(s)	PB RC/OWNER	MLS/BRKR/PUB R		MLS/BRKF			MLS/BRKR/		
	VALUE ADJUSTMENTS	DESCRIPTION	DESCRIPTION	+(-) \$ Adjust.	DESCRIP	TION	+(-) \$ Adjust.	DESCRIPTI	ON	+(-) \$ Adjust.
	Sales or Financing	N/A	NONE NOTED		NONE NOT	TED		NONE NOTE	ED	
	Concessions	N/A	CONV		CONV			CASH		
	Date of Sale/Time	N/A	11/2019		03/2020			12/2019		
	Rights Appraised	FEE SIMPLE	FEE SIMPLE		FEE SIMPL	E		FEE SIMPLE		
	Location	AVERAGE	AVERAGE		AVERAGE			AVERAGE		
	Site	4.81 ac	3.4 ac	. 70 000	1.18 ac		+180,000	-		. 100 004
	View			+70,000			+100,000			+100,000
		AVERAGE	RESIDENTIAL/AV		RESIDENT		<u> </u>	RESIDENTI	AL/AV	
	Design (Style)	COLONIAL	COLONIAL	l	COLONIAL			COLONIAL		
	Quality of Construction	AVERAGE	AVERAGE	ļ	AVERAGE			AVERAGE		
	Age	8	13	0	13			16		0
	Condition	GOOD	SIMILAR	0	SIMILAR		0	SIMILAR		0
	Above Grade	Total Bdrms Baths	Total Bdrms Baths		Total Bdrms	Baths		Total Bdrms	Baths	
	Room Count	14 6 4.2	16 4 5.2	-25,000		5.2	-25,000		6.2	-50,000
	Gross Living Area	8,477 sq.ff		-90,000		486 sq.ft.	+50,000		41 sq.ft.	-63,000
	Basement & Finished			-90,000	· · · · · · · · · · · · · · · · · · ·	400 34.11.	+30,000		41 34.11.	-03,000
	Rooms Below Grade	FULL	FULL		FULL	(5 4 - 1 1		FULL		
		FINISHED/BATH	FINISHED/BATH		FINISHED/			FINISHED/B	AIH	
	Functional Utility	AVERAGE	AVERAGE		AVERAGE			AVERAGE		
	Heating/Cooling	FWA/CA	FWA/CA		FWA/CA			FWA/CA		
-	Energy Efficient Items	NONE	NONE		NONE			NONE		
CH	Garage/Carport	9 CAR GAR	5 CAR GAR	+40,000	4 CAR GA	R	+50,000	5 CAR GAR		+40,000
PPROA	Porch/Patio/Deck	MULTI	SIMILAR		SIMILAR			SIMILAR		C
PR	KITCHEN/BATHS	MODERN	SIMILAR				SIMILAR		0	
API	I/G POOL	I/G POOL	NONE		25,000 NONE		+25,000			+25,000
	elevator	NONE	ELEVATOR		DELEVATOR -50,00				.20,000	
SO	GUEST HOUSE	NONE	NONE	-00,000	NONE -50,0		-00,000	GUEST HOL	195	150.000
2			NONE		NONE			GUEST HOU	J 3E	-150,000
COMPARISON	Net Adiveteent (Tetel)							N		
S	Net Adjustment (Total)		+ 🗙 - \$	-30,000		<u> </u>	230,000		1 - \$	-98,000
	Adjusted Sale Price		Net 1.5 %		Net	12.3 %		Net	4.3 %	
ES	of Comparables		Gross 15.0 %\$	1,970,000	Gross	20.3 %	2,102,500	Gross 1	8.6 %\$	2,202,000
ш	Summary of Sales Compar	rison Approach TH	IREE COMPETITIVE	SINGLE FAM	IILY SALES	WERE S	SELECTED F	ROM WITHIN	THE SU	JBJECT'S
			HBORHOOD. THE	SALES UTILI				<i><i><i><i>u</i></i></i></i> <i><i>u</i><i></i><i>u</i><i>u</i><i></i><i>u</i><i>u</i></i>		
		COMPARABLE NEIC			ZED COMP.		AVORABLY V	ITH THE SU	BJECT	AND ARE
			ERNATIVE TO THE 1	TYPICAL BUY						AND ARE
	CONSIDERED AN	ACCEPTABLE ALT			ER. THE S					AND ARE
	CONSIDERED AN	ACCEPTABLE ALT	ERNATIVE TO THE 1		ER. THE S					AND ARE
	CONSIDERED AN	ACCEPTABLE ALT	ERNATIVE TO THE 1		ER. THE S					AND ARE
	CONSIDERED AN	ACCEPTABLE ALT	ERNATIVE TO THE 1		ER. THE S					AND ARE
	CONSIDERED AN	ACCEPTABLE ALT	ERNATIVE TO THE 1		ER. THE S					AND ARE
	CONSIDERED AN	ACCEPTABLE ALT	ERNATIVE TO THE 1		ER. THE S					AND ARE
	CONSIDERED AN	ACCEPTABLE ALT	ERNATIVE TO THE 1		ER. THE S					AND ARE
	CONSIDERED AN	ACCEPTABLE ALT	ERNATIVE TO THE 1		ER. THE S					AND ARE
	CONSIDERED AN	ACCEPTABLE ALT	ERNATIVE TO THE 1		ER. THE S					AND ARE
	CONSIDERED AN	ACCEPTABLE ALT	ERNATIVE TO THE 1		ER. THE S					AND ARE
	CONSIDERED AN	ACCEPTABLE ALT	ERNATIVE TO THE 1		ER. THE S					AND ARE
	CONSIDERED AN	ACCEPTABLE ALT	ERNATIVE TO THE 1		ER. THE S					
	CONSIDERED AN	ACCEPTABLE ALT	ERNATIVE TO THE 1		ER. THE S					
	CONSIDERED AN	ACCEPTABLE ALT	ERNATIVE TO THE 1		ER. THE S					
	CONSIDERED AN	ACCEPTABLE ALT	ERNATIVE TO THE 1		ER. THE S					
	CONSIDERED AN	ACCEPTABLE ALT	ERNATIVE TO THE 1		ER. THE S					
	CONSIDERED AN	ACCEPTABLE ALT	ERNATIVE TO THE 1		ER. THE S					
	CONSIDERED AN	ACCEPTABLE ALT	ERNATIVE TO THE 1		ER. THE S					
	CONSIDERED AN	ACCEPTABLE ALT	ERNATIVE TO THE 1		ER. THE S					
	CONSIDERED AN	ACCEPTABLE ALT	ERNATIVE TO THE 1		ER. THE S					
	CONSIDERED AN	ACCEPTABLE ALT	ERNATIVE TO THE 1		ER. THE S					
	CONSIDERED AN	ACCEPTABLE ALT	ERNATIVE TO THE 1		ER. THE S					
	CONSIDERED AN	ACCEPTABLE ALT	ERNATIVE TO THE 1		ER. THE S					
	CONSIDERED AN	ACCEPTABLE ALT	ERNATIVE TO THE 1		ER. THE S					
	CONSIDERED AN	ACCEPTABLE ALT	ERNATIVE TO THE 1		ER. THE S					
	CONSIDERED AN	ACCEPTABLE ALT	ERNATIVE TO THE 1		ER. THE S					
SALE	CONSIDERED AN	ACCEPTABLE ALT	ERNATIVE TO THE 1		ER. THE S					
	CONSIDERED AN	ACCEPTABLE ALT	ERNATIVE TO THE 1		ER. THE S					
	CONSIDERED AN. COMPARABLES A	ACCEPTABLE ALT	ERNATIVE TO THE 1 R APPRAISAL. (SEE		ER. THE S					
	CONSIDERED AN. COMPARABLES A	ACCEPTABLE ALT	ERNATIVE TO THE 1 R APPRAISAL. (SEE		ER. THE S					
SAL	CONSIDERED AN. COMPARABLES A	ACCEPTABLE ALT	ERNATIVE TO THE 1 R APPRAISAL. (SEE		/ER. THE S			ST AVAILAB		

RESIDENTIAL APPRAISAL REPORT

COST APPROACH TO VALUE (if developed) The Cost Approach was not developed for this appraisal. File No.: 20068124

Provide adequate information for replication of the following cost figures and calculations.								
	Support for the opinion of site value (summary of comparable land sales or other methods for esti		E NEARLY 100% BUILT-UP					
	NATURE OF THE SUBJECT NEIGHBORHOOD, AND THUS THE LIMIT			*				
	PURCHASER OF PROPERTIES SUCH AS THE SUBJECT WOULD NO							
	PROPERTY ON THE LAND. THUS, SITE VALUATION FOR THE SUB.	JECT WOULD NOT BE AP	PPLICABLE	WITHIN OUR ANALYSIS.				
				٨				
т	ESTIMATED REPRODUCTION OR REPLACEMENT COST NEW			=\$				
COST APPROACH	Source of cost data:	DWELLING	Sq.Ft. @ \$	=\$				
02	Quality rating from cost service: Effective date of cost data:		Sq.Ft. @ \$	===				
Б	Comments on Cost Approach (gross living area calculations, depreciation, etc.):		Sq.Ft. @ \$	=\$				
N.	REMAINING ECONOMIC LIFE = 65+- YEARS.	-	Sq.Ft. @ \$	=\$				
ST		-	Sq.Ft. @ \$	=\$				
8	SEE SKETCH FOR SQUARE FOOTAGE.			=\$				
		Garage/Carport	Sq.Ft. @ \$	=\$				
	THE ACTUAL AGE OF THE PROPERTY WAS 8+- YEARS.	Total Estimate of Cost-New	E	====				
		- 	Functional	External				
	THE EFFECTIVE OF THE PROPERTY IS 5+- YEARS.	Depreciation		=\$()			
		Depreciated Cost of Improvements		=\$				
		"As-is" Value of Site Improvement	ts	=\$				
		_		=\$				
				=\$				
		INDICATED VALUE BY COST APP	ROACH	=\$				
Ξ	INCOME APPROACH TO VALUE (if developed) The Income Approach was not dev	eloped for this appraisal.						
AC	Estimated Monthly Market Rent \$ X Gross Rent Multiplier	= \$		Indicated Value by Income Approa	ach			
RO	Summary of Income Approach (including support for market rent and GRM):							
INCOME APPROACH								
A I								
N								
ŭ								
Z								
	PROJECT INFORMATION FOR PUDs (if applicable) The Subject is part of a Plan	ned Unit Development.						
	Legal Name of Project:							
	Describe common elements and recreational facilities:							
PUD								
в.								
	Indicated Value by: Sales Comparison Approach \$ 2,100,000 Cost Approach (if	developed) \$	Income Appro	bach (if developed) \$				
	Final Reconciliation WE HAVE PLACED MOST WEIGHT ON THE VALUE I	INDICATION OF THE DIRE	CT SALES	COMPARISON,				
	Final Reconciliation <u>WE HAVE PLACED MOST WEIGHT ON THE VALUE I</u> SUPPORTED BY GOOD COMPARABLE DATA. COST AND INCOME							
7	SUPPORTED BY GOOD COMPARABLE DATA. COST AND INCOME							
NOI	SUPPORTED BY GOOD COMPARABLE DATA. COST AND INCOME							
IATION	SUPPORTED BY GOOD COMPARABLE DATA. COST AND INCOME	APPROACHES WERE NO	T APPLICA	BLE.				
CILIATION	SUPPORTED BY GOOD COMPARABLE DATA. COST AND INCOME	APPROACHES WERE NO ations on the basis of a Hypo hetical Condition that the repairs	T APPLICA	BLE.				
DNCILIATION	SUPPORTED BY GOOD COMPARABLE DATA. COST AND INCOME	APPROACHES WERE NO ations on the basis of a Hypo hetical Condition that the repairs	T APPLICA	BLE.				
ECONCILIATION	SUPPORTED BY GOOD COMPARABLE DATA. COST AND INCOME	APPROACHES WERE NO ations on the basis of a Hypo hetical Condition that the repairs	T APPLICA	BLE.				
RECONCILIATION	SUPPORTED BY GOOD COMPARABLE DATA. COST AND INCOME	APPROACHES WERE NO ations on the basis of a Hypo hetical Condition that the repairs on or deficiency does not requir	T APPLICA thetical Conditi or alterations e alteration or	BLE. on that the improvements have be have been completed, subject repair:				
RECONCILIATION	SUPPORTED BY GOOD COMPARABLE DATA. COST AND INCOME A This appraisal is made X "as is", Subject to completion per plans and specific: completed, subject to the following repairs or alterations on the basis of a Hypoti the following required inspection based on the Extraordinary Assumption that the condition This report is also subject to other Hypothetical Conditions and/or Extraordinary Assumption	APPROACHES WERE NO ations on the basis of a Hypo hetical Condition that the repairs on or deficiency does not requir sumptions as specified in the at	T APPLICA thetical Conditi or alterations e alteration or tached addenda	BLE.	to			
RECONCILIATION	SUPPORTED BY GOOD COMPARABLE DATA. COST AND INCOME This appraisal is made X "as is",	APPROACHES WERE NO ations on the basis of a Hypo hetical Condition that the repairs on or deficiency does not requir sumptions as specified in the at to, defined Scope of Work, Sta	T APPLICAN thetical Conditi or alterations e alteration or tached addenda	BLE.	to 			
RECONCILIATION	SUPPORTED BY GOOD COMPARABLE DATA. COST AND INCOME This appraisal is made X "as is",	APPROACHES WERE NO ations on the basis of a Hypo hetical Condition that the repairs on or deficiency does not requir sumptions as specified in the at the defined Scope of Work, Sta pecified value type), as defined	T APPLICA thetical Conditi or alterations e alteration or tached addenda atement of As d herein, of t	BLE.	to ons, ject			
RECONCILIATION	SUPPORTED BY GOOD COMPARABLE DATA. COST AND INCOME This appraisal is made X "as is",	APPROACHES WERE NO ations on the basis of a Hypo hetical Condition that the repairs on or deficiency does not requir sumptions as specified in the at r, defined Scope of Work, Sta becified value type), as defined 06/17/2020	T APPLICAN thetical Conditi or alterations e alteration or tached addenda atement of As d herein, of t , which is	BLE.	to ons, ject sal.			
	SUPPORTED BY GOOD COMPARABLE DATA. COST AND INCOME A This appraisal is made X "as is",	APPROACHES WERE NO ations on the basis of a Hypo hetical Condition that the repairs on or deficiency does not requir sumptions as specified in the at to, defined Scope of Work, Sta becified value type), as defined 06/17/2020 d/or Extraordinary Assumptions	T APPLICAN thetical Conditii or alterations e alteration or tached addenda atement of As d herein, of ti , which is s included in	BLE.	to ons, ject sal.			
	SUPPORTED BY GOOD COMPARABLE DATA. COST AND INCOME A This appraisal is made X "as is",	APPROACHES WERE NO ations on the basis of a Hypo hetical Condition that the repairs on or deficiency does not requir sumptions as specified in the at t, defined Scope of Work, Sta becified value type), as defined 06/17/2020 d/or Extraordinary Assumptions ich are considered an integral p	T APPLICAN thetical Conditii or alterations e alteration or tached addenda atement of As d herein, of ti , which is s included in	BLE.	to ons, ject sal.			
	SUPPORTED BY GOOD COMPARABLE DATA. COST AND INCOME A This appraisal is made X "as is",	APPROACHES WERE NO ations on the basis of a Hypo hetical Condition that the repairs on or deficiency does not requir sumptions as specified in the at t, defined Scope of Work, Sta becified value type), as defined 06/17/2020 d/or Extraordinary Assumptions ich are considered an integral p	T APPLICAN thetical Conditii or alterations e alteration or tached addenda atement of As d herein, of ti , which is s included in	BLE.	to ons, ject sal.			
	SUPPORTED BY GOOD COMPARABLE DATA. COST AND INCOME A This appraisal is made X "as is",	APPROACHES WERE NO ations on the basis of a Hypo hetical Condition that the repairs on or deficiency does not requir sumptions as specified in the at r, defined Scope of Work, Sta becified value type), as defined 06/17/2020 d/or Extraordinary Assumptions tich are considered an integral p bort.	T APPLICA thetical Conditi or alterations e alteration or tached addenda atement of As d herein, of th , which is s included in part of the rep	BLE.	to ons, ject sal.			
	SUPPORTED BY GOOD COMPARABLE DATA. COST AND INCOME A This appraisal is made X "as is",	APPROACHES WERE NO ations on the basis of a Hypo hetical Condition that the repairs on or deficiency does not requir sumptions as specified in the at r, defined Scope of Work, Sta becified value type), as defined 06/17/2020 d/or Extraordinary Assumptions hich are considered an integral p bort. dendum	T APPLICA thetical Conditi or alterations e alteration or tached addenda atement of As d herein, of t , which is s included in part of the rep	BLE.	to ons, ject sal. be			
ATTACHMENTS RECONCILIATION	SUPPORTED BY GOOD COMPARABLE DATA. COST AND INCOME A	APPROACHES WERE NO ations on the basis of a Hypo hetical Condition that the repairs on or deficiency does not requir sumptions as specified in the at r, defined Scope of Work, Sta becified value type), as defined 06/17/2020 d/or Extraordinary Assumptions hich are considered an integral p bort. dendum	T APPLICA thetical Conditi or alterations e alteration or tached addenda atement of As d herein, of t , which is s included in part of the rep	BLE.	to ons, ject sal. be			
	SUPPORTED BY GOOD COMPARABLE DATA. COST AND INCOME A	APPROACHES WERE NO ations on the basis of a Hypo hetical Condition that the repairs on or deficiency does not requir sumptions as specified in the at to, defined Scope of Work, Sta becified value type), as defined O6/17/2020 d/or Extraordinary Assumptions inch are considered an integral p oort. dendum	T APPLICAN thetical Condition or alterations e alteration or tached addenda atement of As d herein, of the s included in which is s included in wart of the republic h Addenda tendum	BLE.	to ons, ject sal. be			
	SUPPORTED BY GOOD COMPARABLE DATA. COST AND INCOME A	APPROACHES WERE NO ations on the basis of a Hypo hetical Condition that the repairs on or deficiency does not requir sumptions as specified in the at to, defined Scope of Work, Sta becified value type), as defined O6/17/2020 d/or Extraordinary Assumptions ich are considered an integral p bort. dendum	T APPLICAN thetical Condition or alterations e alteration or tached addenda atement of As d herein, of the s included in which is s included in wart of the republic haddenda endum R BURKE &	BLE. on that the improvements have been have been completed,	to ons, ject sal. be			
	SUPPORTED BY GOOD COMPARABLE DATA. COST AND INCOME A This appraisal is made X ''as is'',	APPROACHES WERE NO ations on the basis of a Hypo hetical Condition that the repairs on or deficiency does not requir sumptions as specified in the at to, defined Scope of Work, Sta becified value type), as defined O6/17/2020 d/or Extraordinary Assumptions hich are considered an integral p bort. dendum Photograp fum Flood Add Name: UNRUH TURNEL P.O. BOX 515, WEST CHE	T APPLICA thetical Conditi or alterations e alteration or tached addenda atement of As d herein, of th , which is s included in part of the rep h Addenda lendum R BURKE & STER, PA	BLE. on that the improvements have bein have been completed,	to ons, ject sal. be			
	SUPPORTED BY GOOD COMPARABLE DATA. COST AND INCOME A	APPROACHES WERE NO ations on the basis of a Hypo hetical Condition that the repairs on or deficiency does not requir sumptions as specified in the at t, defined Scope of Work, Sta becified value type), as defined O6/17/2020 d/or Extraordinary Assumptions inch are considered an integral p oort. dendum	T APPLICA thetical Conditi or alterations e alteration or tached addenda atement of As d herein, of th , which is s included in hart of the repu- h Addenda lendum R BURKE & R GI required	BLE. on that the improvements have bein have been completed,	to ons, ject sal. be			
	SUPPORTED BY GOOD COMPARABLE DATA. COST AND INCOME A	APPROACHES WERE NO ations on the basis of a Hypo hetical Condition that the repairs on or deficiency does not requir sumptions as specified in the at to, defined Scope of Work, Sta becified value type), as defined O6/17/2020 d/or Extraordinary Assumptions hich are considered an integral p bort. dendum Photograp fum Flood Add Name: UNRUH TURNEL P.O. BOX 515, WEST CHE	T APPLICA thetical Conditi or alterations e alteration or tached addenda atement of As d herein, of th , which is s included in hart of the repu- h Addenda lendum R BURKE & R GI required	BLE. on that the improvements have bein have been completed,	to ons, ject sal. be			
	SUPPORTED BY GOOD COMPARABLE DATA. COST AND INCOME A	APPROACHES WERE NO ations on the basis of a Hypo hetical Condition that the repairs on or deficiency does not requir sumptions as specified in the at t, defined Scope of Work, Sta becified value type), as defined O6/17/2020 d/or Extraordinary Assumptions inch are considered an integral p oort. dendum	T APPLICA thetical Conditi or alterations e alteration or tached addenda atement of As d herein, of th , which is s included in hart of the repu- h Addenda lendum R BURKE & R GI required	BLE. on that the improvements have bein have been completed,	to ons, ject sal. be			
ATTACHMENTS	SUPPORTED BY GOOD COMPARABLE DATA. COST AND INCOME A	APPROACHES WERE NO ations on the basis of a Hypo hetical Condition that the repairs on or deficiency does not requir sumptions as specified in the at t, defined Scope of Work, Sta becified value type), as defined O6/17/2020 d/or Extraordinary Assumptions inch are considered an integral p oort. dendum	T APPLICA thetical Conditi or alterations e alteration or tached addenda atement of As d herein, of th , which is s included in hart of the repu- h Addenda lendum R BURKE & R STER, PA 2 R (if required	BLE. on that the improvements have bein have been completed,	to ons, ject sal. be			
ATTACHMENTS	SUPPORTED BY GOOD COMPARABLE DATA. COST AND INCOME A	APPROACHES WERE NO ations on the basis of a Hypo hetical Condition that the repairs on or deficiency does not requir sumptions as specified in the at t, defined Scope of Work, Sta becified value type), as defined 06/17/2020 d/or Extraordinary Assumptions ich are considered an integral p oort. dendum	T APPLICA thetical Conditi or alterations e alteration or tached addenda atement of As d herein, of th , which is s included in hart of the repu- h Addenda lendum R BURKE & R STER, PA 2 R (if required	BLE. on that the improvements have bein have been completed,	to ons, ject sal. be			
ATTACHMENTS	SUPPORTED BY GOOD COMPARABLE DATA. COST AND INCOME A	APPROACHES WERE NO Attemptions on the basis of a Hypo hetical Condition that the repairs on or deficiency does not requir sumptions as specified in the at to, defined Scope of Work, Sta becified value type), as defined Of/17/2020 d/or Extraordinary Assumptions ich are considered an integral p oort. dendum Photograp fum Photograp fum Flood Add Name: UNRUH TURNER P.O. BOX 515, WEST CHE SUPERVISORY APPRAISER (if appli Supervisory or	T APPLICAN thetical Conditii or alterations e alteration or tached addenda atement of As d herein, of th , which is s included in mart of the rep th Addenda lendum R BURKE & STER, PA T R (if required cable)	BLE.	to ons, ject sal. be			
ATTACHMENTS	SUPPORTED BY GOOD COMPARABLE DATA. COST AND INCOME A	APPROACHES WERE NO Attemptions on the basis of a Hypo hetical Condition that the repairs on or deficiency does not requir sumptions as specified in the at t, defined Scope of Work, Sta becified value type), as defined Of/17/2020 d/or Extraordinary Assumptions ich are considered an integral p oort. dendum Photograp fum Photograp fum Flood Add Name: UNRUH TURNEE P.O. BOX 515, WEST CHE SUPERVISORY APPRAISER (if appli Supervisory or Co-Appraiser Name: ANTHOP	T APPLICAN thetical Conditii or alterations e alteration or tached addenda atement of As d herein, of th , which is s included in hart of the repu- h Addenda lendum R BURKE & STER, PA T R (if required cable)	BLE. on that the improvements have bein have been completed,	to ons, ject sal. be			
ATTACHMENTS	SUPPORTED BY GOOD COMPARABLE DATA. COST AND INCOME A	APPROACHES WERE NO ations on the basis of a Hypo hetical Condition that the repairs on or deficiency does not requir sumptions as specified in the at t, defined Scope of Work, Sta becified value type), as defined Of/17/2020 d/or Extraordinary Assumptions ich are considered an integral p oort. dendum Photograp flood Add Name: UNRUH TURNEL P.O. BOX 515, WEST CHE SUPERVISORY APPRAISEF or CO-APPRAISER (if appli Supervisory or Co-Appraiser Name: ANTHOP Company: BENCHMARK A	T APPLICAN thetical Condition or alterations e alteration or tached addenda atement of As d herein, of the s included in which is s included in which is s included in which is s sincluded in s	BLE.	to ons, ject sal. be			
	SUPPORTED BY GOOD COMPARABLE DATA. COST AND INCOME A	APPROACHES WERE NO Attemptions on the basis of a Hypo hetical Condition that the repairs on or deficiency does not requir sumptions as specified in the at t, defined Scope of Work, Sta becified value type), as defined O6/17/2020 d/or Extraordinary Assumptions inch are considered an integral p oort. dendum Photograp tum Flood Add Name: UNRUH TURNER P.O. BOX 515, WEST CHE SUPERVISORY APPRAISEF or CO-APPRAISER (if appli Supervisory or Co-Appraiser Name: ANTHOP Company: BENCHMARK A Phone: (215) 938-1300	T APPLICAN thetical Condition or alterations e alteration or tached addenda atement of As d herein, of the s included in hart of the repu- th Addenda endum R BURKE & STER, PA - R (if required cable) NY L. SALVI PPRAISAL Fa	BLE.	to ons, ject sal. be			
ATTACHMENTS	SUPPORTED BY GOOD COMPARABLE DATA. COST AND INCOME A	APPROACHES WERE NO Attemptions on the basis of a Hypo hetical Condition that the repairs on or deficiency does not requir sumptions as specified in the at t, defined Scope of Work, Sta becified value type), as defined O6/17/2020 d/or Extraordinary Assumptions ich are considered an integral p oort. dendum Photograp tum Flood Add Name: UNRUH TURNER P.O. BOX 515, WEST CHE SUPERVISORY APPRAISEI or CO-APPRAISER (if appli Supervisory or Co-Appraiser Name: ANTHOP Company: BENCHMARK A Phone: (215) 938-1300 E-Mail: sr@benchmarkapr.	T APPLICAN thetical Condition or alterations e alteration or tached addenda atement of As d herein, of the s included in hart of the repu- th Addenda endum R BURKE & STER, PA R (if required cable) VY L. SAL VI PPRAISAL Fa com	BLE.	to ons, ject sal. be			
ATTACHMENTS	SUPPORTED BY GOOD COMPARABLE DATA. COST AND INCOME A Support District Structure This appraisal is made X "as is",	APPROACHES WERE NO ations on the basis of a Hypo hetical Condition that the repairs on or deficiency does not requir sumptions as specified in the at t, defined Scope of Work, Sta becified value type), as defined O6/17/2020 d/or Extraordinary Assumptions ich are considered an integral p oot. dendum Photograp tum Brood Add Name: UNRUH TURNER P.O. BOX 515, WEST CHE SUPERVISORY APPRAISEF or CO-APPRAISER (if appli Supervisory or Co-Appraiser Name: ANTHOP Company: BENCHMARK A Phone: (215) 938-1300 E-Mail: sr@benchmarkapr. Date of Report (Signature): 07/d	T APPLICAN thetical Condition or alterations e alteration or tached addenda atement of As d herein, of the s included in hart of the rep th Addenda endum R BURKE & STER, PA R (if required cable) YY L. SAL VI PPRAISAL Fa com D9/2020	BLE.	to ons, ject sal. be			
ATTACHMENTS	SUPPORTED BY GOOD COMPARABLE DATA. COST AND INCOME A Image: Support of the subject of the following repairs or alterations on the basis of a Hypott the following required inspection based on the Extraordinary Assumption that the conditional property is also subject to other Hypothetical Conditions and/or Extraordinary Assesses Based on the degree of inspection of the subject property, as indicated below and Appraiser's Certifications, my (our) Opinion of the Market Value (or other sp of this report is: \$ 2,100,000 , as of: If indicated above, this Opinion of Value is subject to Hypothetical Conditions and A true and complete copy of this report contains 23 pages, including exhibits wh properly understood without reference to the information contained in the complete rep Attached Exhibits: Scope of Work Limiting Cond./Certifications Hypothetical Conditions Extraordinary Assumptions Client Contact: JOHN FIORILLO Map Addenda Additional Sales Hypothetical Conditions Extraordinary Assumptions Client Contact: JOHN FIORILLO Company: BENCHMARK APPRAISAL GROUP, LTD Phone: (215) 938-1300 Fax: E-Mail: mathew@benchmarkapr.com Eat Date of Report (Signature): 07/09/2020 Eat License or Certification #: LAT001038 State: PA	APPROACHES WERE NO APPROACHES WERE NO ations on the basis of a Hypo hetical Condition that the repairs on or deficiency does not requir sumptions as specified in the at t, defined Scope of Work, Sta becified value type), as defined O6/17/2020 d/or Extraordinary Assumptions ich are considered an integral p oot. dendum Photograp tum BENCHMARK A Phone: (215) 938-1300 E-Mail: sr@benchmarkapr. Date of Report (Signature): 07/0 License or Certification #: GAu	T APPLICAN thetical Condition or alterations e alteration or tached addenda atement of As d herein, of the s included in which is s included in art of the republic the Addenda tendum R BURKE & STER, PA TER R (if required cable) Y L. SALVI PPRAISAL Fa com 09/2020 000442L	BLE. on that the improvements have been have been completed,	to ons, ject sal. be			
ATTACHMENTS	SUPPORTED BY GOOD COMPARABLE DATA. COST AND INCOME A Inis appraisal is made I "as is",	APPROACHES WERE NO APPROACHES WERE NO ations on the basis of a Hypo hetical Condition that the repairs on or deficiency does not requir sumptions as specified in the at t, defined Scope of Work, Sta becified value type), as defined O6/17/2020 d/or Extraordinary Assumptions ich are considered an integral p ort. dendum Photograp tum Flood Add Name: UNRUH TURNER P.O. BOX 515, WEST CHE SUPERVISORY APPRAISER (if appli Company: BENCHMARK A Phone: (215) 938-1300 E-Mail: sr@benchmarkapr. Date of Report (Signature): 07/0 License or Certification #: GAu Designation: CERTIFIED G	T APPLICA thetical Conditi or alterations e alteration or tached addenda atement of As d herein, of th s included in part of the rep h Addenda endum R BURKE & STER, PA 2 R (if required cable) Y L. SALV PPRAISAL PPRAISAL SENERAL A	BLE. on that the improvements have been have been completed,	to ons, ject sal. be			
ATTACHMENTS	SUPPORTED BY GOOD COMPARABLE DATA. COST AND INCOME A Inis appraisal is made is	APPROACHES WERE NO ations on the basis of a Hypo hetical Condition that the repairs on or deficiency does not requir sumptions as specified in the at ty, defined Scope of Work, Sta becified value type), as defined 06/17/2020 d/or Extraordinary Assumptions hich are considered an integral p bort. dendum Photograp turn Photograp turn Flood Add Name: <u>UNRUH TURNER</u> P.O. BOX 515, WEST CHE SUPERVISORY APPRAISER or CO-APPRAISER (if appli Supervisory or Co-Appraiser Name: <u>ANTHOP</u> Company: <u>BENCHMARK A</u> Phone: (215) 938-1300 E-Mail: <u>sr@benchmarkapr.</u> Date of Report (Signature): <u>07/7</u> License or Certification #: <u>GA</u> Designation Date of License or Certific	T APPLICA thetical Conditi or alterations e alteration or tached addenda atement of As d herein, of th s included in bart of the rep th Addenda endum R BURKE & STER, PA 2 R (if required cable) YY L. SALV PPRAISAL PPRAISAL SENERAL A	BLE. on that the improvements have been have been completed,	to			

GPRESIDENTIAL

Copyright© 2007 by a la mode, inc. This form may be reproduced unmodified without written permission, however, a la mode, inc. must be acknowledged and credited. Form GPRES2 - "TOTAL" appraisal software by a la mode, inc. - 1-800-ALAMODE

Assumptions, Limiting Conditions & Scope of Work File No.: 20068124

Property Address:	1252 Meetinghouse Rd		City: Gwynedd		: 19454
	H TURNER BURKE & FREES	Address:	P.O. BOX 515, WEST		. 13434
	TTHEW MCCABE			JITE 100, DOYLESTOWN, PA 1890	1
11 11	F ASSUMPTIONS & LIMITING CONDITION		200 0 02/11/0/10/100		<u>.</u>
	r will not be responsible for matters of a le		e that affect either the pr	operty being appraised or the title to	o it. The
	mes that the title is good and marketable				
on the basis		,	· · , · · · · ,		,
	er responsible ownership.				
	r may have provided a sketch in the appra	aisal repor	t to show approximate d	limensions of the improvements, and	d any such
sketch		-		. ,	
is included only	y to assist the reader of the report in visua	alizing the	property and understar	iding the appraiser's determination of	of its size.
Unless otherwi	ise indicated, a Land Survey was not perfo	ormed.			
- If so indicated	d, the appraiser has examined the availab	le flood m	aps that are provided by	the Federal Emergency Managemer	nt Agency (or
other					
	and has noted in the appraisal report whe				ea. Because
	s not a surveyor, he or she makes no guar				
	r will not give testimony or appear in cour	t because	he or she made an appr	aisal of the property in question, un	less specific
	to do so have been made beforehand.			dates from the state of a second state of the	hlada a sa d
	proach is included in this appraisal, the a	ppraiser n	as estimated the value of	if the land in the cost approach at its	nignest and
best			wate velocitiens of the le	and and improvements must not be a	a a al lua
	provements at their contributory value. T	nese sepa	irate valuations of the la	na ana improvements must not be u	ised in
conjunction	appraisal and are invalid if they are so use	od Uploor	othorwigg apogifically i	indicated the cost approach value is	noton
	appraisal and are invalid if they are so use	ea. omess	otherwise specifically i	ndicated, the cost approach value is	notan
insurance	uld not be used as such.				
	r has noted in the appraisal report any adv	voreo con	ditions (including, but n	ot limited to needed renairs denrec	iation the
presence	Thas noted in the appraisal report any ad-		anions (including, but in		auon, me
	/astes, toxic substances, etc.) observed d	urina the i	nenection of the subject	t property or that he or she became	aware of
during the	asies, toxic substances, etc./ observed u	uning the		r property, or that he of she became	aware or
	h involved in performing the appraisal. U	nless othe	rwise stated in the annr	aisal report the appraiser has no kn	owledge of any
					omeage of any
hidden or unap	parent conditions of the property, or adve	erse envir	onmental conditions (in	cluding, but not limited to, the prese	nce of
hazardous				,	
	ubstances, etc.) that would make the prop	pertv more	or less valuable, and ha	as assumed that there are no such c	onditions and
,			,, , , , , , , , , ,		
makes no guar	antees or warranties, express or implied,	regarding	the condition of the pro	perty. The appraiser will not be resp	onsible for any
_			-		-
such condition	s that do exist or for any engineering or te	esting that	might be required to di	scover whether such conditions exist	st. Because the
	t an expert in the field of environmental h	azards, th	e appraisal report must	not be considered as an environmer	ital assessment
of					
the property.					
	r obtained the information, estimates, and				
	e reliable and believes them to be true and	l correct.	The appraiser does not	assume responsibility for the accura	acy of such
items					
	shed by other parties.				!
	r will not disclose the contents of the app		ort except as provided to	or in the Uniform Standards of Profes	ssional
Appraisal Pract	tice, and any applicable federal, state or lo	ocal laws.	, un altra du altractione	the environment has been divided by	
	sal is indicated as subject to satisfactory of	completio	h, repairs, or alterations,	, the appraiser has based his or her a	appraisai
report	analysian on the assumption that some	ation of th	a improvemente will be	norformed in a workmanlike menne	
	conclusion on the assumption that complete align the angle				
the	's client is the party (or parties) who engage	ge an app	aiser in a specific assig	nment. Any other party acquiring th	is report from
	become a party to the appraiser-client re	lationchin	Any poreone rocoiving	this appraisal report because of dis	closuro
requirements	become a party to the appraiser-chent re	auonsing	Ally persons receiving	this applaisal report because of this	CIUSUIE
	ne appraiser's client do not become intend	led lieere	of this report unless she	cifically identified by the client at th	e time of the
assignment.					
	r's written consent and approval must be	obtained I	pefore this appraisal rep	ort can be conveyed by anyone to th	ne public.
	ising, public relations, news, sales, or by				
	of real property is not a 'home inspection'				
	orms a non-invasive visual inventory that				
apparent. The p					-
of such conditi	ons or defects could adversely affect the	appraiser	s opinion of value. Clier	its with concerns about such potent	ial negative
factors					
are encouraged	d to engage the appropriate type of expert	to investi	gate.		
	Vork is the type and extent of research and				
	sults, given the nature of the appraisal pro				
	rt. Reliance upon this report, regardless o	t now acq	uired, by any party or fo	r any use, other than those specified	in this report
by	is much this of The Onio is a still bus thet is	4		a dilata a suba contrata in altra a suba cata a data a	0
	is prohibited. The Opinion of Value that is				
	e Date, the Date of Report, the Intended Us onditions and/or Extraordinary Assumpti				
	assume no obligation, liability, or accoun				
conclusions.	assume no opilyation, napility, of accoun	ianiiity, dl		is for any unaunonzeu use of uns fe	,poir 01 113
Additional Com	ments (Scope of Work, Extraordinary As	sumptions	. Hypothetical Condition	ns. etc.):	

 Additional Comments (Scope of Work, Extraordinary Assumptions, Hypothetical Conditions, etc.):

 Copyright© 2007 by a la mode, inc. This form may be reproduced unmodified without written permission, however, a la mode, inc. must be acknowledged and credited.

 Form GPRES2AD - "TOTAL" appraisal software by a la mode, inc. - 1-800-ALAMODE
 3/2007

Certifications

Property Address: 1252 Meetinghouse Rd Client: **UNRUH TURNER BURKE & FREES**

File No.: 20068124 City: Gwynedd State: PA Zip Code: 19454 Address: P.O. BOX 515 , WEST CHESTER, PA 19381 200 S CLINTON ST SUITE 100, DOYLESTOWN, PA 18901

Appraiser MATTHEW MCCABE **APPRAISER'S CERTIFICATION**

I certify that, to the best of my knowledge and belief:

- The statements of fact contained in this report are true and correct.

- The credibility of this report, for the stated use by the stated user(s), of the reported analyses, opinions, and conclusions are limited only by the reported assumptions and limiting conditions, and are my personal, impartial, and unbiased professional analyses, opinions, and conclusions.

Address:

- I have no present or prospective interest in the property that is the subject of this report and no personal interest with respect to the parties involved.

- Unless otherwise indicated, I have performed no services, as an appraiser or in any other capacity, regarding the property that is the subject of this report within the three-year period immediately preceding acceptance of this assignment.

- I have no bias with respect to the property that is the subject of this report or to the parties involved with this assignment.

- My engagement in this assignment was not contingent upon developing or reporting predetermined results.

- My compensation for completing this assignment is not contingent upon the development or reporting of a predetermined value or direction in value that favors the cause of the client, the amount of the value opinion, the attainment of a stipulated result, or the occurrence of a subsequent event directly related to the intended use of this appraisal.

- My analyses, opinions, and conclusions were developed, and this report has been prepared, in conformity with the Uniform Standards of Professional Appraisal Practice that were in effect at the time this report was prepared.

- I did not base, either partially or completely, my analysis and/or the opinion of value in the appraisal report on the race, color, religion,

sex, handicap, familial status, or national origin of either the prospective owners or occupants of the subject property, or of the present owners or occupants of the properties in the vicinity of the subject property.

- Unless otherwise indicated, I have made a personal inspection of the property that is the subject of this report.

- Unless otherwise indicated, no one provided significant real property appraisal assistance to the person(s) signing this certification.

Additional Certifications:

DEFINITION OF MARKET VALUE *:

GPIRESIDENTIAL

Market value means the most probable price which a property should bring in a competitive and open market under all conditions requisite to a fair sale, the buyer and seller each acting prudently and knowledgeably, and assuming the price is not affected by undue stimulus. Implicit in this definition is the consummation of a sale as of a specified date and the passing of title from seller to buyer under conditions whereby:

1. Buyer and seller are typically motivated;

2. Both parties are well informed or well advised and acting in what they consider their own best interests;

3. A reasonable time is allowed for exposure in the open market;

4. Payment is made in terms of cash in U.S. dollars or in terms of financial arrangements comparable thereto; and

5. The price represents the normal consideration for the property sold unaffected by special or creative financing or sales concessions granted by anyone associated with the sale.

This definition is from regulations published by federal regulatory agencies pursuant to Title XI of the Financial Institutions Reform, Recovery, and Enforcement Act (FIRREA) of 1989 between July 5, 1990, and August 24, 1990, by the Federal Reserve System (FRS), National Credit Union Administration (NCUA), Federal Deposit Insurance Corporation (FDIC), the Office of Thrift Supervision (OTS), and the Office of Comptroller of the Currency (OCC). This definition is also referenced in regulations jointly published by the OCC, OTS, FRS, and FDIC on June 7, 1994, and in the Interagency Appraisal and Evaluation Guidelines, dated October 27, 1994.

	Client Contact: JOHN FIORILLO	Clien	t Name: UNRUH TURNER BURKE & FREES
	E-Mail: jfiorillo@utbf.com Addres	SS:	P.O. BOX 515 , WEST CHESTER, PA 19381
	APPRAISER		SUPERVISORY APPRAISER (if required)
			or CO-APPRAISER (if applicable)
IURES	MATTA March		Supervisory or
₹	Appraiser Name: MATTHEW MCCAPE as MI (1)		Co-Appraiser Name: ANTHOMY L. SALVITTI, SP., SRA, SRPA
5	Company: BENCHWARK APPRAISAL GROUP, LTD		Company: BENCHMARK APPRAISAL GROUP, LTD
S	Phone: (215) 938-1300 Fax:		Phone: (215) 938-1300 Fax:
	E-Mail: matthew@benchmarkapr.com		E-Mail: sr@benchmarkapr.com
	Date Report Signed: 07/09/2020		Date Report Signed: 07/09/2020
	License or Certification #: LATOO1038 State: PA		License or Certification #: GA000442L State: PA
	Designation:		Designation: CERTIFIED GENERAL APPRAISER
	Expiration Date of License or Certification: 06/30/2021	_	Expiration Date of License or Certification: 06/30/2021
	Inspection of Subject: 🛛 Interior & Exterior 🗌 Exterior Only 🗌 Not	ne	Inspection of Subject: Interior & Exterior Exterior Only X None
	Date of Inspection: 06/17/2020		Date of Inspection:
-	Copyright© 2007 by a la mode, inc. This fo	orm ma	y be reproduced unmodified without written permission, however, a la mode, inc. must be acknowledged and credite

Supplemental	Addendum
--------------	----------

Borrower	N/A			
Property Address	1252 Meetinghouse Rd			
City	Gwynedd	County MONTGOMERY	State PA	Zip Code 19454
Lender/Client	UNRUH TURNER BURKE & FREES			

THIS IS AN "APPRAISAL REPORT", WHICH HAS BEEN PREPARED IN COMPLIANCE WITH THE STANDARDS AND REPORTING REQUIREMENTS SPECIFIED BY THE OFFICE OF THE COMPTROLLER OF THE CURRENCY, OFFICE THRIFT SUPERVISION, AND FDIC. THE REPORT IS ALSO IN COMPLIANCE WITH THE FINANCIAL INSTITUTIONS REFORM, RECOVERY AND ENFORCEMENT ACT OF 1989 (FIRREA), AND CONFORMS TO THE UNIFORM STANDARDS OF PROFESSIONAL APPRAISAL PRACTICE (USPAP) ADOPTED BY THE APPRAISAL STANDARDS BOARD OF THE APPRAISAL FOUNDATION.

<u>EXTENT OF WORK PROVIDED BY ANTHONY L SALVITTI, JR., MAI,</u> <u>SRA, MRICS:</u>

MATTHEW MCCABE, AS INDICATED AS THE APPRAISER ON THIS ASSIGNMENT, HAS ASSISTED ANTHONY L SALVITTI, JR., MAI, SRA, MRICS IN THE PREPARATION OF THIS APPRAISAL REPORT ALONG WITH THE COLLECTION, SELECTION AND ANALYSIS OF THE COMPARABLE SALES UTILIZED WITHIN THE DEVELOPMENT OF THE SALES COMPARISON APPROACH. MATTHEW MCCABE HAS ALSO ASSISTED ANTHONY L SALVITTI, JR., MAI, SRA, MRICS IN ARRIVING AT THE FINAL VALUE ESTIMATE CONCLUDED HEREIN.

SCOPE OF WORK:

AT THE TIME OF OUR OBSERVATION READILY AVAILABLE AREAS OF BOTH THE INTERIOR AND EXTERIOR WERE OBSERVED. FOR THE PURPOSES OF OUR ANALYSIS IT WILL BE ASSUMED THAT ALL UNSEEN AREAS OFFERED SIMILAR OVERALL CONDITION AND DID NOT CONTAIN ANY ADVERSE CONDITIONS WHICH WOULD MATERIALLY IMPACT THE ESTIMATED MARKET VALUE INDICATED HEREIN. WE WILL VIEW THE EXTERIOR OF ALL COMPARABLE SALES UTILIZED WITHIN THE SALES COMPARISON APPROACH. ADDITIONALLY, THE COMPARABLE SALES UTILIZED WERE ALL VERIFIED THROUGH A PARTY TO THE TRANSACTION, WHEN AVAILABLE, OR PUBLIC RECORD.

DEVELOPED AND APPLIED ALL APPLICABLE APPROACHES TO VALUE.

THE SCOPE OF THIS ASSIGNMENT IS SPECIFIC TO THE NEEDS OF UNRUH TURNER BURKE & FREES, THE CLIENT AND ONLY INTENDED USER. ALL OTHER PARTIES THAT CHOOSE TO RELY ON THE APPRAISAL REPORT SHOULD RECOGNIZE THAT THE ASSIGNMENT RESULTS WERE NOT DEVELOPED OR REPORTED IN A MANNER CONSISTENT WITH THE NEEDS OR USES OF PARTIES OTHER THAN THOSE IDENTIFIED BY THE INTENDED USER, UNRUH TURNER BURKE & FREES.

NEIGHBORHOOD:

THE SUBJECT IS LOCATED IN GWYNEDD KNOLL SECTION OF LOWER GWYNEDD TOWNSHIP, MONTGOMERY COUNTY, PENNSYLVANIA. THIS IS AN AREA TYPICALLY COMPRISED OF TWO AND THREE STORY DETACHED PROPERTIES BEING ADEQUATELY MAINTAINED. THE SUBJECT IS LOCATED WITHIN CLOSE PROXIMITY TO MOST RESIDENTIAL AMENITIES, INCLUDING SCHOOLS, SHOPPING, AND TRANSPORTATION.

THERE WERE NO EXTERNAL FACTORS NOTED WHICH WOULD ADVERSELY AFFECT THE CURRENT OR FUTURE MARKETABILITY OR OVERALL MARKET VALUE.

MARKET CONDITIONS:

MLS STATISTICS INDICATE A YEAR OVER YEAR AVERAGE SELLING PRICE INCREASE OF APPROXIMATELY 1.4% FOR RESIDENTIAL PROPERTIES WITHIN LOWER GWYNEDD TOWNSHIP. (DISCUSS YEAR OVER YEAR PRICES, DAYS ON MARKET AND INVENTORY CHANGES)

CURRENT MORTGAGE INTEREST RATES REMAIN AVAILABLE AT HISTORICALLY LOW LEVELS.

<u>STRENGTHS, WEAKNESSES, OPPORTUNITIES AND THREATS (SWOT)</u> STRENGTHS:

• APPEALS TO BOTH THE OWNER/USER AND THE INVESTOR MARKETS.

Borrower	N/A						
Property Address	1252 Meetinghouse Rd						
City	Gwynedd	County 🖊	<i>IONTGOMERY</i>	State	PA	Zip Code	19454
Lender/Client	UNRUH TURNER BURKE & FREES						

WEAKNESSES: NONE

OPPORTUNITIES:

• INCREASING HOUSING AND RENT PRICES IN THE AREA.

THREATS:

• ECONOMIC UNCERTAINTY DUE TO COVID-19 PANDEMIC.

CONCLUSION: IN SUMMARY, THE SUBJECT ENJOYS ADEQUATE EXPOSURE AT THIS LOCATION. THE ACCESSIBILITY OF THE AREA TO A GOOD REGIONAL HIGHWAY NETWORK AND THE VARIETY OF USES IN THE IMMEDIATE AREA ALONG WITH THE NEARBY AMENITIES AND SERVICES LEAD US TO CONCLUDE THAT THIS IS AN ADEQUATE LOCATION FOR THE CURRENT USE.

Supplemental	Addendum
---------------------	----------

Borrower	N/A							
Property Address	1252 Meetinghouse Rd							
City	Gwynedd	County	MONTGOMERY	State	ΡΑ	Zip Code	19454	
Lender/Client	UNRUH TURNER BURKE & FREES							

COVID-19 (Coronavirus) Addendum:

Please note that the research and preparation of this appraisal assignment has occurred during a period where local and national markets are being affected by the COVID-19 (Coronavirus) pandemic. In an attempt to restrict the spread of the virus during this time, state and local governments have enacted multiple restrictions on commerce; including; the promotion of "social distancing", along with the closing of "non-life sustaining" businesses and schools in many areas. Also, many states have enacted "stay-at-home" requirements, banning large public gatherings, and limiting restaurants to "take-out" service only.

These actions have caused a significant decrease in the demand in such industries as retail, travel/hospitality, food service (sit-down restaurants) etc. As a result, many retail businesses have limited or ceased operations, resulting in a spike in unemployment claims in these markets. Furthermore, economic indicators such as Gross Domestic Product (GDP) and stock market performance have currently been negatively affected. As a result, the federal government has taken reactive measures; including, but not limited to; the reduction of the prime lending rates, quantitative easing, and multiple economic stimulus packages.

Based on the information made available over the past several weeks, the effect of this pandemic is anticipated to be temporary in nature; however, the length of the business restrictions and social distancing measures has yet to be determined.

From a real estate perspective, the immediate effects of the COVID-19 pandemic are yet to be fully realized. According to interviews with local market participants, along with information released from industry professionals, the number of new listings and property showings are anticipated to decline in the short-term due to the social distancing measures being taken; however, there has been no evidence supporting any significant sales or rental concessions with the exception of rental deferrals, being made currently as a direct result of this pandemic. Sales contracts which have occurred prior to the shut-down of the State of PA are continuing through to closing with the transaction being funded. New sales contracts are limited due to the Real Estate industry being shut down by Governor order. The exact impact of these conditions on the real estate market cannot yet be quantified.

Most recently, reports are now stating that many states; including Pennsylvania, are beginning to develop and implement plans to ease some of these restrictive measures and allow for business to ease back into normal operation. These factors would have a positive effect on the area's real estate market and provide further support that the COVID-19 pandemic may have a more temporary effect on the current market conditions.

Although the timing to lift the governmental restrictions, and the ultimate effect this situation will have on both sales prices and rental rates are unknown; many leading appraisal organizations; including the Appraisal Institute, have strongly discouraged their members by addressing this concern through the use of an Extraordinary Assumption.

As a result, as the long-term effect (if any) this pandemic poses the subject's real estate market cannot be adequately assessed at this time.; for the purpose of this assignment, it is necessary to acknowledge the existence of this fluid situation. It is suggested that the overall risk it poses to the subject property be analyzed by the Intended User(s) of this report; and all lending decisions should be made utilizing an abundance of caution; on a case-by-case basis during this unprecedented time.

<u>CONCLUSION:</u> BASED ON THE INFORMATION PRESENTED ABOVE IT APPEARS THE SUBJECT'S CURRENT USE IS PERMITTED BY RIGHT. THIS APPRAISAL IS MADE ASSUMING THE SUBJECT CONFORMS TO ALL ZONING AND LOCAL BUILDING CODES.

STATEMENTS REGARDING ZONING COMPLIANCE ARE INTENDED IN THE MOST GENERAL SENSE. ZONING AND BUILDING ORDINANCES VARY SIGNIFICANTLY FROM ONE MUNICIPALITY TO ANOTHER AND ARE APPLIED ON A CASE-BY-CASE BASIS. THE SCOPE OF THIS ASSIGNMENT DOES NOT INCLUDE A DETAILED ANALYSIS OF EVERY CHARACTERISTIC OF THE SUBJECT PROPERTY'S SITE AND IMPROVEMENTS RELATIVE TO CURRENT ZONING AND BUILDING ORDINANCES.

GROSS LIVABLE AREA:

GROSS LIVABLE AREA WAS CALCULATED BASED ON PHYSICAL MEASUREMENTS "TAKEN AT THE TIME OF OUR PHYSICAL OBSERVATION". IT HAS BEEN CHECKED WITH PUBLIC RECORD WHEN AVAILABLE. TO THE BEST OF OUR KNOWLEDGE, THE GROSS LIVABLE AREA HAS BEEN CORRECTLY CALCULATED, HOWEVER NO GUARANTEES OR WARRANTIES ARE MADE OR IMPLIED.

**PLEASE BE ADVISED THAT YOUR APPRAISER HAS NOT HAD FORMAL TRAINING IN IDENTIFYING LATENT DEFECTS OR DETERMINING STRUCTURAL SOUNDNESS. THEREFORE, WE DO NOT MAKE OR IMPLY ANY WARRANTIES AS TO THE STRUCTURAL INTEGRITY OF THE PROPERTY, OR SOUNDNESS OF ANY MAJOR COMPONENTS. IT IS SUGGESTED THAT IF THE CLIENT HAS CONCERNS RELATIVE TO

Borrower	N/A						
Property Address	1252 Meetinghouse Rd						
City	Gwynedd	County	MONTGOMERY	State	PA	Zip Code	19454
Lender/Client	UNRUH TURNER BURKE & FREES						

THESE MATTERS, A PROFESSIONAL BE CONTRACTED TO INSPECT THE PROPERTY AND PROVIDE AN APPROPRIATE REPORT. ALL ITEMS OF DEFERRED MAINTENANCE, IF ANY, WERE NOTED AND CONSIDERED WITHIN THIS REPORT. OUR FINAL VALUE ESTIMATE IS PREDICATED UPON SUBJECT PROPERTY NOT BEING NEGATIVELY AFFECTED.**

APPRAISER'S CERTIFICATION OF THIS REPORT STATES THAT THE APPRAISER HAS PERFORMED A "COMPLETE VISUAL INSPECTION" OF THE PROPERTY. THIS "COMPLETE VISUAL INSPECTION" WAS PERFORMED WITHIN THE CONTEXT OF THE INTENDED USE AND FOR THE INTENDED USER, UNRUH TURNER BURKE & FREES THEREFORE, THE APPRAISER'S VIEWING OF THE PROPERTY IS FOR VALUATION PURPOSES ONLY AND IS STRICTLY FOR THE FOLLOWING INTENDED USE: ASSISTING THE CLIENT, UNRUH TURNER BURKE & FREES, IN ESTIMATING MARKET VALUE OF THE SUBJECT PROPERTY.

***INFESTATION COMMENTS:**

YOUR APPRAISER HAS MADE A VISUAL INSPECTION OF THE EXTERIOR OF BASEMENT CEILING JOISTS, DOOR JAMS, WINDOWSILLS, ETC. FROM OUR EXTERIOR INSPECTION, IT DOES NOT APPEAR THAT THE SUBJECT SUFFERS FROM TERMITE INFESTATION. HOWEVER, IT SHOULD BE NOTED THAT YOUR APPRAISER HAS HAD NO FORMAL TRAINING RELATIVE TO THE DETERMINATION OF INFESTATION. IT IS SUGGESTED THAT, IF THE CLIENT HAS CONCERNS RELATIVE TO THESE MATTERS, A PROFESSIONAL BE CONTRACTED TO INSPECT THE PROPERTY AND PROVIDE AN APPROPRIATE REPORT.

OUR PHYSICAL INSPECTION DID NOT REVEAL ANY APPARENT MOLD CONDITIONS. HOWEVER, YOUR APPRAISER HAS HAD NO FORMAL TRAINING RELATIVE TO DETERMINATION OF ADVERSE MOLD CONDITIONS. IT IS SUGGESTED THAT IF THE CLIENT HAS CONCERNS RELATIVE TO THESE MATTERS, THAT A PROFESSIONAL BE CONTRACTED TO INSPECT THE PROPERTY AND PROVIDE AN APPROPRIATE REPORT.

THE APPRAISER IS NOT AN EXPERT IN OTHER FIELDS SUCH AS BUT NOT LIMITED TO HOME INSPECTION, BUILDING CONSTRUCTION, PEST CONTROL, OR STRUCTURAL ENGINEERING. AN APPRAISAL IS NOT A SUBSTITUTE FOR A HOME INSPECTION OR AN INSPECTION BY A QUALIFIED EXPERT IN DETERMINING ISSUES SUCH AS BUT NOT LIMITED TO FOUNDATION SETTLEMENT OR STABILITY, MOISTURE PROBLEMS, WOOD DESTROYING (OR OTHER) INSECTS, RODENTS, OR PESTS. THE CLIENT IS ENCOURAGED TO EMPLOY THE SERVICES OF APPROPRIATE EXPERTS TO ADDRESS ANY AREAS OF CONCERN.

THE APPRAISER'S VIEWING OF THE PROPERTY WAS LIMITED TO WHAT WAS READILY OBSERVABLE WITHOUT MOVING FURNITURE, FLOOR COVERINGS, OR PERSONAL PROPERTY. UNLESS OTHERWISE STATED, THE APPRAISER DID NOT VIEW ATTICS, CRAWLSPACES, ROOFS, OR ANY OTHER AREA THAT WOULD INVOLVE THE USE OF LADDERS OR SPECIAL EQUIPMENT.

THE APPRAISER'S VIEWING OF THE PROPERTY WAS LIMITED TO SURFACE AREAS ONLY AND CAN OFTEN BE COMPROMISED BY LANDSCAPING, PLACEMENT OF PERSONAL PROPERTY, OR EVEN WEATHER CONDITIONS. MOST IMPORTANTLY, THE APPRAISER'S VIEWING OF THE PROPERTY IS FAR DIFFERENT FROM AND MUCH LESS INTENSIVE THAN THE TYPE OF INSPECTIONS PERFORMED TO DISCOVER PROPERTY DEFECTS.

ATTICS AND CRAWLSPACES ARE NOT PART OF THE APPRAISER'S COMPLETE VISUAL INSPECTION. CONSEQUENTLY, THE APPRAISAL DOES NOT ADDRESS QUALITY OR CONDITION ISSUES RELATED TO ATTIC OR CRAWLSPACE AREAS.

ADVERSE ENVIRONMENTAL CONDITIONS COMMENTS:

THERE WERE NO APPARENT ADVERSE ENVIRONMENTAL CONDITIONS OBSERVED AT THE TIME OF INSPECTION. HOWEVER, IT SHOULD BE NOTED THAT YOUR APPRAISER HAS HAD NO FORMAL TRAINING RELATIVE TO THE DETERMINATION OF ENVIRONMENTAL CONDITIONS, AND IT IS SUGGESTED THAT, IF THE CLIENT HAS CONCERNS RELATIVE TO THESE MATTERS, A PROFESSIONAL BE CONTRACTED TO INSPECT THE PROPERTY AND PROVIDE AN APPROPRIATE REPORT.

Supplemental	Addendum
---------------------	----------

Borrower	N/A			
Property Address	1252 Meetinghouse Rd			
City	Gwynedd	County MONTGOMERY	State PA	Zip Code 19454
Lender/Client	UNRUH TURNER BURKE & FREES			

SUMMARY OF SALES COMPARISON APPROACH (CONT'D):

ADJUSTMENTS WERE MADE TO THE SALES TO REFLECT THE DIFFERENCE IN BATH COUNT ASSOCIATED WITH EACH SALE.

THE SALES VARIED IN GROSS LIVABLE AREA WHEN COMPARED TO THE SUBJECT, WARRANTING APPROPRIATE ADJUSTMENTS. ADJUSTMENTS MADE TO THIS CATEGORY ARE BASED ON A MARKET INDICATED \$50+- PER SQUARE FOOT.

THE DEMAND FOR RESIDENTIAL HOUSING HAS MOVED CLOSER TO EQUILIBRIUM. TIME PARAMETERS WERE EXPANDED IN ORDER TO PROVIDE THE BEST COMPARABLES AS OF THE DATE OF INSPECTION. NO TIME ADJUSTMENTS WERE WARRANTED DUE TO THE STABILITY IN AREA PROPERTY VALUES. ALTHOUGH THERE WAS AN INCREASE IN PROPERTY VALUES ON A YEAR OVER YEAR BASIS IN THE SUBJECTS MARKET AREA, NO TIME ADJUSTMENT WAS WARRANTED AS IT WOULD BE A MINIMAL INCREASE ON A MONTHLY BASIS.

THE COMPARABLES WERE ADJUSTED ON A DEPRECIATED AMOUNT OF \$50,000+- PER ACRE.

THE PREDOMINANT VALUE OF THE NEIGHBORHOOD IS INDICATIVE OF A DIFFERENT STYLE HOME THAN THE SUBJECT PROPERTY. THIS CONDITION DOES NOT AFFECT THE FUTURE MARKETABILITY OF THE SUBJECT PROPERTY.

REMAINING ADJUSTMENTS WERE MADE BASED ON THE MARKET'S REACTION TO THE INDICATED DIFFERENCES IN AMENITIES.

AFTER ADJUSTMENTS, THE SALES INDICATED A VALUE RANGE FROM \$1,975,000 TO \$2,202,000 WITH EACH SALE BEING GIVEN EQUAL WEIGHT. THE ESTIMATED VALUE IS A POINT ESTIMATE WITHIN THE RANGE OF ADJUSTED VALUES, AND CONSIDERS THE LOCATIONAL FEATURES AND AMENITIES OFFERED BY THE SUBJECT.

AS NOTED ABOVE, AN ATTEMPT WAS MADE TO COMPARE THE SUBJECT PROPERTY WITH THE MOST COMPARABLE SALES AVAILABLE. AS NOTED ABOVE, THE SUBJECT IS A UNIQUE PROPERTY GIVEN IT'S WIDE RANGE OF IMPROVEMENTS AND FEATURES. THE SALES THAT WERE SELECTED REPRESENTED THE BEST AVAILABLE INFORMATION AS OF TIME OF VALUATION, THEY WERE THE MOST COMPARABLE SALES OF ALL SALES REVIEWED, AND AFTER ADJUSTMENTS, EACH WAS CONSIDERED SUPPORTIVE OF OUR FINAL VALUE ESTIMATE.

ANALYSIS OF PRIOR SALE OR TRANSFER HISTORY OF THE SUBJECT PROPERTY AND COMPARABLE SALES:

THE SUBJECT HAS NOT TRANSFERRED WITHIN THE LAST 3 YEARS. NONE OF THE COMPARABLES HAS TRANSFERRED WITHIN THE LAST YEAR.

EXPOSURE TIME :

BASED ON OUR REVIEW OF MLS/TREND STATISTICS FOR THE SUBJECT'S MARKETPLACE, A REASONABLE EXPOSURE TIME FOR THE SUBJECT PROPERTY AT THE VALUE CONCLUDED WITHIN THIS REPORT WOULD HAVE BEEN APPROXIMATELY 1 TO 6 MONTHS. THIS ASSUMES AN ACTIVE AND PROFESSIONAL MARKETING PLAN WOULD HAVE BEEN EMPLOYED BY THE CURRENT OWNER.

DESCRIPTION OF ASSISTANCE PROVIDED BY MATTHEW MCCABE:

MATTHEW MCCABE, UNDER THE DIRECT SUPERVISION OF THE APPRAISER, ANTHONY L. SALVITTI SR., SRA, CREA, ASSISTED, BUT NOT LIMITED TO IN PREPARATION OF THIS APPRAISAL ASSIGNMENT AND REPORT, AND THIS ASSISTANCE INCLUDED THE FOLLOWING: PHYSICAL OBSERVATION OF THE INTERIOR AND EXTERIOR OF THE SUBJECT PROPERTY, INCLUDING PHOTOGRAPHS, MEASUREMENTS, AND PHYSICAL DESCRIPTIONS; RESEARCH OF PROPERTY IDENTIFICATION, INCLUDING PUBLIC RECORD INFORMATION; ANALYSIS OF HIGHEST AND BEST USE, NEIGHBORHOOD IDENTIFICATION, AND MARKET IDENTIFICATION AND CONDITIONS; SELECTION OF COMPARABLE SALES; RESEARCH OF DATA UTILIZED WITHIN THE SALES COMPARISON APPROACH.

<u>COMMENTS AND CONDITIONS OF THE APPRAISAL:</u>

FINAL VALUE ESTIMATE IS PREDICATED ON MARKET CONDITIONS AS OF EFFECTIVE DATE OF THE APPRAISAL, WHICH IS THE INSPECTION DATE 06/17/2020. IT SHOULD BE UNDERSTOOD THAT CURRENT MARKET AND ECONOMIC CONDITIONS, WHICH EXIST AS OF THE EFFECTIVE DATE OF THE APPRAISAL, MAY NOT PREDICT FUTURE MARKET EXPECTATIONS.

Supplemental Addendum

File No. 20068124

Borrower	N/A			
Property Address	1252 Meetinghouse Rd			
City	Gwynedd	County MONTGOMERY	State PA	Zip Code 19454
Lender/Client	UNRUH TURNER BURKE & FREES			

THIS APPRAISAL REPORT IS PREPARED FOR THE SOLE AND EXCLUSIVE USE OF THE CLIENT, UNRUH TURNER BURKE & FREES, TO ASSIST WITH PROPERTY VALUATION. THE APPRAISER IS NOT A HOME INSPECTOR. THIS REPORT SHOULD NOT TO BE RELIED UPON TO DISCLOSE ANY CONDITIONS PRESENT IN THE SUBJECT PROPERTY. THE APPRAISAL REPORT DOES NOT GUARANTEE THAT THE PROPERTY IS FREE OF DEFECTS. A PROFESSIONAL HOME INSPECTION IS RECOMMENDED.

Supplemental	Addendum
---------------------	----------

File No. 20068124

Borrower	N/A						
Property Address	1252 Meetinghouse Rd						
City	Gwynedd	County	MONTGOMERY	State	PA	Zip Code	19454
Lender/Client	UNRUH TURNER BURKE & FREES						

ADDITIONAL CERTIFICATION OF VALUE ESTIMATE

I CERTIFY THAT, TO THE BEST OF MY KNOWLEDGE AND BELIEF:

THE STATEMENTS OF FACT CONTAINED IN THIS REPORT ARE TRUE AND CORRECT.

THE REPORTED ANALYSES, OPINIONS, AND CONCLUSIONS ARE LIMITED ONLY BY THE REPORTED ASSUMPTIONS AND LIMITING CONDITIONS, AND ARE MY PERSONAL, IMPARTIAL, AND UNBIASED PROFESSIONAL ANALYSES, OPINIONS, AND CONCLUSIONS.

I HAVE NO PRESENT OR PROSPECTIVE INTEREST IN THE PROPERTY THAT IS THE SUBJECT OF THIS REPORT, AND NO PERSONAL INTEREST WITH RESPECT TO THE PARTIES INVOLVED.

I HAVE NO BIAS WITH RESPECT TO THE PROPERTY THAT IS THE SUBJECT OF THIS REPORT OR THE PARTIES INVOLVED WITH THIS ASSIGNMENT.

MY ENGAGEMENT IN THIS ASSIGNMENT WAS NOT CONTINGENT UPON DEVELOPING OR **REPORTING PREDETERMINED RESULTS.**

MY COMPENSATION FOR COMPLETING THIS ASSIGNMENT IS NOT CONTINGENT UPON THE DEVELOPMENT OR REPORTING OF A PREDETERMINED VALUE OR DIRECTION IN VALUE THAT FAVORS THE CAUSE OF THE CLIENT, THE AMOUNT OF THE VALUE OPINION, THE ATTAINMENT OF A STIPULATED RESULT, OR THE OCCURRENCE OF A SUBSEQUENT EVENT DIRECTLY RELATED TO THE INTENDED USE OF THIS APPRAISAL.

MY ANALYSES, OPINIONS, AND CONCLUSIONS WERE DEVELOPED, AND THIS REPORT HAS BEEN PREPARED, IN CONFORMITY WITH THE UNIFORM STANDARDS OF PROFESSIONAL APPRAISAL PRACTICE.

- "I HAVE READ, UNDERSTOOD, AND SATISFIED THE COMPETENCY PROVISION OF THE USPAP".
- I, ANTHONY L. SALVITTI, SR., SRA, SRPA, HAVE NOT MADE A PERSONAL INSPECTION OF THE PROPERTY THAT IS THE SUBJECT OF THIS REPORT.
- I, ANTHONY L. SALVITTI, JR., MAI, SRA, MRICS, HAVE MADE A PERSONAL EXTERIOR INSPECTION OF THE PROPERTY THAT IS THE SUBJECT OF THIS REPORT.

BENCHMARK APPRAISAL GROUP, LTD HAS NOT PERFORMED SERVICES, AS AN APPRAISER OR ANY OTHER CAPACITY, REGARDING THE PROPERTY THAT IS THE SUBJECT OF THIS REPORT WITHIN THE THREE-YEAR PERIOD IMMEDIATELY PRECEDING THE ACCEPTANCE OF THIS ASSIGNMENT.

THE MARKET VALUE OF THE SUBJECT PROPERTY, IN ACCORDANCE WITH THE PRECEDING, WAS:

<u>\$2,100,000.</u>

ANTHONY L. SALVITTI, JR., MAI, MRICS, SRA ANTHONY L. SALVITTI, SR., SRA, SRPA

BUILDING SKETCH

Borrower	N/A						
Property Address	1252 Meetinghouse Rd						
City	Gwynedd	County	MONTGOMERY	State	ΡΑ	Zip Code	19454
Lender/Client	UNRUH TURNER BURKE & FREES						



140

400

511

Click on an item to display it independently.

7

A7 - 18 FrOvn

AB- 11/11 OFF OFF

8 48-11 OFP

Dwelling

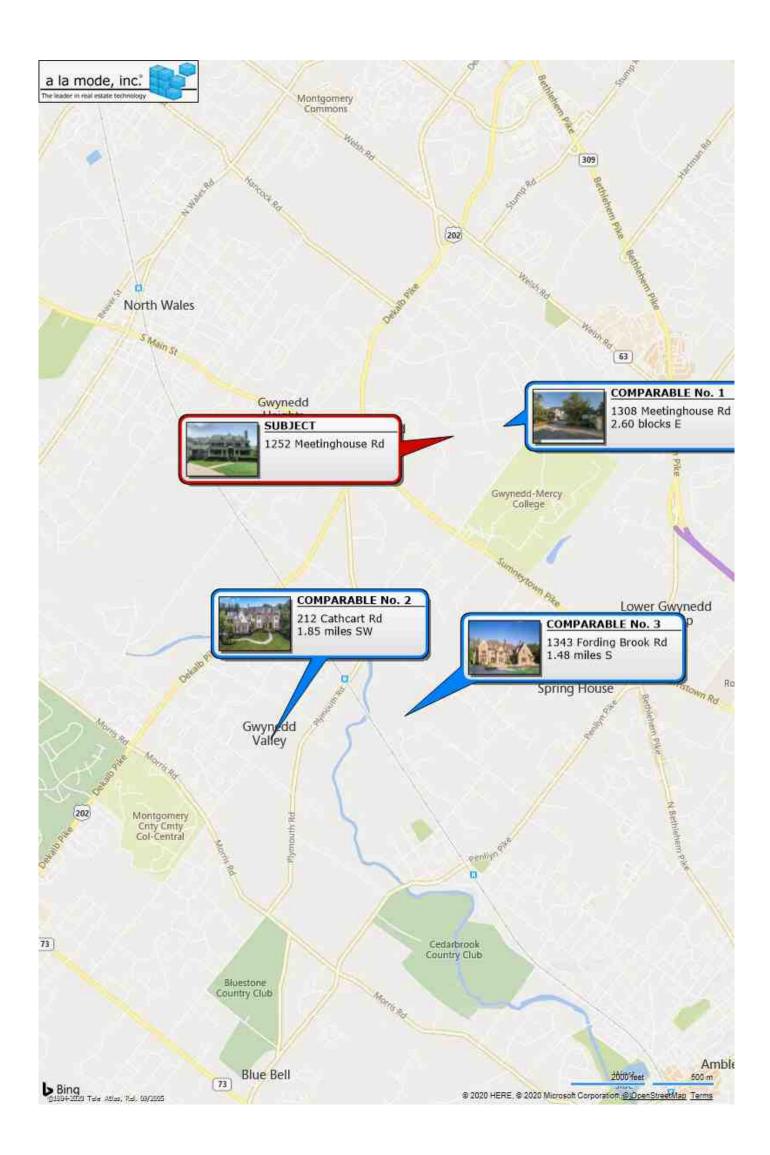
Dwelling

Dwelling

PARID: 390002711004

Location Map

Borrower	N/A							
Property Address	1252 Meetinghouse Rd							
City	Gwynedd	County	MONTGOMERY	State	ΡΑ	Zip Code	19454	
Lender/Client	UNRUH TURNER BURKE & FREES							



Subject Photo Page

Borrower	N/A						
Property Address	1252 Meetinghouse Rd						
City	Gwynedd	County	MONTGOMERY	State	PA	Zip Code	19454
Lender/Client	UNRUH TURNER BURKE & FREES						



Subject	Front
---------	-------

-						
1252 Meetinghouse Rd						
Sales Price	N/A					
Gross Living Area	8,477					
Total Rooms	14					
Total Bedrooms	6					
Total Bathrooms	4.2					
Location	AVERAGE					
View	AVERAGE					
Site	4.81 ac					
Quality	AVERAGE					
Age	8					





Subject Street

Interior Photos

Borrower	N/A
Property Address	1252 Meetinghouse Rd
City	Gwynedd
Lender/Client	UNRUH TURNER BURKE & FREES

County MONTGOMERY





GARAGES

GARAGES

I/G POOL



COV PATIO

GENERATOR

CARPORT



INTERIOR







UNFINISHED BASEMENT



UNFINISHED BASEMENT



UTILITY Form PICINT15 - "TOTAL" appraisal software by a la mode, inc. - 1-800-ALAMODE



UNFINISHED BASEMENT

Interior Photos

Borrower	N/A
Property Address	1252 Meetinghouse Rd
City	Gwynedd
Lender/Client	UNRUH TURNER BURKE & FREES

County MONTGOMERY



INTERIOR

INTERIOR

COV PATIO



INTERIOR

INTERIOR

INTERIOR



INTERIOR

INTERIOR

INTERIOR



INTERIOR

INTERIOR

INTERIOR



INTERIOR





INTERIOR

INTERIOR Form PICINT15 - "TOTAL" appraisal software by a la mode, inc. - 1-800-ALAMODE

Comparable Photo Page

Borrower	N/A						
Property Address	1252 Meetinghouse Rd						
City	Gwynedd	County	MONTGOMERY	State	PA	Zip Code	19454
Lender/Client	UNRUH TURNER BURKE & FREES						



Comparable 1

1308 Meetinghouse Rd						
Prox. to Subject	2.60 blocks E					
Sale Price	2,000,000					
Gross Living Area	10,274					
Total Rooms	16					
Total Bedrooms	4					
Total Bathrooms	5.2					
Location	AVERAGE					
View	RESIDENTIAL/AV					
Site	3.4 ac					
Quality	AVERAGE					
Age	13					



Comparable 2

212 Cathcart Rd	
Prox. to Subject	1.85 miles SW
Sale Price	1,872,500
Gross Living Area	7,486
Total Rooms	12
Total Bedrooms	5
Total Bathrooms	5.2
Location	AVERAGE
View	RESIDENTIAL/AV
Site	1.18 ac
Quality	AVERAGE
Age	13



Comparable 3

1343 Fording Brook Rd							
Prox. to Subject	1.48 miles S						
Sale Price	2,300,000						
Gross Living Area	9,741						
Total Rooms	15						
Total Bedrooms	6						
Total Bathrooms	6.2						
Location	AVERAGE						
View	RESIDENTIAL/AV						
Site	2.76 ac						
Quality	AVERAGE						
Age	16						

Appraiser Independence Certification

I do hereby certify, I have followed the appraiser independence safeguards in compliance with Appraisal Independence and any applicable state laws I may be required to comply with. This includes but is not limited to the following:

- I am currently licensed and/or certified by the state in which the property to be appraised is located My license is the appropriate license for the appraisal assignment(s) and is reflected on the appraisal report.
- I certify that there have been no sanctions against me for any reason that would impair my ability to perform appraisals pursuant to the required guidelines.

I assert that no employee, director, officer, or agent of <u>UNRUH TURNER BURKE & FREES</u>, or any other third party acting as joint venture partner, independent contractor, appraisal management company, or partner on behalf of <u>UNRUH TURNER BURKE & FREES</u>, influenced, or attempted to influence the development, reporting, result, or review of my appraisal through coercion, extortion, collusion, compensation, inducement, intimidation, bribery, or in any other manner.

I further assert that ______UNRUH TURNER BURKE & FREES _____ has never participated in any of the following prohibited behavior in our business relationship:


- 1) Withholding or threatening to withhold timely payment or partial payment for an appraisal report;
- 2) Withholding or threatening to withhold future business with me, or demoting or terminating or threatening to demote or terminate me;
- Expressly or impliedly promising future business, promotions, or increased compensation for myself;
- Conditioning the ordering of my appraisal report or the payment of my appraisal fee or salary or bonus on the opinion, conclusion, or valuation to be reached, or on a preliminary value estimate requested from me;
- 5) Requesting that I provide an estimated, predetermined, or desired valuation in an appraisal report prior to the completion of the appraisal report, or requesting that I provide estimated values or comparable sales at any time prior to my completion of an appraisal report;
- 6) Provided me an anticipated, estimated, encouraged, or desired value for a subject property or a proposed or target amount to be loaned to the borrower, except that a copy of the sales contract for purchase transactions may be provided;
- 7) Provided to me, or my appraisal company, or any entity or person related to me as appraiser, appraisal company, stock or other financial or non-financial benefits;
- 8) Any other act or practice that impairs or attempts to impair my independence, objectivity, or impartiality or violates law or regulation, including, but not limited to, the Truth in Lending Act (TILA) and Regulation Z, or the USPAP.

APPRAISER:		SUPERVISORY or CO-APPRAISER.				
		CXT/2/11				
MATTA PAR	111	JAMAN I)				
Signature	(ale	Signature				
07/09/2020	0.110	07/09/2020				
Date		Date				
MATTHEW MCCABE		ANTHONY L. SALVITTI, SR., SRA, SRPA				
Appraiser's Name		Appraiser's Name				
		CERTIFIED GENERAL APPRAISER				
State Title or Designation		State Title or Designation				
LAT001038		GA000442L				
State License or Certification #		State License or Certification #				
06/30/2021	PA	06/30/2021	PA			
Expiration Date of License or Certification	State	Expiration Date of License or Certification	State			
1252 Montinghouse Pd Cummodd PA 10454						
<u>1252 Meetinghouse Rd, Gwynedd, PA 19454</u>						
Address of Property Appraised						

1

License

Borrower	N/A						
Property Address	1252 Meetinghouse Rd						
City	Gwynedd	County	MONTGOMERY	State	PA	Zip Code	19454
Lender/Client	UNRUH TURNER BURKE & FREES						



License

Borrower	N/A						
Property Address	1252 Meetinghouse Rd						
City	Gwynedd	County	MONTGOMERY	State	ΡΑ	Zip Code	19454
Lender/Client	UNRUH TURNER BURKE & FREES						



CHECK LIST

Borrower	N/A							
Property Address	1252 Meetinghouse Rd							
City	Gwynedd	County	MONTGOMERY	State	PA	Zip Code	19454	
Lender/Client	UNRUH TURNER BURKE & FREES							

PENNSYLVANIA STATE BOARD OF CERTIFIED REAL ESTATE APPRAISERS REQUIRED CHECKLIST FOR LICENSED APPRAISER TRAINEE

THE BOARD REQUIRES THIS CHECKLIST BE USED WHEN A LICENSED APPRAISER TRAINEE IS UTILIZED IN THE PERFORMANCE OF AN APPRAISAL. THIS CHECKLIST MUST BE SIGNED BY THE CERTIFIED APPRAISER AND MADE PART OF THE APPRAISAL REPORT THAT IS SUBMITTED TO THE CLIENT AND RETAINED IN THE APPRAISAL WORKFILE.

BY COMPLETING THIS CHECKLIST AND MAKING IT PART OF THE APPRAISAL REPORT SUBMITTED TO THE CLIENT, THE TRAINEE AND SUPERVISORY APPRAISER HAVE MET APPLICABLE USPAP REQUIREMENTS FOR ACKLOWLEDGMENT AND DISCLOSURE OF SIGNIFICANT REAL PROPERTY APPRAISAL ASSISTANCE.

THE BOARD CANNOT GRANT EXPERIENCE HOURS FOR APPRAISAL ASSIGNMENTS IN WHICH THE LICENSED APPRAISER. TRAINEE IS NOT PROPERTY ACKNOWLEDGED IN THE REPORT.

SUBJECT PROPERTY ADDRESS: 1252 Meetinghouse Rd, Gwynedd, Pa 19454

The licensed appraiser trainee to the certified real estate appraiser has contributed significant real property appraisal assistance in this appraisal assignment. Specifically, the licensed appraiser trainee:

Yes	No	N/A	
<u> </u>	_		Assisted in the preparation of the workfile with all forms and general information for the appraisal.
X			Assisted in determining the scope of work of the appraisal.
<u> </u>			Assisted in gathering and entering data as follows: tax assessment information and map, flood hazard information and map, zoning information and map, location map and similar information.
<u> </u>	=	-	Inspected the subject property. If yes, accompanied by supervisor? <u>no</u> (yes/no) Type of inspection (check one): <u>x</u> interior exterior
x			Assisted in analyzing the highest and best use of the subject property.
			Assisted in gathering information for comparable land sales data, verified and analyzed the comparable land sales data.
	_	×	Assisted in gathering data for the cost approach, including estimates of cost new and accrued depreciation.
-	-	<u></u>	Assisted in data and analysis for the income approach, including estimates of market rent, vacancy/expense analysis, and development of GRM or capitalization rate.
x	_	_	Assisted in gathering and verifying comparable sales data, and analysis of the comparable sales.
			Assisted in the exterior inspection of the sales, rentals, land and/or other comparables.
x	_		Assisted in sketch drawing.
X			Assisted in entering subject and comparable data on the form and in the comment areas.
x	_	_	Assisted in reconciliation and final opinion of value for the subject property.
	=	_	Assisted in the final review of this report. Other

Matthe M'Cabe

SIGNATURE OF THE APPRAISER TRAINEE PRINT/TYPE NAME: <u>Matthew McCabe</u>

The supervising certified real estate appraiser certifies that the named individual did assist with the items checked above, and also certifies that he/she reviewed all work done by the trainee. The supervising appraiser further certifies that the person signing this report as trainee understands the concepts and processes associated with the appraisal process.

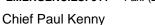
Alt 1

SIGNATURE OF SUPERVISING CERTIFIED REAL ESTATE APPRAISER:



LOWER GWYNEDD TOWNSHIP POLICE DEPARTMENT

1130 N Bethlehem Pk • P.O. Box 625 • Spring House • PA • 19477-0625 Office: (215) 646-5303 **EMERGENCIES: 911** Fax: (215) 646-8096





Memo

To: Township Manager Mimi Gleason

From: Chief Paul Kenny

Date: April 20, 2023

Re: 2023 Vehicle Purchase

Recommended action: Approve the purchase and upfitting of two new Chevrolet Tahoes for marked patrol.

As we have previously discussed and budgeted for, I am respectfully requesting approval to purchase two new vehicles for the police fleet. The vehicles would be additional vehicles to accommodate our larger patrol staff and repair down time for some of our current vehicles. The vehicles I am requesting are:

A. (2) Chevrolet Tahoe's to be marked patrol vehicles.

- 1. Vehicle \$47,000 * 2 = \$94,000
- 2. Vehicle Upfitting Equipment Purchase and Installation \$20,000 * 2 = \$40,000
- 3. In Car Vehicle Camera = \$5,605 * 2 = \$11,210
- 4. In Car Tablet and Printer = \$6,500 * 2 = \$13,000
- 5. APX6500 Radio = \$5,750 * 2 = \$11,500

Total Price = **\$169,710**

The vehicles and upfitting are all purchases through Costars.

Finance Memorandum						
Date:	April 13, 2023					
То:	Mimi Gleason. Township Manager/Secretary/Treasurer					
From:	Finance Department					

Closing of two CD Accounts both held at Synovus Bank

Re:

Recommend action: To approve the Corporate Authorization Resolution authorizing the signatories for Synovus Bank

The Township currently holds two 10-year CD's which will mature this spring. As these two CD's come due, we recommend that they be redeemed and the proceeds, plus accumulated interest, be deposited in the Township's General Fund PLGIT Prime account.

To accomplish this action, a new Corporate Banking Resolution must be approved by the Board updating the authorized signers. The existing Corporate Bank Resolution on file at our CD Broker lists individuals who are no longer serving the Township. The Finance Department added the Manager (as Treasurer) and Assistant Manager (as Assistant Treasurer) and two Board members as authorized signers, as was on the original signature form for this bank.

CORPORATE AUTHORIZATION RESOLUTION

By: Lower Gwynedd Township 1130 N. Bethlehem Pike - PO BOX 625 Spring House. PA 19477

Referred to in this document as "Financial Institution"

Mimi Glosson

Referred to in this document as "Corporation"

I, Mimi Gleaso	on	, cert	ify that I a	m Secretary (clerk) of the above	named corporation organi	zed under the laws o		
Pennsylvania	1	, Federal Emp	loyer I.D. I	Number 23-6000395	, engaged in business un	der the trade name o		
Lower Gwyne	dd T	ownship		, and that the resolutions on this	document are a correct c	opy of the resolution		
adopted at a mee	eting c	f the Board of Directors of the Corpora	ation duly	and properly called and held on 🤳	April 25, 2023	(date)		
These resolutions	appe	ar in the minutes of this meeting and h	ave not be	en rescinded or modified.				
AGENTS Any Ag	gent li	sted below, subject to any written limi	tations, is	authorized to exercise the powers	s granted as indicated bel	ow:		
	Na	me and Title or Position		Signature		nile Signature (if used)		
A. Mimi Gleas	son,	Secretary/Treasurer	x		X			
B. Jamie Wor	man	, Asst. Secretary/Asst. Treasu	rer x	······	X			
_{C.} Danielle A.	Duc	kett, Chair	X		X			
D. Michael Tw	versl	ky, Vice Chair	X	·	x			
E			x		X			
F.			x		х			
D, E, and/or F		cription of Power Exercise all of the powers listed in thi	s resolutio	n.		Indicate number of signatures required		
А,В	_ (2)		1					
	_ (3)	Endorse checks and orders for the payment of money or otherwise withdraw or transfer funds on deposit with this Financial Institution.						
	_ (4)	Borrow money on behalf and in the name of the Corporation, sign, execute and deliver promissory notes or other evidences of indebtedness.						
	_ (5)	Endorse, assign, transfer, mortgage o bonds, real estate or other property n security for sums borrowed, and to d received, negotiated or discounted an notice of non-payment.	ow owned iscount the	l or hereafter owned or acquired t same, unconditionally guarantee	by the Corporation as payment of all bills			
	_ (6)	Enter into a written lease for the purp Deposit Box in this Financial Institutio		ting, maintaining, accessing and t	erminating a Safe			
A,B	(7)	Other Close any deposit or sh	are acco	ounts in the name of the C	orporation	1		

LIMITATIONS ON POWERS The following are the Corporation's express limitations on the powers granted under this resolution.

EFFECT ON PREVIOUS RESOLUTIONS This resolution supersedes resolution dated ______. If not completed, all resolutions remain in effect.

CERTIFICATION OF AUTHORITY I further certify that the Board of Directors of the Corporation has, and at the time of adoption of this resolution had, full power and lawful authority to adopt the resolutions on page 2 and to confer the powers granted above to the persons named who have full power and lawful authority to exercise the same. (Apply seal below where appropriate.)

If checked, the Corporation is a non-profit corporation.

In Witness Whereof, I have subscribed my name to this document and affixed the seal of the Corporation on April 25, 2023 (date).

Attest by One Other Officer

RESOLUTIONS

The Corporation named on this resolution resolves that,

- (1) The Financial Institution is designated as a depository for the funds of the Corporation and to provide other financial accommodations indicated in this resolution.
- (2) This resolution shall continue to have effect until express written notice of its rescission or modification has been received and recorded by the Financial Institution. Any and all prior resolutions adopted by the Board of Directors of the Corporation and certified to the Financial Institution as governing the operation of this corporation's account(s), are in full force and effect, until the Financial Institution receives and acknowledges an express written notice of its revocation, modification or replacement. Any revocation, modification or replacement of a resolution must be accompanied by documentation, satisfactory to the Financial Institution, establishing the authority for the changes.
- (3) The signature of an Agent on this resolution is conclusive evidence of their authority to act on behalf of the Corporation. Any Agent, so long as they act in a representative capacity as an Agent of the Corporation, is authorized to make any and all other contracts, agreements, stipulations and orders which they may deem advisable for the effective exercise of the powers indicated on page one, from time to time with the Financial Institution, subject to any restrictions on this resolution or otherwise agreed to in writing.
- (4) All transactions, if any, with respect to any deposits, withdrawals, rediscounts and borrowings by or on behalf of the Corporation with the Financial Institution prior to the adoption of this resolution are hereby ratified, approved and confirmed.
- (5) The Corporation agrees to the terms and conditions of any account agreement, properly opened by any Agent of the Corporation. The Corporation authorizes the Financial Institution, at any time, to charge the Corporation for all checks, drafts, or other orders, for the payment of money, that are drawn on the Financial Institution, so long as they contain the required number of signatures for this purpose.
- (6) The Corporation acknowledges and agrees that the Financial Institution may furnish at its discretion automated access devices to Agents of the Corporation to facilitate those powers authorized by this resolution or other resolutions in effect at the time of issuance. The term "automated access device" includes, but is not limited to, credit cards, automated teller machines (ATM), and debit cards.
- (7) The Corporation acknowledges and agrees that the Financial Institution may rely on alternative signature and verification codes issued to or obtained from the Agent named on this resolution. The term "alternative signature and verification codes" includes, but is not limited to, facsimile signatures on file with the Financial Institution, personal identification numbers (PIN), and digital signatures. If a facsimile signature specimen has been provided on this resolution, (or that are filed separately by the Corporation with the Financial Institution from time to time) the Financial Institution is authorized to treat the facsimile signature as the signature of the Agent(s) regardless of by whom or by what means the facsimile signature may have been affixed so long as it resembles the facsimile signature and to request issuance of a certificate listing the corresponding public key. The Financial Institution shall have no responsibility or liability for unauthorized use of alternative signature and verification codes unless otherwise agreed in writing.

Pennsylvania. The designation of an Agent does not create a power of attorney; therefore, Agents are not subject to the provisions of 20 Pa.C.S.A. Section 5601 et seq. (Chapter 56; Decedents, Estates and Fiduciaries Code) unless the agency was created by a separate power of attorney. Any provision that assigns Financial Institution rights to act on behalf of any person or entity is not subject to the provisions of 20 Pa.C.S.A. Section 5601 et seq. (Chapter 56; Decedents, Estates and Fiduciaries Code).

FOR	EINANCIAL	INSTITUTION	USE ONLY
FUN	FINANGIAL	1142111011014	USE UNET

Acknowledged and received on	(date) by	(initials) 🔲	This resolution is superseded b	v resolution dated
------------------------------	-----------	--------------	---------------------------------	--------------------

Comments:



LOWER GWYNEDD TOWNSHIP INVOICE HISTORY REPORT

The Lower Gwynedd Township Board of Supervisors hereby approve the Invoice History Report by General Ledger Account for the period March 1, through the 31st 2023, in the amount of \$916,061.71.

NOTES OF INTEREST:

Page 16 08429.300 \$ 264,828.29 AWWTP Quarter 1 2023 Operating Allocation.

Accompanying this report is a copy of the PLGIT Corporate Master Card charges incurred for Sandi Feight-Hicks, Chief Paul Kenny, Jamie Worman and Public Works. If a copy is not attached there was a "zero" balance.

For the month of March, vendors 3915 through 3921 were added.

TIME: 1:10:46PM

LOWER GWYNEDD TOWNSHIP INVOICE HISTORY LIST PAGE: 1

FD. ACCOUNT # ACCOUNT DESCRIPTION CHK # DATE VENDOR ITEM DESCRIPTION ITEM AMOUNT

FOR CHECKS DATED FROM 3/1/2023 TO 3/31/2023

01 - GENERAL FUND

01147 - 000	LEGAL&ENGINEER	100912	03/07/2023	BOWMAN CONSULTING GROUP, LTD.	TRAFFIC ENGINEERING	437.50
01147 - 000	LEGAL&ENGINEER		03/07/2023	BOWMAN CONSULTING GROUP, LTD.		1,925.00
01147 - 000	LEGAL&ENGINEER	100930	03/07/2023	-	ENGINEERING SERVICES	27,644.85
01147 - 000	LEGAL&ENGINEER	101012	03/22/2023	BOWMAN CONSULTING GROUP, LTD.	TRAFFIC ENGINEERING SERVICES	1,257.52
01147 - 000	LEGAL&ENGINEER	101011	03/22/2023	BOWMAN CONSULTING GROUP, LTD.		2,182.50
01147 - 000	LEGAL&ENGINEER	101026	03/22/2023	KAPLIN STEWART MELOFF REITER & STEIN	LEGAL SERVICES	5,112.52
01147 - 000	LEGAL&ENGINEER	101061	03/31/2023	BOWMAN CONSULTING GROUP, LTD.	, TRAFFIC ENGINEERING SERVICES	85.00
01147 - 000	LEGAL&ENGINEER		03/31/2023	BOWMAN CONSULTING GROUP, LTD.		255.00
01147 - 000	LEGAL&ENGINEER		03/31/2023	BOWMAN CONSULTING GROUP, LTD.		255.00
01147 - 000	LEGAL&ENGINEER		03/31/2023	BOWMAN CONSULTING GROUP, LTD.		255.00
01147 - 000	LEGAL&ENGINEER	101074	03/31/2023	GILMORE & ASSOCIATES	ENGINEERING SERVICES	27,612.16
01235 - 100	DUE TO PA COMMONWEALTH - UCC	476	03/07/2023		MASTER P-CARD	1,174.50
01301 - 200	PRIOR YEAR REAL ESTATE TAXES	100929	03/07/2023		R/E TAX REFUND	201.72
01400 - 153	DISABILITY & LIFE INS.	100955	03/07/2023	STANDARD INSURANCE COMPANY	2/23 LIFE DIS INS	91.75
01400 - 153	DISABILITY & LIFE INS.	101100	03/31/2023	STANDARD INSURANCE COMPANY	APRIL 23 LIFE/AD&D INS	91.75
01400 - 156	HEALTH INSURANCE	100919	03/07/2023		MARCH 2023 HEALTH INS	8,036.41
01400 - 156	HEALTH INSURANCE		03/07/2023		FEB 2023 HEALTH INS	8,098.68
01400 - 220	OPERATING SUPPLIES	101081	03/31/2023	KONICA MINOLTA BUSINESS SOLUTIONS US	SHAREPOINT LICENSES	310.00
01400 - 316	PROF SERV-NEWSLTR & WEB SITE	476	03/07/2023	MASTERCARD	MASTER P-CARD	52.50
01400 - 320	COMMUNICATION	100968	03/07/2023		PHONE CHARGES	331.86
01400 - 320	COMMUNICATION	101051	03/22/2023	VERIZON VERIZON WIRELESS	CELL PHONE SERVICE	200.05
01400 - 320	COMMUNICATION	101106	03/31/2023		PHONE CHARGES	332.65
01401 - 153	DISABLITY & LIFE INS.	100955	03/07/2023		2/23 LIFE DIS INS	53.72
				STANDARD INSURANCE COMPANY		

ГІМЕ: 1:10:46PM

FD. ACCO

LOWER GWYNEDD TOWNSHIP INVOICE HISTORY LIST

112. 1.10.40FN	v1		INVU	ICE HISTORY LIST								
ACCOUNT #	ACCOUNT DESCRIPTION	CHK #	DATE	VENDOR	TEM DESCRIPTION	ITEM AMOUNT						
	FOR CHECKS DATED FROM 3/1/2023 TO 3/31/2023											
01401 - 153	DISABLITY & LIFE INS.	101100	03/31/2023	STANDARD INSURANCE COMPANY	APRIL 23 LIFE/AD&D INS	509.58						
01401 - 156	HEALTH INSURANCE	100919	03/07/2023	DELAWARE VALLEY HEALTH TRUST	MARCH 2023 HEALTH INS	1,203.11						
01401 - 156	HEALTH INSURANCE		03/07/2023	DELAWARE VALLEY HEALTH TRUST	FEB 2023 HEALTH INS	1,212.44						
01401 - 200	SUPPLIES-OFFICE SUPPLIES	100969	03/07/2023	W.B. MASON COMPANY, INC.	OFFICE SUPPLIES	44.71						
01401 - 200	SUPPLIES-OFFICE SUPPLIES	101065	03/31/2023	DAVID A. MORGAN	BUSINESS CARDS/FINANCE DIRE	CTO 55.00						
01401 - 200	SUPPLIES-OFFICE SUPPLIES	101089	03/31/2023	ODP BUSINESS SOLUTIONS, LLC	OFFICE SUPPLIES	8.95						
01401 - 200	SUPPLIES-OFFICE SUPPLIES		03/31/2023	ODP BUSINESS SOLUTIONS, LLC		12.49						
01401 - 320	COMMUNICATION	101051	03/22/2023	VERIZON WIRELESS	CELL PHONE SERVICE	66.44						
01401 - 340	ADVERTISING/PRINTING	100903	03/07/2023	21ST CENTURY MEDIA NEWSPAPER, LLC	ADVERTISING	650.66						
01401 - 340	ADVERTISING/PRINTING	101000	03/22/2023	21ST CENTURY MEDIA NEWSPAPER, LLC		2,941.16						
01401 - 340	ADVERTISING/PRINTING	101054	03/31/2023	21ST CENTURY MEDIA NEWSPAPER, LLC		1,314.51						
01401 - 370	REPAIRS & MAINTENANCE	100937	03/07/2023	KONICA MINOLTA BUSINESS SOLUTIONS	US COMPUTER MAINTENANCE	1,326.60						
01401 - 370	REPAIRS & MAINTENANCE	100951	03/07/2023	RICOH USA INC	COPIER SERVICES	185.40						
01401 - 370	REPAIRS & MAINTENANCE	100952	03/07/2023	RICOH USA INC		406.98						
01401 - 370	REPAIRS & MAINTENANCE	101027	03/22/2023	KONICA MINOLTA BUSINESS SOLUTIONS	HARD DRIVE	83.00						
01401 - 370	REPAIRS & MAINTENANCE	101040	03/22/2023	RICOH USA INC	COPIER SERVICES	403.98						
01401 - 370	REPAIRS & MAINTENANCE	101081	03/31/2023	KONICA MINOLTA BUSINESS SOLUTIONS	US SHAREPOINT LICENSES	310.00						
01401 - 370	REPAIRS & MAINTENANCE	101098	03/31/2023	RICOH USA INC	COPIER SERV ICES	185.40						
01401 - 420	DUES & SUBSCRIPTIONS	100924	03/07/2023	FIRSTLABORATORIES, INC.	DRUG SCREENING FEE	250.00						
01401 - 420	DUES & SUBSCRIPTIONS	101103	03/31/2023	THE PHILADELPHIA INQUIRER	INQUIRER	108.74						
01402 - 153	DISABILITY & LIFE INS.	100955	03/07/2023	STANDARD INSURANCE COMPANY	2/23 LIFE DIS INS	128.11						
01402 - 153	DISABILITY & LIFE INS.	101100	03/31/2023	STANDARD INSURANCE COMPANY	APRIL 23 LIFE/AD&D INS	313.10						
01402 - 156	HEALTH INSURANCE	100919	03/07/2023	DELAWARE VALLEY HEALTH TRUST	MARCH 2023 HEALTH INS	1,917.47						
01402 - 156	HEALTH INSURANCE		03/07/2023	DELAWARE VALLEY HEALTH TRUST	FEB 2023 HEALTH INS	1,932.32						

TIME: 1:10:46PM

LOWER GWYNEDD TOWNSHIP INVOICE HISTORY LIST

ГІМЕ: 1:10:46PN	1		INVO	ICE HISTORY LIST						
FD. ACCOUNT #	ACCOUNT DESCRIPTION	CHK #	DATE	VENDOR II	EM DESCRIPTION	ITEM AMOUNT				
FOR CHECKS DATED FROM 3/1/2023 TO 3/31/2023										
	PROFESSIONAL SERVICES PROFESSIONAL SERVICES	100911 100923	03/07/2023 03/07/2023	BEE, BERGVALL & COMPANY P.C.	FINANCIAL SERVICES FEDEX	9,660.00				
	PROFESSIONAL SERVICES	100925	03/07/2023	FEDEX STRATEGIC INVESTIGATIVE RESOURCES I		40.67 2,995.00				
	PROFESSIONAL SERVICES PROFESSIONAL SERVICES	101009 101043	03/22/2023 03/22/2023	BEE, BERGVALL & COMPANY P.C.	FINANCIAL SERVICES	7,840.00 10,745.00				
	PROFESSIONAL SERVICES	101059	03/31/2023	STEVEN M. WIESNER BEE, BERGVALL & COMPANY P.C.		7,595.00				
	PROFESSIONAL SERVICES-NONUNIFO PROFESSIONAL SERVICES-NONUNIFO	101038 101048	03/22/2023 03/22/2023	PFM ASSET MANAGEMENT LLC US BANK	JAN 2023 PP/NUP/OPEB FEES JAN 2023 NU PENSION FEES	1,322.47 157.29				
01402 - 311 01403 - 200	PROFESSIONAL SERVICES-NONUNIFO SUPPLIES	101096 101030	03/31/2023 03/22/2023	PFM ASSET MANAGEMENT LLC	PP/OPEB/NUP FEES 2/23 TAX COLLECTOR SUPPLIES	1,128.70 2,500.06				
	LEGAL SERVICES	100922	03/07/2023	NATALIE CORMIER ECKERT SEAMANS CHERIN & MELLOT, LL		292.50				
	LEGAL SERVICES LEGAL SERVICES	101018 101026	03/22/2023 03/22/2023	ECKERT SEAMANS CHERIN & MELLOT, LL KAPLIN STEWART MELOFF REITER & STEI		4,420.00 11,490.70				
	LEGAL SERVICES PROFESSIONAL SERVICES	101082 100912	03/31/2023 03/07/2023	MANKO, GOLD, KATCHER & FOX, LLP	TRAFFIC ENGINEERING	125.00 7.021.02				
01408 - 310	PROFESSIONAL SERVICES	100930	03/07/2023	BOWMAN CONSULTING GROUP, LTD. GILMORE & ASSOCIATES	ENGINEERING SERVICES	2,706.74				
	PROFESSIONAL SERVICES PROFESSIONAL SERVICES	101012 101011	03/22/2023 03/22/2023	BOWMAN CONSULTING GROUP, LTD. BOWMAN CONSULTING GROUP, LTD.	TRAFFIC ENGINEERING SERVICE	S 3,692.50 4,485.00				
	PROFESSIONAL SERVICES PROFESSIONAL SERVICES	101036 101061	03/22/2023 03/31/2023	PENN E & R	SOIL & GROUND WATER TESTING	,				
01408 - 310	PROFESSIONAL SERVICES	101001	03/31/2023	BOWMAN CONSULTING GROUP, LTD. GILMORE & ASSOCIATES	TRAFFIC ENGINEERING SERVICE ENGINEERING SERVICES	S 3,665.00 2,333.14				
	DISABLITY & LIFE INS. DISABLITY & LIFE INS.	100955 101100	03/07/2023 03/31/2023	STANDARD INSURANCE COMPANY STANDARD INSURANCE COMPANY	2/23 LIFE DIS INS APRIL 23 LIFE/AD&D INS	-1,553.47 119.50				
01409 - 156	HEALTH INSURANCE	100919	03/07/2023	DELAWARE VALLEY HEALTH TRUST	FEB 2023 HEALTH INS	1,883.70				

TIME: 1:10:46PM

LOWER GWYNEDD TOWNSHIP INVOICE HISTORY LIST

FD. ACCOUNT #	ACCOUNT DESCRIPTION	СНК #	DATE	VENDOR ITE	M DESCRIPTION	ITEM AMOUNT					
	FOR CHECKS DATED FROM 3/1/2023 TO 3/31/2023										
01409 - 156	HEALTH INSURANCE	100919	03/07/2023	DELAWARE VALLEY HEALTH TRUST	MARCH 2023 HEALTH INS	3,164.79					
01409 - 220	SUPPLIES	100906	03/07/2023	ARAMSCO, INC.	BUILDING SUPPLIES	211.76					
01409 - 220	SUPPLIES	101052	03/22/2023	W.B. MASON COMPANY, INC.	OFFICE SUPPLIES	274.73					
01409 - 220	SUPPLIES	101056	03/31/2023	ARAMSCO, INC.	BUILDING SUPPLIES	346.60					
01409 - 220	SUPPLIES	101058	03/31/2023	AVM SERVICES	COFFEE SERVICES	649.29					
01409 - 220	SUPPLIES	101067	03/31/2023	DENNEY ELECTRIC SUPPLY	OUTLET BOX	7.14					
01409 - 220	SUPPLIES	101097	03/31/2023	PITNEY BOWES GLOBAL FINANCIAL SVCS I	POSTAGE LEASE	242.22					
01409 - 320	TELEPHONE	100927	03/07/2023	FLOUNDERS COMMUNICATIONS	PHONE CHARGES	104.61					
01409 - 320	TELEPHONE	101049	03/22/2023	VERIZON		532.48					
01409 - 320	TELEPHONE	101050	03/22/2023	VERIZON BUSINESS NETWORK SERVICES, I	PHONE SERVICES	620.40					
	TELEPHONE		03/22/2023	VERIZON BUSINESS NETWORK SERVICES, I		630.79					
	TELEPHONE		03/22/2023	VERIZON BUSINESS NETWORK SERVICES, I	N	640.06					
01409 - 320	TELEPHONE		03/22/2023	VERIZON BUSINESS NETWORK SERVICES, I	N	649.52					
01409 - 320	TELEPHONE	101069	03/31/2023	FLOUNDERS COMMUNICATIONS	PHONE CHARGES	104.65					
01409 - 360	UTILITIES	100945	03/07/2023	PECO ENERGY	PECO 917 GARAGE	50.98					
01409 - 360	UTILITIES	101034	03/22/2023	PECO ENERGY	PECO BARN	51.66					
01409 - 360	UTILITIES		03/22/2023	PECO ENERGY	PECO INGERSOL	430.11					
01409 - 360	UTILITIES		03/22/2023	PECO ENERGY	PECO LGT	1,312.06					
01409 - 360	UTILITIES		03/22/2023	PECO ENERGY	PECO LGT	2,060.76					
01409 - 360	UTILITIES	101092	03/31/2023	PECO ENERGY	PECO 917 GARAGE	45.28					
01409 - 370	REPAIRS & MAINTENANCE	100904	03/07/2023	ALLEN J. FEDEZKO	PEST CONTROL	1,487.50					
01409 - 370	REPAIRS & MAINTENANCE	100926	03/07/2023	FLOUNDERS COMMUNICATIONS	PHONE CHARGES	69.99					
01409 - 370	REPAIRS & MAINTENANCE	100933	03/07/2023	HEALTH MATS COMPANY	MAT SERVICE	71.35					
01409 - 370	REPAIRS & MAINTENANCE	100934	03/07/2023	HOME DEPOT CREDIT SERVICES	BUILDING SUPPLIES/TOOLS	40.49					

TIME: 1:10:46PM

FD. AC

LOWER GWYNEDD TOWNSHIP **INVOICE HISTORY LIST**

D. 1.10.4011	1		11110	ACE HISTORY LIST								
ACCOUNT #	ACCOUNT DESCRIPTION	CHK #	DATE	VENDOR	ITEM DESCRIPTION	ITEM AMOUNT						
	FOR CHECKS DATED FROM 3/1/2023 TO 3/31/2023											
01409 - 370	REPAIRS & MAINTENANCE	100934	03/07/2023	HOME DEPOT CREDIT SERVICES	BUILDING SUPPLIES/TOOLS	148.47						
01409 - 370	REPAIRS & MAINTENANCE	100946	03/07/2023	PENN DETROIT DIESEL ALLISON, LLC	PUMP STATION MAINTENANCE	236.00						
01409 - 370	REPAIRS & MAINTENANCE	100949	03/07/2023	REMCO, INC.	HVAC MAINTENANCE	180.00						
01409 - 370	REPAIRS & MAINTENANCE	100960	03/07/2023	THOMAS JAMES GALLAGHER, III	BACKFLOW TESTING	985.82						
01409 - 370	REPAIRS & MAINTENANCE	100962	03/07/2023	TOM TRENWITH	DOOR REPAIR	175.00						
01409 - 370	REPAIRS & MAINTENANCE	100966	03/07/2023	VALLEY FORGE SECURITY CENTER	SOFTWARE TRAINING	295.00						
01409 - 370	REPAIRS & MAINTENANCE	101016	03/22/2023	D.E. WALKER & SON, INC.	HEATER REPAIRS	1,045.75						
01409 - 370	REPAIRS & MAINTENANCE	101020	03/22/2023	G. M. DECK & SONS	BUILDING SUPPLIES	9.89						
01409 - 370	REPAIRS & MAINTENANCE	101035	03/22/2023	PENN DETROIT DIESEL ALLISON. LLC	PUMP STATION MAINTENANCE	466.00						
01409 - 370	REPAIRS & MAINTENANCE	101046	03/22/2023	TUSTIN MECHANICAL SERVICES	HVAC MAINTENANCE	189.00						
01409 - 370	REPAIRS & MAINTENANCE	101055	03/31/2023	3PHASE EXCEL ELEVATOR, LLC	ELEVATOR MAINTENANCE	66.55						
01409 - 370	REPAIRS & MAINTENANCE	101076	03/31/2023	HEALTH MATS COMPANY	MAT SERVICE	71.35						
01409 - 370	REPAIRS & MAINTENANCE	101078	03/31/2023	HOME DEPOT CREDIT SERVICES	BUILDING SUPPLIES/TOOLS	42.10						
01409 - 370	REPAIRS & MAINTENANCE		03/31/2023	HOME DEPOT CREDIT SERVICES		84.82						
01409 - 370	REPAIRS & MAINTENANCE	101105	03/31/2023	TUSTIN GROUP, LLC	KEYPAD BRACKET REPLACEMEN	IT 350.00						
01409 - 370	REPAIRS & MAINTENANCE	101107	03/31/2023	W. W. GRAINGER, INC	AIR FILTERS	179.16						
01409 - 371	REPAIR/MAINT-LANDSCAPING	100921	03/07/2023	DENNEY ELECTRIC SUPPLY	LAMP	16.70						
01409 - 371	REPAIR/MAINT-LANDSCAPING		03/07/2023	DENNEY ELECTRIC SUPPLY	SALT BIN PARTS	22.06						
01409 - 371	REPAIR/MAINT-LANDSCAPING	101020	03/22/2023	G. M. DECK & SONS	BUILDING SUPPLIES	29.77						
01409 - 371	REPAIR/MAINT-LANDSCAPING	101024	03/22/2023	HLM INC.	LIGHTING	65.93						
01409 - 371	REPAIR/MAINT-LANDSCAPING	101067	03/31/2023	DENNEY ELECTRIC SUPPLY	CONNECTOR	21.47						
01410 - 153	DISABILITY & LIFE INS.	100955	03/07/2023	STANDARD INSURANCE COMPANY	2/23 LIFE DIS INS	4,791.17						
01410 - 153	DISABILITY & LIFE INS.	101100	03/31/2023	STANDARD INSURANCE COMPANY	APRIL 23 LIFE/AD&D INS	4,791.17						
01410 - 156	HEALTH INSURANCE	100919	03/07/2023	DELAWARE VALLEY HEALTH TRUST	MARCH 2023 HEALTH INS	51,267.73						

FD. ACCOUNT #

TIME: 1:10:46PM

ACCOUNT DESCRIPTION

LOWER GWYNEDD TOWNSHIP INVOICE HISTORY LIST

VENDOR

CHK # DATE

PAGE: 6

ITEM AMOUNT

ITEM DESCRIPTION

	FOR CHECKS DATED FROM 3/1/2023 TO 3/31/2023											
	FOR CHECKS DATED FROM 5/1/2025 10 5/51/2025											
01410 - 156	HEALTH INSURANCE	100919	03/07/2023	DELAWARE VALLEY HEALTH TRUST	FEB 2023 HEALTH INS	51,665.02						
01410 - 200	SUPPLIES	100917	03/07/2023	DAVID A. MORGAN	OVERTIME CARDS	65.51						
01410 - 200	SUPPLIES	100969	03/07/2023	W.B. MASON COMPANY, INC.	OFFICE SUPPLIES	39.04						
01410 - 200	SUPPLIES	101041	03/22/2023	STAPLES		20.59						
01410 - 200	SUPPLIES	101052	03/22/2023	W.B. MASON COMPANY, INC.		57.57						
01410 - 200	SUPPLIES	101065	03/31/2023	DAVID A. MORGAN	9 x 12 ENVELOPES	193.97						
01410 - 200	SUPPLIES	101089	03/31/2023	ODP BUSINESS SOLUTIONS, LLC	OFFICE SUPPLIES	17.49						
01410 - 200	SUPPLIES	101101	03/31/2023	STAPLES		26.04						
01410 - 200	SUPPLIES	101108	03/31/2023	W.B. MASON COMPANY, INC.		16.73						
01410 - 220	OPERATING SUPPLIES	100934	03/07/2023	HOME DEPOT CREDIT SERVICES	BUILDING SUPPLIES/TOOLS	261.34						
01410 - 220	OPERATING SUPPLIES	100941	03/07/2023	NJ E-Z PASS	EX PASS TOLLS	221.80						
01410 - 220	OPERATING SUPPLIES	100959	03/07/2023	THOMAS J. MORRIS	AMMUNITION	1,786.74						
01410 - 222	OPER. SUP: DETECTIVE DIV.	476	03/07/2023	MASTERCARD	MASTER P-CARD	90.00						
01410 - 238	UNIFORMS	100928	03/07/2023	GALLS, LLC	BOOTS/SWENSON	274.94						
01410 - 238	UNIFORMS	100939	03/07/2023	MCDONALD UNIFORM COMPANY, INC.	POLICE UNIFORM	88.83						
01410 - 238	UNIFORMS	100961	03/07/2023	TIMOTHY EVARD	UNIFORM	62.29						
01410 - 238	UNIFORMS	101028	03/22/2023	MCDONALD UNIFORM COMPANY, INC.	UNIFORMS	581.51						
01410 - 238	UNIFORMS	101083	03/31/2023	MCDONALD UNIFORM COMPANY, INC.		145.92						
01410 - 238	UNIFORMS		03/31/2023	MCDONALD UNIFORM COMPANY, INC.		220.69						
01410 - 238	UNIFORMS		03/31/2023	MCDONALD UNIFORM COMPANY, INC.		254.02						
01410 - 238	3 UNIFORMS		03/31/2023	MCDONALD UNIFORM COMPANY, INC.		377.61						
01410 - 239	UNIFORM CLEANING	100953	03/07/2023	SANG CHUL LEE	UNIFORM CLEANING	67.85						
01410 - 310	PHYSICAL FITNESS	100924	03/07/2023	FIRSTLABORATORIES, INC.	DRUG SCREENING	135.70						
01410 - 310	PHYSICAL FITNESS		03/07/2023	FIRSTLABORATORIES, INC.		322.30						

ГІМЕ: 1:10:46PM

FD. ACCOUNT # ACCOUNT DESCRIPTION

LOWER GWYNEDD TOWNSHIP INVOICE HISTORY LIST

PAGE: 7

SCRIPTION	CHK #	DATE	VENDOR	ITEM DESCRIPTION	ITEM AMOUNT

FOR CHECKS DATED FROM 3/1/2023 TO 3/31/2023

01410-310 PHYSIC	AL FITNESS	100948	03/07/2023	PHILADELPHIA FREEDOM VALLEY YMCA	GYM MEMBERSHIP	864.00
01410 - 311 PROF. S	ERVICES - PENSION, OPEB	101038	03/22/2023	PFM ASSET MANAGEMENT LLC	JAN 2023 PP/NUP/OPEB FEES	3,891.86
01410 - 311 PROF. S	ERVICES - PENSION, OPEB	101048	03/22/2023	US BANK	JAN 2023 OPEB PENSION FEE	104.34
01410 - 311 PROF. S	ERVICES - PENSION, OPEB		03/22/2023	US BANK	JAN 2023 PP FEES	395.10
01410 - 311 PROF. S	ERVICES - PENSION, OPEB	101096	03/31/2023	PFM ASSET MANAGEMENT LLC	PP/OPEB/NUP FEES 2/23	3,318.70
01410-320 COMM	JNICATIONS	101051	03/22/2023	VERIZON WIRELESS	CELL PHONE SERVICE	677.10
01410 - 370 VEHICL	E MAINTENANCE	100908	03/07/2023	AUTO PLUS-DOYLESTOWN	ANTI-FREEZE	35.59
01410 - 370 VEHICL	E MAINTENANCE	100943	03/07/2023	ORSINI AUTO REPAIR, INC.	EMISSION TEST 45-6	41.39
01410 - 370 VEHICL	E MAINTENANCE	101010	03/22/2023	BERGEY'S, INC.	AUTO PARTS/REPAIRS	1,334.21
01410 - 370 VEHICL	LE MAINTENANCE	101042	03/22/2023	STEPHEN DIGIOVANNI	PALM MIC	64.20
01410 - 370 VEHICL	E MAINTENANCE	101057	03/31/2023	AUTO PLUS-DOYLESTOWN	CONTROL ARM	199.64
01410 - 370 VEHICL	E MAINTENANCE	101073	03/31/2023	GEORGE DAVID FRITZ	TIRES	552.88
01410 - 370 VEHICL	LE MAINTENANCE	101079	03/31/2023	HORSHAM CAR WASH INC.	POLICE CARWASH	132.00
01410-374 FUEL/C	GASOLINE/ DIESEL	100947	03/07/2023	PETROLEUM TRADERS CORPORATION	FUEL	824.35
01410-374 FUEL/C	GASOLINE/ DIESEL		03/07/2023	PETROLEUM TRADERS CORPORATION		933.82
01410 - 374 FUEL/ C	SASOLINE/ DIESEL	101037	03/22/2023	PETROLEUM TRADERS CORPORATION		1,280.94
01410 - 374 FUEL/ C	GASOLINE/ DIESEL	101095	03/31/2023	PETROLEUM TRADERS CORPORATION		699.30
01410 - 374 FUEL/ C	JASOLINE/ DIESEL		03/31/2023	PETROLEUM TRADERS CORPORATION		1,141.04
01410 - 450 CONTR	ACTED SERVICES	100937	03/07/2023	KONICA MINOLTA BUSINESS SOLUTIONS U	COMPUTER MAINTENANCE	1,326.60
01410 - 450 CONTR	ACTED SERVICES	100952	03/07/2023	RICOH USA INC	COPIER SERVICES	175.14
01410 - 450 CONTR	ACTED SERVICES	101040	03/22/2023	RICOH USA INC		178.14
01410 - 450 CONTR	ACTED SERVICES	101066	03/31/2023	DAVIDHEISER'S INC.	POLICE CAR TESTING	351.00
01410 - 450 CONTR	ACTED SERVICES	101081	03/31/2023	KONICA MINOLTA BUSINESS SOLUTIONS U	SHAREPOINT LICENSES	62.00
01410 - 460 EDUCA	TN/MTGS/CONFS/TRAVL	476	03/07/2023	MASTERCARD	MASTER P-CARD	1,200.00

01414 - 460 MEETINGS/CONFERENCES

LOWER GWYNEDD TOWNSHIP

PAGE: 8

MASTER P-CARD

45.00

ГIME: 1:10:40	5PM		INVO	DICE HISTORY LIST							
FD. ACCOUNT	# ACCOUNT DESCRIPTION	CHK #	DATE	VENDOR	TEM DESCRIPTION	ITEM AMOUNT					
	FOR CHECKS DATED FROM 3/1/2023 TO 3/31/2023										
01410 - 4	80 PUBLIC PROGRAMS	476	03/07/2023	MASTERCARD	MASTER P-CARD	1,014.50					
01410 - 4	180 PUBLIC PROGRAMS	101022	03/22/2023	GEORGE ALLEN PORTABLE TOILETS, INC	PORT A POTTY SERVICE	650.00					
01413 - 3	PLUMBING INSPECTOR	100936	03/07/2023	KEYSTONE MUNICIPAL SERVICES, INC.	INSPECTION SERVICES	292.00					
01413 - 3	11 PLUMBING INSPECTOR		03/07/2023	KEYSTONE MUNICIPAL SERVICES, INC.		365.00					
01413 - 3	12 FIRE SAFETY INSPECTOR	101002	03/22/2023	ALBERT M. COMLY, JR.	FIRE MARSHAL SERVICES	600.00					
01414 - 1	53 DISABILITY & LIFE INS.	100955	03/07/2023	STANDARD INSURANCE COMPANY	2/23 LIFE DIS INS	201.64					
01414 - 1	53 DISABILITY & LIFE INS.	101100	03/31/2023	STANDARD INSURANCE COMPANY	APRIL 23 LIFE/AD&D INS	201.64					
01414 - 1	56 HEALTH INSURANCE	100919	03/07/2023	DELAWARE VALLEY HEALTH TRUST	MARCH 2023 HEALTH INS	1,869.21					
01414 - 1	56 HEALTH INSURANCE		03/07/2023	DELAWARE VALLEY HEALTH TRUST	FEB 2023 HEALTH INS	1,883.70					
01414 - 2	200 OFFICE SUPPLIES	100923	03/07/2023	FEDEX	FEDEX	62.82					
01414 - 2	200 OFFICE SUPPLIES	100956	03/07/2023	STORAGE CONCEPTS, INC.	STORAGE SERVICE MAINTENANC	CE 389.50					
01414 - 2	200 OFFICE SUPPLIES	101027	03/22/2023	KONICA MINOLTA BUSINESS SOLUTIONS	USL HARD DRIVE	83.00					
01414 - 3	10 PROF SERV- PLANNING & ZONING	100936	03/07/2023	KEYSTONE MUNICIPAL SERVICES, INC.	LAND PLANNER SERVICES	4,695.00					
01414 - 3	PROF SERV- UCC INSPECTING	100935	03/07/2023	JOSEPH P. GROARKE	B & Z COMPENSATION	1,480.00					
01414 - 3	PROF SERV- UCC INSPECTING	100936	03/07/2023	KEYSTONE MUNICIPAL SERVICES, INC.	INSPECTION SERVICES	6,643.00					
01414 - 3	PROF SERV- UCC INSPECTING		03/07/2023	KEYSTONE MUNICIPAL SERVICES, INC.		7,847.50					
01414 - 3	11 PROF SERV- UCC INSPECTING	101080	03/31/2023	JOSEPH P. GROARKE	B & Z SERVICES	1,739.00					
01414 - 3	PROF SERV- ENGINEERING	100930	03/07/2023	GILMORE & ASSOCIATES	ENGINEERING SERVICES	5,983.55					
01414 - 3	13 PROF SERV- ENGINEERING	101074	03/31/2023	GILMORE & ASSOCIATES		4,807.72					
01414 - 3	PROF SERV- LEGAL (ZHB)	100914	03/07/2023	CAROL L. SKIPPER	LEGAL SERVICES	200.00					
01414 - 3	PROF SERV- LEGAL (ZHB)	100938	03/07/2023	KUHLS LAW FIRM, PLLC		7,170.00					
01414 - 3	16 PROF SERV - GIS/PERMIT PROGRAM	100964	03/07/2023	TRAISR, LLC	TRAISR	1,600.00					
01414 - 3	16 PROF SERV - GIS/PERMIT PROGRAM	101104	03/31/2023	TRAISR, LLC		1,600.00					
01414											

MASTERCARD

476

03/07/2023

TIME: 1:10:46PM

FD.

LOWER GWYNEDD TOWNSHIP INVOICE HISTORY LIST

MD. 1.10.40FN				ICE HISTORY LIST								
. ACCOUNT #	ACCOUNT DESCRIPTION	CHK #	DATE	VENDOR	TEM DESCRIPTION	ITEM AMOUNT						
	FOR CHECKS DATED FROM 3/1/2023 TO 3/31/2023											
01414 - 460	MEETINGS/CONFERENCES	101086	03/31/2023	MONTGOMERY COUNTY PLANNING COM	AMISUBDIVISION COURSE	180.00						
01430 - 153	DISABLITY & LIFE INS.	100955	03/07/2023	STANDARD INSURANCE COMPANY	2/23 LIFE DIS INS	921.07						
01430 - 153	DISABLITY & LIFE INS.	101100	03/31/2023	STANDARD INSURANCE COMPANY	APRIL 23 LIFE/AD&D INS	1,113.29						
01430 - 156	HEALTH INSURANCE	100919	03/07/2023	DELAWARE VALLEY HEALTH TRUST	MARCH 2023 HEALTH INS	8,594.27						
01430 - 156	HEALTH INSURANCE		03/07/2023	DELAWARE VALLEY HEALTH TRUST	FEB 2023 HEALTH INS	14,216.09						
01430 - 220	HWY MAINT-GEN SERV/SUPPLS	100934	03/07/2023	HOME DEPOT CREDIT SERVICES	BUILDING SUPPLIES/TOOLS	72.50						
01430 - 220	HWY MAINT-GEN SERV/SUPPLS	476	03/07/2023	MASTERCARD	MASTER P-CARD	39.98						
01430 - 220	HWY MAINT-GEN SERV/SUPPLS	100944	03/07/2023	PA TURNPIKE TOLL BY PLATE	EZ PASS TOLLS	11.30						
01430 - 220	HWY MAINT-GEN SERV/SUPPLS		03/07/2023	PA TURNPIKE TOLL BY PLATE		33.00						
01430 - 220	HWY MAINT-GEN SERV/SUPPLS	101003	03/22/2023	ALPHASOURCE INC.	UNIFORMS	295.00						
01430 - 220	HWY MAINT-GEN SERV/SUPPLS	101020	03/22/2023	G. M. DECK & SONS	BUILDING SUPPLIES	89.94						
01430 - 220	HWY MAINT-GEN SERV/SUPPLS	101041	03/22/2023	STAPLES	OFFICE SUPPLIES	30.28						
01430 - 220	HWY MAINT-GEN SERV/SUPPLS	101068	03/31/2023	EMANUEL TIRE OF PENNSYLVIANIA, INC	DISPOSAL OF WASTE TIRES	68.00						
01430 - 220	HWY MAINT-GEN SERV/SUPPLS		03/31/2023	EMANUEL TIRE OF PENNSYLVIANIA, INC		114.00						
01430 - 220	HWY MAINT-GEN SERV/SUPPLS	101078	03/31/2023	HOME DEPOT CREDIT SERVICES	BUILDING SUPPLIES/TOOLS	188.55						
01430 - 220	HWY MAINT-GEN SERV/SUPPLS	101098	03/31/2023	RICOH USA INC	COPIER SERVICES	43.95						
01430 - 238	CLOTHING & UNIFORMS	101001	03/22/2023	A & A SALES ASSOCIATES, LLC	UNIFORMS	1,510.36						
01430 - 238	CLOTHING & UNIFORMS	101029	03/22/2023	MICHAEL A McCARTHY	WORK BOOTS	103.55						
01430 - 238	CLOTHING & UNIFORMS	101062	03/31/2023	CLINTON SNYDER	BOOTS	176.24						
01430 - 238	CLOTHING & UNIFORMS	101102	03/31/2023	STEPHEN ALEX WELSH	WORK BOOTS	225.00						
01430 - 260	SMALL TOOLS/MINOR EQUIPMT	100934	03/07/2023	HOME DEPOT CREDIT SERVICES	BUILDING SUPPLIES/TOOLS	189.00						
01430 - 261	SMALL TOOLS - REPAIRS	101078	03/31/2023	HOME DEPOT CREDIT SERVICES		129.00						
01430 - 320	COMMUNICATION	101051	03/22/2023	VERIZON WIRELESS	CELL PHONE SERVICE	91.59						
01430 - 374	FUEL/ GASOLINE/ DIESEL	100947	03/07/2023	PETROLEUM TRADERS CORPORATION	FUEL	306.30						

ГІМЕ: 1:10:46РМ

LOWER GWYNEDD TOWNSHIP INVOICE HISTORY LIST

TIME: 1:10:46PM INVOICE HISTORY LIST							
FD. A	ACCOUNT #	ACCOUNT DESCRIPTION	CHK #	DATE	VENDOR	ITEM DESCRIPTION	ITEM AMOUNT
			FOR	CHECKS D	ATED FROM 3/1/2023 TO 3/31/2023		
	01430 - 374	FUEL/ GASOLINE/ DIESEL	100947	03/07/2023	PETROLEUM TRADERS CORPORATION	FUEL	357.50
	01430 - 374	FUEL/ GASOLINE/ DIESEL	101037	03/22/2023	PETROLEUM TRADERS CORPORATION		380.26
	01430 - 374	FUEL/ GASOLINE/ DIESEL	101095	03/31/2023	PETROLEUM TRADERS CORPORATION		254.04
	01430 - 374	FUEL/ GASOLINE/ DIESEL		03/31/2023	PETROLEUM TRADERS CORPORATION		270.68
	01430 - 460	MEETINGS/CONFERENCES	101084	03/31/2023	MCPWA	MCPWA DUES	260.00
	01430 - 460	MEETINGS/CONFERENCES	101090	03/31/2023	PA TURNPIKE TOLL BY PLATE	TOLLS	11.40
	01433 - 000	TRAFFIC SIGNALS	101007	03/22/2023	ARMOUR & SONS ELECTRIC, INC.	TRAFFIC SIGNAL TECH	75.00
	01433 - 000	TRAFFIC SIGNALS		03/22/2023	ARMOUR & SONS ELECTRIC, INC.		330.00
	01433 - 000	TRAFFIC SIGNALS		03/22/2023	ARMOUR & SONS ELECTRIC, INC.		1,490.00
	01433 - 000	TRAFFIC SIGNALS		03/22/2023	ARMOUR & SONS ELECTRIC, INC.		3,260.80
	01433 - 000	TRAFFIC SIGNALS	101087	03/31/2023	MONTGOMERY TOWNSHIP	TRAFFIC SIGNAL COSTS	207.78
	01433 - 000	TRAFFIC SIGNALS		03/31/2023	MONTGOMERY TOWNSHIP		1,995.98
	01433 - 010	STREET SIGNS	100907	03/07/2023	ARMOUR & SONS ELECTRIC, INC.	TRAFFIC SIGNAL MAINTENANC	E 3,385.90
	01433 - 010	STREET SIGNS	100932	03/07/2023	H. A. WEIGAND, INC.	SIGNS	99.00
	01433 - 010	STREET SIGNS	101023	03/22/2023	H. A. WEIGAND, INC.	STREET SIGNS	332.00
	01433 - 360	TRAFFIC SIGNAL UTILITIES	101034	03/22/2023	PECO ENERGY	PECO TRAFFIC SIGNALS	361.90
	01434 - 360	STREET LIGHT UTILITIES	100945	03/07/2023	PECO ENERGY	PECO RED STONE LANE	9.73
	01434 - 360	STREET LIGHT UTILITIES	101034	03/22/2023	PECO ENERGY	PECO CHURCHES	27.17
	01434 - 360	STREET LIGHT UTILITIES		03/22/2023	PECO ENERGY	PECO LGT	140.32
	01434 - 360	STREET LIGHT UTILITIES	101092	03/31/2023	PECO ENERGY	PECO RED STONE LANE	9.68
	01436 - 245	STORM SEWER & DRAIN SUPPLIES	100916	03/07/2023	COMMONWEALTH PRECAST, INC.	BIKE GRATE	5,740.00
	01436 - 245	STORM SEWER & DRAIN SUPPLIES	100931	03/07/2023	GLASGOW, INC	ASPHALT	255.24
		STORM SEWER & DRAIN SUPPLIES	101006	03/22/2023	AMBLER COAL BUILDING SUPPLY	SAKRETE	99.04
	01436 - 245	STORM SEWER & DRAIN SUPPLIES	101063	03/31/2023	COMMONWEALTH PRECAST, INC.	BIKE GRATE	1,720.00

TIME: 1:10:4

FD. ACCOUN

01437 - 261 REPAIR TOOLS AND MACH

01437 - 261 REPAIR TOOLS AND MACH

LOWER GWYNEDD TOWNSHIP

PAGE: 11

AIR FILTERS/SCREW

OIL/OIL FILTER/FUEL FILTER

17.34

47.77

IE: 1:10:46PM	1		INVO	ICE HISTORY LIST		
ACCOUNT #	ACCOUNT DESCRIPTION	CHK #	DATE	VENDOR	TEM DESCRIPTION	ITEM AMOUNT
		FOR	CHECKS D	ATED FROM 3/1/2023 TO 3/31/2023		
01436 - 245	STORM SEWER & DRAIN SUPPLIES	101077	03/31/2023	HIGHWAY MATERIALS, INC.	STONE	185.00
01437 - 156	HEALTH INSURANCE	100919	03/07/2023	DELAWARE VALLEY HEALTH TRUST	MARCH 2023 HEALTH INS	1,819.37
01437 - 156	HEALTH INSURANCE		03/07/2023	DELAWARE VALLEY HEALTH TRUST	FEB 2023 HEALTH INS	1,833.47
01437 - 200	MECHANIC/SHOP SUPPLIES	101025	03/22/2023	JEFFREY DEHAVEN	TEST LIGHT/WIRE	35.75
01437 - 200	MECHANIC/SHOP SUPPLIES	101071	03/31/2023	GENUINE PARTS COMPANY	TAR BOX	29.44
01437 - 200	MECHANIC/SHOP SUPPLIES	101078	03/31/2023	HOME DEPOT CREDIT SERVICES	BUILDING SUPPLIES/TOOLS	259.00
01437 - 200	MECHANIC/SHOP SUPPLIES	101094	03/31/2023	PETROCHOICE	OIL	768.35
01437 - 200	MECHANIC/SHOP SUPPLIES	101099	03/31/2023	SAFETY-KLEEN SYSTEMS, INC.	PARTS SOLVENT	266.13
01437 - 261	REPAIR TOOLS AND MACH	100908	03/07/2023	AUTO PLUS-DOYLESTOWN	ANTI-FREEZE	35.59
01437 - 261	REPAIR TOOLS AND MACH	100918	03/07/2023	DEL-VAL INTERNATIONAL TRUCKS, INC.	TRUCK 25 INSPECTION	53.00
01437 - 261	REPAIR TOOLS AND MACH	100942	03/07/2023	NYCO CORPORATION	HYDRAULIC HOSES/PARTS	85.66
01437 - 261	REPAIR TOOLS AND MACH	100963	03/07/2023	TRACTOR TOPCO, LLC	HYRAULIC FLUID	36.54
01437 - 261	REPAIR TOOLS AND MACH	100965	03/07/2023	UNITED RENTALS (NORTH AMERICA), IN	C PLATE TEMPER V-BELT	21.67
01437 - 261	REPAIR TOOLS AND MACH	100967	03/07/2023	VECCHIONE FLEET & TIRE SERVICE	SCRAP TIRE/VALVE	381.80
01437 - 261	REPAIR TOOLS AND MACH	101044	03/22/2023	TRACTOR TOPCO, LLC	BUCKET TRUCK REPAIR	305.74
01437 - 261	REPAIR TOOLS AND MACH	101047	03/22/2023	UNITED RENTALS (NORTH AMERICA), IN	C CENTRIFUGAL CLUTCH	144.06
01437 - 261	REPAIR TOOLS AND MACH	101057	03/31/2023	AUTO PLUS-DOYLESTOWN	OIL FILTERS	21.12
01437 - 261	REPAIR TOOLS AND MACH		03/31/2023	AUTO PLUS-DOYLESTOWN	BATTERY	57.26
01437 - 261	REPAIR TOOLS AND MACH	101070	03/31/2023	FRANK CALLAHAN CO., INC.	PLATE TAMPER	131.72
01437 - 261	REPAIR TOOLS AND MACH	101071	03/31/2023	GENUINE PARTS COMPANY	TAR BOX	13.77
01437 - 261	REPAIR TOOLS AND MACH	101091	03/31/2023	PAUL B. MOYER & SONS	HEX NUT	1.68
01437 - 261	REPAIR TOOLS AND MACH		03/31/2023	PAUL B. MOYER & SONS	FUEL FILTER	9.97

PAUL B. MOYER & SONS

PAUL B. MOYER & SONS

03/31/2023

03/31/2023

TIME: 1:10:46PM

LOWER GWYNEDD TOWNSHIP

PAGE: 12

29.12

28.51

8.23

6.64

786.74

PECO GWYN CREST

PECO LGT

TOTAL

PECO WALNUT FARM RD

PECO WISTER WOODS/GWYNEDD AV

TIME: 1:10:46PM		INVO	ICE HISTORY LIST				
FD. ACCOUNT # ACCOUNT DESCRIPTION	CHK #	DATE	VENDOR	TEM DESCRIPTION	ITEM AMOUNT		
	FOR CHECKS DATED FROM 3/1/2023 TO 3/31/2023						
01438 - 245 HIGHWAY MAINT SUPPLIES 01438 - 245 HIGHWAY MAINT SUPPLIES 01461 - 001 CONSERVATION EXPENSE 01461 - 001 CONSERVATION EXPENSE 01461 - 001 CONSERVATION EXPENSE 01486 - 354 WORKER'S COMPENSATION 01487 - 157 HEALTH CONTINGENCY 01487 - 157 HEALTH CONTINGENCY	101015 100909 476 100920 100924 100948	03/22/2023 03/22/2023 03/07/2023 03/07/2023 03/07/2023 03/07/2023 03/07/2023 03/07/2023	CRAFCO, INC. CRAFCO, INC. BATTERY SOLUTIONS, LLC MASTERCARD MASTERCARD DELAWARE VALLEY WORKERS' FIRSTLABORATORIES, INC. PHILADELPHIA FREEDOM VALLEY YMC.	4" SWIVEL DISK CRACK SEALER BATTERY RECYCLING MASTER P-CARD 1/23 WORKERS COMP DRUG SCREENING GYM MEMBERSHIP OTAL	117.85 3,015.00 219.90 35.00 349.95 4,298.94 137.70 1,296.00 462,324.78		
02434 - 371 R/M PEN AMBLER DISTRICT 02434 - 372 R/M PENLLYN DISTRICT 02434 - 373 R/M TREWELLYN ESTATE DISTRICT 02434 - 374 R/M WOODED POND DISTRICT 02434 - 375 R/M FOXFIELD RESERVE DISTRICT 02434 - 376 R/M POLO CLUB DISTRICT 02434 - 377 R/M BETHLEHEM DISTRICT 02434 - 378 R/M CEDAR HILL EST DISTRICT 02434 - 379 R/M GWYNEDD RESERVE DISTRICT	101034	03/22/2023 03/22/2023 03/22/2023 03/22/2023 03/22/2023 03/22/2023 03/22/2023 03/22/2023	PECO ENERGY PECO ENERGY PECO ENERGY PECO ENERGY PECO ENERGY PECO ENERGY PECO ENERGY PECO ENERGY PECO ENERGY	PECO PENN AMBLER DISTRICT PECO VILLAGE OF PENNLYN PECO TREWELLYN ESTATES PECO MCKEAN RD/WOODED PON PECO FOXFIELD RESERVE DIST PECO HUNT SEAT DRIVE PECO STREET LIGHT DISTRICT PECO ESTATES OF CEDAR HILL PECO WARREN RD/GWYNEDD RE	37.71 30.55 172.15 41.35		

PECO ENERGY

PECO ENERGY

PECO ENERGY

PECO ENERGY

03/22/2023

03/22/2023

03/22/2023

03/22/2023

04 - FIRE HYDRANT FUND

02434 - 380 R/M GWYNN CREST DISTRICT

02434 - 381 R/M WALNUT FARMS DISTRICT

02434 - 382 R/M GWYNN OAKS DISTRICT

02434 - 383 R/M WISTER WOOD DISTRICT

TIME: 1:10:46PM

LOWER GWYNEDD TOWNSHIP INVOICE HISTORY LIST

1110113. 1.10.40110	1		INVO	ICE HISTORY LIST		
FD. ACCOUNT #	ACCOUNT DESCRIPTION	CHK #	DATE	VENDOR IT	EM DESCRIPTION	ITEM AMOUNT
		FOR	CHECKS D.	ATED FROM 3/1/2023 TO 3/31/2023		
04411 - 360	RENTAL HYDRANT SERVICE	101004	03/22/2023	AMBLER BOROUGH	HYDRANT BILLING	8,448.87
04411 - 360	RENTAL HYDRANT SERVICE	101031	03/22/2023	NORTH WALES WATER AUTHORITY	HYDRANT CAPACITY FEE	10,237.25
05 - RECREATI	ON FUND			тс	DTAL	18,686.12
	REPAIR TOOLS & MACHINERY	101010	03/22/2023		AUTO PARTS/REPAIRS	23.59
	REPAIR TOOLS & MACHINERY	101014	03/22/2023	BERGEY'S, INC.	RADIOS FOR TRACTOR/BOBCAT	815.00
05437 - 370	REPAIR TOOLS & MACHINERY	101045	03/22/2023	COMMPATHS, LLC TURF EQUIPMENT AND SUPPLY COMPANY	TRANS BELT/TORO AREATOR	173.35
05437 - 370	REPAIR TOOLS & MACHINERY	101057	03/31/2023	AUTO PLUS-DOYLESTOWN	OIL FILTERS	21.12
05451 - 153	DISABLITY & LIFE INS.	100955	03/07/2023	STANDARD INSURANCE COMPANY	2/23 LIFE DIS INS	170.77
05451 - 153	DISABLITY & LIFE INS.	101100	03/31/2023	STANDARD INSURANCE COMPANY	APRIL 23 LIFE/AD&D INS	170.77
05451 - 156	HEALTH INSURANCE	100919	03/07/2023	DELAWARE VALLEY HEALTH TRUST	MARCH 2023 HEALTH INS	3,164.79
05451 - 156	HEALTH INSURANCE		03/07/2023	DELAWARE VALLEY HEALTH TRUST	FEB 2023 HEALTH INS	3,189.31
05451 - 200	OFFICE SUPPLIES	101089	03/31/2023	ODP BUSINESS SOLUTIONS, LLC	OFFICE SUPPLIES	14.38
05451 - 200	OFFICE SUPPLIES	101101	03/31/2023	STAPLES		15.36
05451 - 320	COMMUNICATION	100968	03/07/2023	VERIZON	PHONE CHARGES	136.93
05451 - 320	COMMUNICATION		03/07/2023	VERIZON		141.93
05451 - 320	COMMUNICATION	101049	03/22/2023	VERIZON		44.06
05451 - 320	COMMUNICATION	101051	03/22/2023	VERIZON WIRELESS	CELL PHONE SERVICE	66.44
05451 - 340	ADVERTISING & PRINTING	476	03/07/2023	MASTERCARD	MASTER P-CARD	17.50
05453 - 141	PIKE FEST CONTRACTED SRVCS	100910	03/07/2023	BEANIE BOUNCE PARTY RENTALS	AMUSEMENT DEPOSIT FALL FES	T 1,155.00
05453 - 141	PIKE FEST CONTRACTED SRVCS	100954	03/07/2023	SEAN WARREN ROSE	DEPOSIT PHOTO BOOTH	250.00
05454 - 153	DISABILITY & LIFE INS.	100955	03/07/2023	STANDARD INSURANCE COMPANY	2/23 LIFE DIS INS	285.40
05454 - 153	DISABILITY & LIFE INS.	101100	03/31/2023	STANDARD INSURANCE COMPANY	APRIL 23 LIFE/AD&D INS	399.25
05454 - 156	HEALTH INSURANCE	100919	03/07/2023	DELAWARE VALLEY HEALTH TRUST	MARCH 2023 HEALTH INS	3,164.79
05454 - 156	HEALTH INSURANCE		03/07/2023	DELAWARE VALLEY HEALTH TRUST	FEB 2023 HEALTH INS	3,189.31

ГIME: 1:10:46PM

LOWER GWYNEDD TOWNSHIP INVOICE HISTORY LIST PAGE: 14

FD. ACCOUNT # ACCOUNT DESCRIPTION

CHK # DATE VENDOR

ITEM DESCRIPTION

ITEM AMOUNT

FOR CHECKS DATED FROM 3/1/2023 TO 3/31/2023

05454 - 221	ATHLETIC FIELD MAINTENANCE	101019	03/22/2023	FISHER & SON CO. INC.	FERTILIZERS	6,247.60
05454 - 238	CLOTHING & UNIFORMS	100940	03/07/2023	MITCHELL KULP	WORK PANTS	37.98
05454 - 238	CLOTHING & UNIFORMS	101001	03/22/2023	A & A SALES ASSOCIATES, LLC	UNIFORMS	750.00
05454 - 238	CLOTHING & UNIFORMS	101064	03/31/2023	DANIEL FANTINI	WORK BOOTS	279.99
05454 - 238	CLOTHING & UNIFORMS	101085	03/31/2023	MITCHELL KULP	WORK PANTS	47.96
05454 - 320	COMMUNICATION	101051	03/22/2023	VERIZON WIRELESS	CELL PHONE SERVICE	39.63
05454 - 361	UTILITIES	100945	03/07/2023	PECO ENERGY	PECO MATHER RD	34.98
05454 - 361	UTILITIES		03/07/2023	PECO ENERGY	PECO PENLLYN PARKSHED	124.54
05454 - 361	UTILITIES	101034	03/22/2023	PECO ENERGY	PECO 409R OLD PENLLYN PIKE	21.19
05454 - 361	UTILITIES		03/22/2023	PECO ENERGY	PECO CAMBRIDGE DR/WELSH RD	28.44
05454 - 361	UTILITIES		03/22/2023	PECO ENERGY	PECO PENLLYN PLAYGROUND	30.02
05454 - 361	UTILITIES		03/22/2023	PECO ENERGY	PECO WISTER AVE	30.74
05454 - 361	UTILITIES		03/22/2023	PECO ENERGY		58.87
05454 - 361	UTILITIES		03/22/2023	PECO ENERGY	PECO PENLLYN PARK/GWYNEDD AVI	60.39
05454 - 361	UTILITIES		03/22/2023	PECO ENERGY	PECO 409 OLD PENLLYN PK	147.64
05454 - 361	UTILITIES		03/22/2023	PECO ENERGY	PECO PENLLYN WOODS TREWELLYN	919.43
05454 - 361	UTILITIES	101092	03/31/2023	PECO ENERGY	PECO MATHER ROAD	34.98
05454 - 361	UTILITIES		03/31/2023	PECO ENERGY	PECO PENLLYN PARKSHED	117.41
05454 - 373	PARK BUILDING MAINTENANCE	101105	03/31/2023	TUSTIN GROUP, LLC	PENLLYN WOODS ALARM MONITORI	45.00
05454 - 373	PARK BUILDING MAINTENANCE		03/31/2023	TUSTIN GROUP, LLC	PENLLYN WOODS ALARM MONITORI	45.00
05454 - 373	PARK BUILDING MAINTENANCE		03/31/2023	TUSTIN GROUP, LLC	PENLLYN WOODS ALARM MONITORI	45.00
05454 - 373	PARK BUILDING MAINTENANCE		03/31/2023	TUSTIN GROUP, LLC	PENLLYN WOODS ALARM MONITORI	45.00
05454 - 373	PARK BUILDING MAINTENANCE		03/31/2023	TUSTIN GROUP, LLC	PENLLYN WOODS ALARM MONITORI	45.00
05454 - 373	PARK BUILDING MAINTENANCE		03/31/2023	TUSTIN GROUP, LLC	PENLLYN WOODS ALARM MONITORI	45.00

ГІМЕ: 1:10:46PM

FD. ACCOUNT # ACCOUN

LOWER GWYNEDD TOWNSHIP **INVOICE HISTORY LIST**

ACCOUNT #	ACCOUNT DESCRIPTION	CHK #	DATE	VENDOR	ITEM DESCRIPTION	ITEM A	AMOUNT
FOR CHECKS DATED FROM 3/1/2023 TO 3/31/2023							
05454 - 373]	PARK BUILDING MAINTENANCE	101105	03/31/2023	TUSTIN GROUP LLC	PENNLYN WOODS ALARM MON	VITORJ	45.00

	US IS THAN DOLDING MAINTENANCE	101105	05/51/2025	TUSTIN GROUP, LLC	I SINILI N WOODS ALARM MONITOR	45.00
	05454 - 373 PARK BUILDING MAINTENANCE	101107	03/31/2023	W. W. GRAINGER, INC	AIR FILTERS	39.96
	05454 - 380 RENTALS - EQUIPMENT	101072	03/31/2023	GEORGE ALLEN PORTABLE TOILETS, INC.	PORT A POTTY SERVICE	235.00
	05454 - 380 RENTALS - EQUIPMENT		03/31/2023	GEORGE ALLEN PORTABLE TOILETS, INC.	PORT A POTTY SERVICES	235.00
	05454 - 380 RENTALS - EQUIPMENT		03/31/2023	GEORGE ALLEN PORTABLE TOILETS, INC.		235.00
	05454 - 380 RENTALS - EQUIPMENT		03/31/2023	GEORGE ALLEN PORTABLE TOILETS, INC.		235.00
	05454 - 460 CONFERENCE, TRAINING	100915	03/07/2023	COMMONWEALTH OF PENNSYLVANIA	PESTICIDE EXAM FEES	200.00
	05454 - 460 CONFERENCE, TRAINING	100925	03/07/2023	FISHER & SON CO. INC.	LANDSCAPE SEMINAR	350.00
	05454 - 460 CONFERENCE, TRAINING	101033	03/22/2023	PA TURNPIKE TOLL BY PLATE	TOLLS	31.80
	05454 - 460 CONFERENCE, TRAINING	101084	03/31/2023	MCPWA	MCPWA DUES	75.00
	05454 - 720 REPAIRS & IMPROVEMENT	100905	03/07/2023	ALLIED LANDSCAPE SUPPLY	GRASS SEED/MULCH	284.00
	05454 - 720 REPAIRS & IMPROVEMENT	100934	03/07/2023	HOME DEPOT CREDIT SERVICES	BUILDING SUPPLIES/TOOLS	1,900.27
	05454 - 720 REPAIRS & IMPROVEMENT	100950	03/07/2023	RICHARD H. LUTZ & SONS INC.	TOPSOIL	174.00
	05454 - 720 REPAIRS & IMPROVEMENT		03/07/2023	RICHARD H. LUTZ & SONS INC.		174.00
	05454 - 720 REPAIRS & IMPROVEMENT		03/07/2023	RICHARD H. LUTZ & SONS INC.		290.00
	05454 - 720 REPAIRS & IMPROVEMENT	101020	03/22/2023	G. M. DECK & SONS	BUILDING SUPPLIES	9.99
	05454 - 720 REPAIRS & IMPROVEMENT	101078	03/31/2023	HOME DEPOT CREDIT SERVICES	BUILDING SUPPLIES/TOOLS	41.38
	05486 - 354 WORKER'S COMPENSATION	100920	03/07/2023	DELAWARE VALLEY WORKERS'	1/23 WORKERS COMP	1,984.13
	05487 - 157 HEALTH CONTINGENCY	100924	03/07/2023	FIRSTLABORATORIES, INC.	DRUG SCREENING	155.70
					TAL 3	2,586.07
- 80	SEWER FUND					
	08404 - 310 LEGAL SERVICE	101008	03/22/2023	ATC GROUP SERVICES, LLC	ENGINEERING SERVICES	2,720.00
	08429 - 220 OPERATING SUPPLIES	100937	03/07/2023	KONICA MINOLTA BUSINESS SOLUTIONS U	ISCOMPUTER MAINTENANCE	663.30
	08429 - 220 OPERATING SUPPLIES	101005	03/22/2023	AMBLER BOROUGH	TENNIS AVE SEWER FLOW	6,789.25
	08429 - 220 OPERATING SUPPLIES	101020	03/22/2023	G. M. DECK & SONS	BUILDING SUPPLIES	35.96

TIME: 1:10:46PM

LOWER GWYNEDD TOWNSHIP INVOICE HISTORY LIST

111VIE. 1.10.40PN	4			ICE HISTORY LIST		
FD. ACCOUNT #	ACCOUNT DESCRIPTION	CHK #	DATE	VENDOR	ITEM DESCRIPTION	ITEM AMOUNT
		FOR	CHECKS D	ATED FROM 3/1/2023 TO 3/31/2023		
08429 - 220	OPERATING SUPPLIES	101027	03/22/2023	KONICA MINOLTA BUSINESS SOLUTION	S US.	83.00
08429 - 220	OPERATING SUPPLIES	101032	03/22/2023	NORTH WALES WATER AUTHORITY	PA ONE CALL	1,344.00
08429 - 220	OPERATING SUPPLIES	101081	03/31/2023	KONICA MINOLTA BUSINESS SOLUTION	S US. SHAREPOINT LICENSES	62.00
08429 - 220	OPERATING SUPPLIES	101098	03/31/2023	RICOH USA INC	COPIER SERVICES	43.95
08429 - 238	UNIFORMS	101001	03/22/2023	A & A SALES ASSOCIATES, LLC	UNIFORMS	647.29
08429 - 238	UNIFORMS	101029	03/22/2023	MICHAEL A McCARTHY	WORK BOOTS	34.52
08429 - 238	UNIFORMS	101062	03/31/2023	CLINTON SNYDER	BOOTS	58.75
08429 - 238	UNIFORMS	101102	03/31/2023	STEPHEN ALEX WELSH	WORK BOOTS	75.00
08429 - 300	AMBLER WASTEWATER TREATMT	101060	03/31/2023	BOROUGH OF AMBLER	Q1 2023 OPERATING ALLOCATIO	N 264,828.29
08429 - 320	COMMUNICATIONS	100968	03/07/2023	VERIZON	PHONE CHARGES	31.88
08429 - 320	COMMUNICATIONS		03/07/2023	VERIZON		32.26
08429 - 320	COMMUNICATIONS		03/07/2023	VERIZON		34.47
08429 - 320	COMMUNICATIONS		03/07/2023	VERIZON		37.26
08429 - 320	COMMUNICATIONS	101049	03/22/2023	VERIZON		32.26
08429 - 320	COMMUNICATIONS		03/22/2023	VERIZON		36.65
08429 - 320	COMMUNICATIONS		03/22/2023	VERIZON		36.65
08429 - 320	COMMUNICATIONS	101051	03/22/2023	VERIZON WIRELESS	CELL PHONE SERVICE	291.63
08429 - 320	COMMUNICATIONS	101106	03/31/2023	VERIZON	PHONE CHARGES	32.26
08429 - 320	COMMUNICATIONS		03/31/2023	VERIZON		34.77
08429 - 360	PUBLIC UTILITY SERVICES	100945	03/07/2023	PECO ENERGY	PECO RAILROAD AVE	32.36
08429 - 360	PUBLIC UTILITY SERVICES		03/07/2023	PECO ENERGY	PECO NORRISTOWN RD/TENNIS	AVE 506.56
08429 - 360	PUBLIC UTILITY SERVICES	101034	03/22/2023	PECO ENERGY	PECO SUMNEYTOWN PIKE	39.80
08429 - 360	PUBLIC UTILITY SERVICES		03/22/2023	PECO ENERGY	PECO WELSH RD PUMP STATION	965.30
08429 - 360	PUBLIC UTILITY SERVICES	101088	03/31/2023	NORTH WALES WATER AUTHORITY	WATER SERVICES	13.08
		101088				

ГІМЕ: 1:10:46PM

FD. AC

LOWER GWYNEDD TOWNSHIP INVOICE INSTODY I IST

E: 1:10:46PN	Л		INVO	ICE HISTORY LIST		
ACCOUNT #	ACCOUNT DESCRIPTION	CHK #	DATE	VENDOR	ITEM DESCRIPTION	ITEM AMOUNT
		FOR	CHECKS DA	ATED FROM 3/1/2023 TO 3/31/2023		
08429 - 360	PUBLIC UTILITY SERVICES	101088	03/31/2023	NORTH WALES WATER AUTHORITY	WATER SERVICES	13.08
08429 - 360	PUBLIC UTILITY SERVICES		03/31/2023	NORTH WALES WATER AUTHORITY		13.08
08429 - 360	PUBLIC UTILITY SERVICES	101092	03/31/2023	PECO ENERGY	PECO RAILROAD AVE/MATHERS R	31.33 D
08429 - 360	PUBLIC UTILITY SERVICES		03/31/2023	PECO ENERGY	PECO NORRISTOWN RD/TENNIS A	VE 363.70
08429 - 371	REPAIR/MAINT PUMPING STATIONS	101035	03/22/2023	PENN DETROIT DIESEL ALLISON, LLC	PUMP STATION MAINTENANCE	371.00
08429 - 371	REPAIR/MAINT PUMPING STATIONS		03/22/2023	PENN DETROIT DIESEL ALLISON. LLC		371.00
08429 - 371	REPAIR/MAINT PUMPING STATIONS	101093	03/31/2023	PENN DETROIT DIESEL ALLISON. LLC	WELSH RD PUMP STATION MAINT	EN, 443.00
08429 - 373	REP/MNT VEHICLES, EQUIPMENT	100908	03/07/2023	AUTO PLUS-DOYLESTOWN	ANTI-FREEZE	35.59
08429 - 373	REP/MNT VEHICLES, EQUIPMENT	100918	03/07/2023	DEL-VAL INTERNATIONAL TRUCKS, INC	TRUCK 25 INSPECTION	53.00
08429 - 373	REP/MNT VEHICLES, EQUIPMENT	100942	03/07/2023	NYCO CORPORATION	HYDRAULIC HOSES/PARTS	85.66
08429 - 373	REP/MNT VEHICLES, EQUIPMENT	100963	03/07/2023	TRACTOR TOPCO, LLC	HYRAULIC FLUID	36.55
08429 - 373	REP/MNT VEHICLES, EQUIPMENT	100967	03/07/2023	VECCHIONE FLEET & TIRE SERVICE	SCRAP TIRE/VALVE	381.81
08429 - 373	REP/MNT VEHICLES, EQUIPMENT	101014	03/22/2023	COMMPATHS, LLC	RADIOS FOR TRACTOR/BOBCAT	815.00
08429 - 373	REP/MNT VEHICLES, EQUIPMENT	101017	03/22/2023	DEL-VAL INTERNATIONAL TRUCKS, INC	BRAKE REPAIR	638.16
08429 - 373	REP/MNT VEHICLES, EQUIPMENT	101020	03/22/2023	G. M. DECK & SONS	BUILDING SUPPLIES	8.49
08429 - 373	REP/MNT VEHICLES, EQUIPMENT	101044	03/22/2023	TRACTOR TOPCO, LLC	BUCKET TRUCK REPAIR	305.73
08429 - 373	REP/MNT VEHICLES, EQUIPMENT	101075	03/31/2023	GRANTURK EQUIPMENT CO.	JOYSTICK/THROTTLE SWITCH	5,477.74
08429 - 450	CONTRACTED SERVICES	100904	03/07/2023	ALLEN J. FEDEZKO	PEST CONTROL	262.50
08429 - 450	CONTRACTED SERVICES	100913	03/07/2023	BUCKS COUNTY WATER & SEWER AUTH	ORI FEB 2023 BCWSA SERVICES	4,300.00
08429 - 450	CONTRACTED SERVICES	101013	03/22/2023	BUCKS COUNTY WATER & SEWER AUTH	ORI ^{BCWSA SERVICES}	4,300.00
08486 - 354	WORKER'S COMPENSATN CNTRB	100920	03/07/2023	DELAWARE VALLEY WORKERS'	1/23 WORKERS COMP	330.68
08487 - 153	DISABILITY & LIFE INS.	100955	03/07/2023	STANDARD INSURANCE COMPANY	2/23 LIFE DIS INS	-86.88
08487 - 153	DISABILITY & LIFE INS.	101100	03/31/2023	STANDARD INSURANCE COMPANY	APRIL 23 LIFE/AD&D INS	710.47
08487 - 156	HEALTH INSURANCE	100919	03/07/2023	DELAWARE VALLEY HEALTH TRUST	MARCH 2023 HEALTH INS	5,368.19

ГІМЕ: 1:10:46PM

LOWER GWYNEDD TOWNSHIP INVOICE HISTORY LIST

TIME: 1:10:46PN	M		INVO	ICE HISTORY LIST		
FD. ACCOUNT #	ACCOUNT DESCRIPTION	CHK #	DATE	VENDOR	TEM DESCRIPTION	ITEM AMOUNT
		FOR	CHECKS D.	ATED FROM 3/1/2023 TO 3/31/2023		
08487 - 156	HEALTH INSURANCE	100919	03/07/2023	DELAWARE VALLEY HEALTH TRUST	FEB 2023 HEALTH INS	7,889.46
08487 - 157	HEALTH CONTINGENCY FUND	100924	03/07/2023	FIRSTLABORATORIES, INC.	DRUG SCREENING	51.90
09 - SEWER C	APITAL RESERVE			T	OTAL	312,112.74
09439 - 000	INFRASTRUCTURE REBUILDING	100930	03/07/2023	GILMORE & ASSOCIATES	ENGINEERING SERVICES	2,480.00
09439 - 000	INFRASTRUCTURE REBUILDING	101074	03/31/2023	GILMORE & ASSOCIATES		2,890.00
	RESERVE FUND				OTAL	5,370.00
	IMPROVEMENT TO TWP. PROPERTIES	100930	03/07/2023	GILMORE & ASSOCIATES	ENGINEERING SERVICES	67.50
30409 - 721	IMPROVEMENT TO TWP. PROPERTIES	101074	03/31/2023	GILMORE & ASSOCIATES		202.50
30439 - 300	PROFESSIONAL SERVICES	100930	03/07/2023	GILMORE & ASSOCIATES		2,332.50
30439 - 300	PROFESSIONAL SERVICES	101054	03/31/2023	21ST CENTURY MEDIA NEWSPAPER, LLC	ADVERTISING	2,080.04
30439 - 300	PROFESSIONAL SERVICES	101074	03/31/2023	GILMORE & ASSOCIATES	ENGINEERING SERVICES	2,730.00
30439 - 721	OLD BETHLEHEM PIKE CULVERT	100930	03/07/2023	GILMORE & ASSOCIATES		848.29
30439 - 722	PEDESTRIAN BRIDGES	101074	03/31/2023	GILMORE & ASSOCIATES		450.00
30454 - 600	PARK IMPROVEMENTS	100912	03/07/2023	BOWMAN CONSULTING GROUP, LTD.	TRAFFIC ENGINEERING	11.95
30454 - 600	PARK IMPROVEMENTS	100930	03/07/2023	GILMORE & ASSOCIATES	ENGINEERING SERVICES	3,720.00
30454 - 600	PARK IMPROVEMENTS	101012	03/22/2023	BOWMAN CONSULTING GROUP, LTD.	TRAFFIC ENGINEERING SERVICE	S 495.00
30454 - 600	PARK IMPROVEMENTS	101011	03/22/2023	BOWMAN CONSULTING GROUP, LTD.		620.00
30454 - 600	PARK IMPROVEMENTS	101061	03/31/2023	BOWMAN CONSULTING GROUP, LTD.		155.00
30454 - 600	PARK IMPROVEMENTS	101074	03/31/2023	GILMORE & ASSOCIATES	ENGINEERING SERVICES	10,472.91
	ATER MANAGEMENT			Т	OTAL	24,185.69
	COMPLIANCE REQUIREMENTS	100930	03/07/2023	GILMORE & ASSOCIATES	ENGINEERING SERVICES	2,453.72
31446 - 001	COMPLIANCE REQUIREMENTS	101074	03/31/2023	GILMORE & ASSOCIATES		805.58

TIME: 1:10:46PM

LOWER GWYNEDD TOWNSHIP **INVOICE HISTORY LIST**

11141L. 1.10.401 M				ICE HISTORY LIST		
FD. ACCOUNT #	ACCOUNT DESCRIPTION	CHK #	DATE	VENDOR	ITEM DESCRIPTION	ITEM AMOUNT
		FOR	CHECKS D.	ATED FROM 3/1/2023 TO 3/31/2023		
31446 - 101	SWM PROJECTS	101074	03/31/2023	GILMORE & ASSOCIATES	ENGINEERING SERVICES	1,267.50
33 - TRAFFIC IM	PACT FUND				TOTAL	4,526.80
33402 - 400	TRAFFIC ACT 209 STUDY	100912	03/07/2023	BOWMAN CONSULTING GROUP, LTD.	TRAFFIC ENGINEERING	959.66
33402 - 400	TRAFFIC ACT 209 STUDY		03/07/2023	BOWMAN CONSULTING GROUP, LTD.		962.50
33402 - 400	TRAFFIC ACT 209 STUDY	101012	03/22/2023	BOWMAN CONSULTING GROUP, LTD.	TRAFFIC ENGINEERING SERVICE	ES 3,345.31
33402 - 400	TRAFFIC ACT 209 STUDY		03/22/2023	BOWMAN CONSULTING GROUP, LTD.		3,482.50
33402 - 400	TRAFFIC ACT 209 STUDY	101061	03/31/2023	BOWMAN CONSULTING GROUP, LTD.		425.00
33402 - 400	TRAFFIC ACT 209 STUDY		03/31/2023	BOWMAN CONSULTING GROUP, LTD.		1,708.14
33433 - 200	MULTIMODAL PHASE 2 EXPENSE	100912	03/07/2023	BOWMAN CONSULTING GROUP, LTD.	TRAFFIC ENGINEERING	12,305.00
33433 - 200	MULTIMODAL PHASE 2 EXPENSE	101000	03/22/2023	21ST CENTURY MEDIA NEWSPAPER, LLC	ADVERTISING	827.02
33433 - 200	MULTIMODAL PHASE 2 EXPENSE	101011	03/22/2023	BOWMAN CONSULTING GROUP, LTD.	TRAFFIC ENGINEERING SERVICE	ES 725.00
33433 - 200	MULTIMODAL PHASE 2 EXPENSE	101012	03/22/2023	BOWMAN CONSULTING GROUP, LTD.		6,935.00
33433 - 200	MULTIMODAL PHASE 2 EXPENSE	101026	03/22/2023	KAPLIN STEWART MELOFF REITER & ST	EIN-LEGAL SERVICES	2,128.50
33433 - 200	MULTIMODAL PHASE 2 EXPENSE	101061	03/31/2023	BOWMAN CONSULTING GROUP, LTD.	TRAFFIC ENGINEERING SERVICE	ES 15,472.50
33439 - 000	INFRASTRUCTURE REBUILDING	100912	03/07/2023	BOWMAN CONSULTING GROUP, LTD.	TRAFFIC ENGINEERING	1,955.00
33439 - 000	INFRASTRUCTURE REBUILDING	101011	03/22/2023	BOWMAN CONSULTING GROUP, LTD.	TRAFFIC ENGINEERING SERVICE	ES 403.38
33439 - 000	INFRASTRUCTURE REBUILDING	101012	03/22/2023	BOWMAN CONSULTING GROUP, LTD.		1,715.00
33439 - 000	INFRASTRUCTURE REBUILDING	101061	03/31/2023	BOWMAN CONSULTING GROUP, LTD.		1,280.00
				-	TOTAL	54,629.51
61 - OPEB FUNE)					
61487 - 100	OPEB PENSION BENEFIT	101021	03/22/2023	GARY O'CONNOR	POST RETIREMENT MEDICAL BE	NEF] 200.00
61487 - 100	OPEB PENSION BENEFIT	101039	03/22/2023	REX WILKINSON		453.26
61487 - 100	OPEB PENSION BENEFIT	101053	03/22/2023	WALTER WEST		200.00
					TOTAL	853.26

ГІМЕ: 1:10:46PM

FD. ACCOUNT # ACCOUNT DESCRIPTION

LOWER GWYNEDD TOWNSHIP INVOICE HISTORY LIST

CHK # DATE

PAGE: 20

ITEM AMOUNT

VENDOR ITEM DESCRIPTION

FOR CHECKS DATED FROM 3/1/2023 TO 3/31/2023

GRAND TOTAL: 916,061.71

Page 1 of 4

march



3/7/23

Statement

Account Name:	BILLING ACCOUNT 030522	Card Number:	xxxx-xxxx-xxxx-0522
Company Name:	LOWER GWYNEDD TOWNSHIP	Account Limit:	\$ 20,000.00
Employee ID:	772190000032397	Available Credit:	\$ 15,946.07
Statement Date (MM/DD/YYYY)	: 02/27/2023	Currency:	U.S. DOLLAR
Payment Due Date (MM/DD/YY	YY): 03/26/2023		
Statement Summary:		· · · · · · · ·	

Report any items which do not agree with your records within 30 days of the statement date.

Previous Balance:	\$ 5,350.50
Payments:	\$ -5,350.50
Adjustments:	\$ 0.00
Net Purchases:	\$ 4,053.93
Cash Advance:	\$ 0.00
Fees:	\$ 0.00
Other Charges:	\$ 0.00
New Account Balance:	\$ 4,053.93

Transaction Summary:

Trans Date	Posting Date Trans ID	Description		Pre-Tax Amoun Auth #		Trans Amount
Card Number	xxxx-xxxx-xxxx-(0522 BILLING ACCOUNT 030522				
02/06	02/06 458623047	AUTOMATIC PYMT RECEIVED		\$ -5,350.50	\$ 0.00	\$ -5,350.50
			TOTAL CREDITS TOTAL DEBITS	xxxx-xxxx-xxxx-0 xxxx-xxxx-xxxx-0		\$ -5,350.50 \$ 0.00
Card Number	xxxx-xxxx-xxxx-6	3350 FEIGHT-HICKS, SANDI L		•		
02/01	02/02 458345919	PAYPAL WECONSERVE 4029357733 PA	01461.00	1 \$ 35.00 027985	\$ 0.00	\$ 35.00 🗸
02/01	02/02 458345843	PAYPAL WECONSERVE 4029357733 PA	01461.00	\$ 35.00 / 062498	\$ 0.00	\$ 35.00 V
02/02	02/03 458450021	GREENDISK INC 425-3928700 WA	01461.00	\$ 330.14 / 064354	\$ 19.81 (e)	\$ 349.95 🗸
			TOTAL CREDITS	xxxx-xxxx-xxxx-6; xxxx-xxxx-xxxx-6;		\$ 0.00 \$ 419.95
Card Number	xxxx-xxxx-xxxx-2	252 KENNY, PAUL D				
02/07	02/08 459131399	SQ PA DUI ASSOCIATION 877-417-4551	^{ра} 01410.2.	\$ 90.00 2 2 026091	\$ 0.00	\$ 90.00 V
02/08	02/09 459314616	WPY GRACIE UNIVERSITY 855-999-372	о 1410. 44	\$ 1,200.00 D 055077	\$ 0.00	\$ 1,200.00
02/22	02/24 461540022	FASTSIGNS WILLOW GROVE PA	01410.44	\$ 957.08 011472	\$ 57.42 (e)	\$ 1,014.50

			TOTAL DEBITS xxxx->	(XXX-XXXX-22	52	\$ 2,304.50
Card Number	* ****	1975 WORMAN, JAMIE P.				
01/31	02/01 458153854	UNIFORM CONSTRUCTION U 888	12236837 PA 01235.10D	\$ 1,108.02 065344	\$66.48 (e)	\$ 1,174.50 🗸
02/07	02/08 459131400	PML 7172369469 PA	01414.460	\$ 45.00 056351	\$ 0.00	^{\$ 45.00} V
02/21	02/22 461258516	EIG CONSTANTCONTACT.CO 855	-2295506 MA 01400.316#52.57 05451.340#17.50	5 \$ 70.00 028038	\$ 0.00	^{\$ 70.00} レ
				xxx-xxxx-49		\$ 0.00
ard Number	xxxx-xxxx-xxxx-3	1833 ZOLLERS, FRED	TOTAL DEBITS xxxx->	xxx-xxxx-49	75	\$ 1,289.50
02/23	02/24 461540023	LOWES #01669 LANSDALE PA	01430.220	\$ 39.98 065254	\$ 0.00	\$ 39.98 V
			TOTAL CREDITS XXXX-*	xxx-xxx-38	33	\$ 0.00

TOTAL CREDITS xxxx-xxxx-xxxx-2252

٠,

 OTAL CREDITS
 xxxx-xxxx-xxxx-3833
 \$ 0.00

 TOTAL DEBITS
 xxxx-xxxx-xxxx-3833
 \$ 39.98

Page 2 of 4

\$ 0.00

VENDOR #	NAME	ADDRESS	СІТҮ	ST	ZIP
3915	MONTGOMERY COUNTY PLANNING COMMISSION	P.O. BOX 311	NORRISTOWN	PA	19404-0311
3916	THE PHILADELPHIA INQUIRER	PO BOX 13942	PHILADELPHIA	PA	19101-3942
3917	PROSPECT ACQUISITIONS LP	404 N. SUMNEYTOWN PIKE	NORTH WALES	PA	19454
3918	SALVATORE S. PAONE	P.O. BOX 280	SPRING HOUSE	PA	19477
3919	MONTGOMERY COUNTY TREASURER				
3920	RICHTER DRAFTING AND OFFICE SUPPLY CO., INC.	757 ROUTE 113	SOUDERTON	PA	18964
3921	EACR INC.	P.O. BOX 398	LAKEWOOD	NJ	08701



1130 N. BETHLEHEM PIKE • P.O. BOX 625 • SPRING HOUSE, PA 19477-0625 • 215-646-5302 • FAX 215-646-3357 www.lowergwynedd.org

Finance Memorandum

Date: April 20, 2023

To: Mimi Gleason, Township Manager

From: Finance Department

Re: March 2023 Financial Statements

Attached are the Township's March 2023 YTD Budget Report and Balance Sheet.

The following are some highlights we wish to bring to your attention:

- Bank Accounts have been updated on the attached Balance Sheet to match the new banks for Truist and WSFS which acquired BB&T and Beneficial.
- The 2023 budget includes a transfer of \$600,000 from the General Fund Acct. 01-492-300 to the Capital Reserve Fund Acct. 30-392-010. This transfer was made in the month of March with available funds through the Due To / Due From accounts.
- On March 1, 2023, this year's liquid fuels state allocation of \$368,867.51 was received from the Commonwealth which was higher than the budgeted amount of \$363,634 by \$5,233.
- An audit of the Liquid Fuels Tax Fund was conducted by the Commonwealth of Pennsylvania, Department of the Auditor General, in November of 2022. We were notified, in March 2023, of an audit finding pertaining to the 2021 Milling and Paving Project, which resulted in \$20, 375.00 of disallowed liquid fuels expenditures. The best practice would be to submit the project completion report timely to avoid this type of error, which we will be implementing moving forward. The disallowed expenditures were for the installation of ADA curb ramps and adjustment of manhole rim elevations. The Commonwealth directed us to transfer \$20,375.00 from the General Fund to the Liquid Fuels Tax Fund. This was completed on March 23, 2023. Proof of the reimbursement was submitted to the Commonwealth.
- The annual payment to Central Montgomery County SWAT was higher than the budget by \$500. (\$3,500 budget vs. \$4,000 actual) We anticipate the payment being lower next year.
- The annual budget did not include Social Security and Medicare payroll taxes for the Snow/Ice Removal Wages and underestimated them for the Wastewater Wages in the sewer fund. We will review all Social Security and Medicare payroll taxes for possible budget amendments later this year.



1130 N. BETHLEHEM PIKE • P.O. BOX 625 • SPRING HOUSE, PA 19477-0625 • 215-646-5302 • FAX 215-646-3357 www.lowergwynedd.org

- The Finance Department has been working diligently preparing documents for the Township Auditors. We are happy to report that we are well ahead compared to last year. To date we have responded to all audit requests. The Auditors have stated they are still on schedule for the May 9th meeting for the Financial Statement presentation.
- The MUNIS "TEST" upgrade/conversion to the cloud was completed on March 20th and 21st. Most of the process went smoothly, however some glitches resulted which Tyler systems is still working on. We are still anticipating to go live on June 9th as previously planned.
- Sewer AR Balance Update First Reported in Dec 2022 In preparation for this year's audit (2022), it came to our attention that our Sewer AR balance does not reconcile with the balance held by Bucks County Water and Sewer. We have made progress on this reconciliation, but much more work is needed. The work is very tedious but we have been able to identify where the reports do not match and have provided this information to BCWSA, who is working on their side to determine if their reports need adjusting or if we need to post additional Journal entries. We will continue working with BCWSA over the next several months to move the project forward. We have updated our reconciliation to include February of 2023, and reported the accounts which do not reconcile to BCWSA. We will continue to report on our progress in the next and future Finance Reports. We are optimistic and hopeful that this will get resolved and a new procedure deployed to better ensure that the balances reconcile going forward on a regular basis.
- All cash account reconciliations are current.
- 01-310-100 Real Estate Transfer Taxes collected through March totaled \$299,534 compared to \$188,790 last March. This revenue source is unpredictable from month to month and at this time we believe the full budgeted amount of \$650,000 will be collected.
- 01-310-210 Earned Income Taxes collected through March totaled \$1,275,580 compared to \$733,489 last year the same period.
- Subdivision and Land Development activity was minimal in March.
- All other Revenues and Expenditures for March are consistent with previous years.

Balance Sheet

mhaldeman	13:00	Lower Gwynedd Township BALANCE SHEET FOR 2023 3		
FUND: 01	GENERAL FUND		NET CHANGE FOR PERIOD	ACCOUNT BALANCE
SSETS				
ISSETS	$\begin{array}{cccccccccccccccccccccccccccccccccccc$	PLGIT 1318265 (OLD 131805) TRUIST 5315 (OLD BB&T 5315) WSFS ESCROW 2703 (OLD BNFCL) TRUIST PAYROLL (OLD BB&T 6363) 19-03 HUNT SEAT DR SUBDIVISION STURGIS HOMES, LLC PI ACTS RETIREMENT LIFE COMM. SPARANGO CONSTRUCTION CO. 20-01 JANSSEN RESEARCH GWIN AYRE RESIDENTS ASSOC. PSA 300 BROOKSIDE COMMERCIAL/PSA 20-03 SISTERS OF MERCY 20-04 ACTS SKILLED NURSING DIONEISHA D. JOELL 10-10 P/I 60-39 GWYNEDD WALK/FAIRLANDS UNIFIED 1050, LLC 60-40 1309 CEDAR HILL ROAD SITE WORK 513 PENLLYN PIKE LOT #2 FOULKEWAYS "S" UNITS - P/I ROMAN MURAT/PRECISION WATCHES GODDARD SCHOOL 776 JOHNS LN SUBDIVISION GLIBERT STEVEN REX/PUNCH LIST 509 PENLLYN PIKE/PUNCHLIST 509 PENLLYN PIKE/PUNCHLIST ST. CHARLES BORROMEO SEMINARY TYLER MEVES AGS BUILDERS & CONTRACTORS 5 GYPSIAN WAY/PUNCHLIST ONLY HARTH BLDRS 812 N. BETHLEHEM 22-02 1501 CEDAR HILL SUB 1058 TREWELLYN AVE PUNCHLIST 7 GYPSIAN WAY GODDARD SCHOOL P/I ONLY WISSAHICKON MIDDLE SCHOOL ROTELLE DEV/745 TENNIS AVE DESANTIS/6 GYPSIAN WAY 125 GYSPY HILL RD/2 GYPSIAN WISSAHICKON HS TURF FIELDS 1013 EVANS ROAD/PSA 1417 SUMNEYTOWN PIKE/PSA 509 PENLLYN PIKE/AS BUILT 177 SCHOOL HOUSE LANE 22-06 WSD TURF FIELD CU 22-05 1500 CEDAR HILL RD 7-LOT 801 NORRISTOWN ROAD 1216 HUNT SEAT DRIVE TCO 1501 LATCHSTRING LANE GWYNEDD MERCY HS BLD EXPANSION 1412 EVANS ROAD PSA	$\begin{array}{c} -599,827.45\\289,579.04\\-82.50\\-53,050.70\\31\\21\\03\\01\\16.72\\00\\11\\16.72\\00\\11\\18\\41\\22\\16\\00\\21\\02\\32\\41\\00\\32\\41\\00\\83.30\\00\\21\\22\\66\\32\\22.64\\07\\02\\65\\07\\01\\22\\22\\49.65\\07\\01\\22\\22\\49.65\\07\\01\\22\\22\\49.65\\07\\01\\21\\22\\00\\01\\22\\22\\49.65\\07\\01\\21\\21\\21\\21\\21\\21\\21\\21\\21\\21\\21\\21\\21$	$\begin{array}{c} 2,983,098.17\\ 521,827.20\\ 816,321.82\\ 108,461.38\\ 3,546.06\\ 5,008.42\\ 8.27\\ 196,890.04\\ 2,482.28\\ 9,004\\ 2,482.219\\ 9,844.25\\ 5,366.77\\ 3,840.096\\ 5,005.34\\ 863.68\\ 381,6821.37\\ 18,803.31\\ 5,004.497\\ 15,501.185\\ 266.342\\ 1,500.97\\ 2,025.945\\ 1,500.97\\ 2,025.945\\ 5,002.47\\ 584,695.11\\ 1,505.94\\ 5,002.47\\ 584,695.11\\ 1,545.61\\ 100.179\\ 5,001.79\\ 4,389.422\\ 1,500.49\\ 33.000.79\\ 1,500.49\\ 3,000.79\\ 1,500.61\\ 923.15\\ 1,500.461\\ 923.15\\ 1,500.461\\ 923.15\\ 1,500.461\\ 1,500.461\\ 1,500.461\\ 1,500.461\\ 1,500.49\\ 3,000.79\\ 1,500.61\\ 1,500.461\\ 1,500.49\\ 3,000.261\\ 1,500.461\\ 1,500.461\\ 1,500.461\\ 1,500.49\\ 3,000.461\\ 1,500.$

a tyler erp solution

|P 1 |glbalsht 04/20/2023 13:00 mhaldeman

|Lower Gwynedd Township |BALANCE SHEET FOR 2023 3

	L FUND		NET CHANGE FOR PERIOD	ACCOUNT
ASSETS				
0110 0110 0110 0110 0110 0110 0110 011	91635735534743300004903347825179200001449000000000000000000000000000000	1110 WISSAHICKON AVENUE 02-09 ORTHO MCNEIL LAND DEVELO 04-04 THE CUTLER GROUP INC. 04-06 GWYNEDD BUILDERS INC. 07-06 GWYNEDD MERCY COLLEGE 07-14 Y.M.C.A. OF PHILA. & VIC 08-02 AMERICAN EQUITY DEVELOPM 10-10 JOELL RESIDENCE 12-01 CUNIDUS, LP 12-05 1730 SUMNEYTOWN PIKE 13-03 1357 GYPSY HILL ROAD 14-03 1100 W. WELSH ROAD 15-04 ORTHO-MCNEIL 12-12 COUZZIN'S 4, LLC GEORGE T. POPPER 14-12 FUBLIC IMPROVEMENTS 2016PSA MRA REALTY INC. ACTS RETIREMENT LIFE PSA FOULKEWAYS PSA LARE DIAZ, LLC - PSA WISSAHICKON SCHOOL DISTRICT PROSPECT ACQUISITIONS- PSA DESANTIS HOMES, LLC GWYNEDD MERCY UNIVERSITY 1325 GYPSY HILL RD SUBDIVISION 18-02LD PROSPECT ACQUISITIONS SENATE R.E. HOLDINGS, LLC FOULKEWAYS MASTER/PETERS TRACT GWYNEDD MERCY UNIVERSITY P/I GEORGE T POPPER GWYNEDD MERCY HS - PSA 19-06 FOULKEWAYS "S" UNITS 19-08 HUNT SEAT ASSOC., LLC WORLD'S FOREMOST BANK WORLD'S FOREMOST BANK DUE FROM FIRE HYDRANT FD DUE FROM FIRE PROTECTION DUE FROM SEWER CAP RES FD DUE FROM CAP. RESERVE FD. DUE FROM CAP. RESERVE FD. DUE FROM TRAFFIC IMPACT DUE FROM TRAFFIC IMPACT DUE FROM HIGHWAY AID DUE FROM HIGHWAY AID DUE FROM HIGHWAY AID DUE FROM OPEB FUND REAL ESTATE TAXES RECEIVABLE	$\begin{array}{c} .06\\ .01\\ .05\\ .00\\ .29\\ 10.72\\ .09\\ .15\\ .22\\ .01\\ .00\\ .00\\ .00\\ .00\\ .00\\ .00\\ .00$	$\begin{array}{c} 1,500.12\\ &11.22\\ &652.67\\ &5.03\\ &3,432.83\\ &126,170.23\\ &1,024.57\\ &97.56\\ &5.07\\ &5$

munis a lyler erp solution

|P 2 |glbalsht

a tyler erp solution

|P 3 |glbalsht

04/20/2023 13:00 mhaldeman					
FUND: 01	GENERAL	FUND		NET CHANGE FOR PERIOD	ACCOUNT BALANCE
ASSETS	01140 01140 01140 01140 01140 01147	050 060 070 090 120 000	RE TRANSFER TAX RECEIVABLE EARNED INCOME TAXES RECEIVABLE MERCANTILE TAXES RECEIVABLE LOCAL SERVICES TAX RECEIVABLE BUSINESS PRIVILEGE TAXES RECV LEGAL&ENGINEER	.00 .00 .00 .00 68,107.50	46,057.55 358,839.20 30,516.35 49,962.80 16,551.32 195,930.06
		TOTAL ASSET	2S	-646,122.77	10,449,688.13
LIABILITIE	S 01200 01201 01230 01230 01230 01230 01230 01230 01230 01230 01235 01235 01250 01252	200 000 030 040 050 080 200 300 310 330 000 100 000	ACCOUNTS PAYABLE ACCRUED WAGES PAYABLE DUE TO ELECTRIC LIGHT DUE TO FIRE PROTECTION DUE TO FIRE HYDRANT FUND DUE TO RECREATION FUND DUE TO SEWER DUE TO SINKING DUE TO SINKING DUE TO CAPITAL RESERVE DUE TO STORMWATER FUND DUE TO TRAFFIC IMPACT FD DUE TO FIRE COMPANIES DUE TO PA COMMONWEALTH - UCC TOTAL DEVELOPERS' ESCROW 01106 DEFERRED INFLOW ON RE TAXES	7,170.00 69,908.00 -2,935.08 -18,540.77 -2,162.26 -40,826.23 -66,350.85 .00 -1,066.61 .00 .00 742.50 -257.35 .00	$\begin{array}{r} & & & & & & & & & & & & & & & & & & &$
		TOTAL LIABI	LITIES	-54,318.65	-2,679,805.14
FUND BALAN	ICE 01185 01279 01294	000 000 000	REVENUE CONTROL FUND BALANCE EXPENDITURE CONTROL	-553,148.75 .00 1,253,590.17	-2,212,593.73 -7,676,497.95 2,119,208.69
		TOTAL FUND	BALANCE	700,441.42	-7,769,882.99
т	OTAL LIAE	BILITIES + E	FUND BALANCE	646,122.77	-10,449,688.13

e tyler erp solution

04/20/2023 1 mhaldeman	3:00		Lower Gwynedd Township BALANCE SHEET FOR 2023 3		
FUND: 02 S	TREET LIG	SHT FUND		NET CHANGE FOR PERIOD	ACCOUNT BALANCE
ASSETS					
	02100 02109 02130 02140	000 999 010 010	PLGIT 131803-4 PLGIT PRIME DUE FROM GENERAL FUND REAL ESTATE TAXES RECEIVABLE	45.07 51.99 2,935.08 .00	11,867.08 12,829.94 4,068.57 247.15
	TC	TAL ASSE		3,032.14	29,012.74
LIABILITIES	02230	010	DUE TO GENERAL FUND	-786.74	-786.74
	TC	TAL LIAB		-786.74	-786.74
FUND BALANCE					
	02185 02279 02294	000 000 000	REVENUE CONTROL FUND BALANCE EXPENDITURE CONTROL	-3,032.14 .00 786.74	-3,455.21 -26,415.45 1,644.66
	TC	TAL FUND	BALANCE	-2,245.40	-28,226.00

-3,032.14 -29,012.74

TOTAL LIABILITIES + FUND BALANCE

|P 4 |glbalsht

Lower Gwynedd Township

04/20/2023 13: mhaldeman	00		Lower Gwynedd Township BALANCE SHEET FOR 2023 3		
FUND: 03 FIR	RE PROI	ECTION FUN		NET CHANGE FOR PERIOD	ACCOUNT BALANCE
ASSETS					
0)3100)3109)3130)3140	100 999 010 010	PLGIT 131817-3 PLGIT PRIME DUE FROM THE GEN'L FD REAL ESTATE TAXES RECEIVABLE	648.72 22.48 18,540.77 .00	170,816.71 5,547.39 18,540.77 1,657.07
	T	OTAL ASSET		19,211.97	196,561.94
)3230)3252	010 100	DUE TO GENERAL FUND DEFERRED INFLOW ON RE TAXES	.00	-140,771.60 -3,889.26
	Т	OTAL LIABI	LITIES	.00	-144,660.86
)3185)3279	000	REVENUE CONTROL FUND BALANCE	-19,211.97 .00	-22,072.63 -29,828.45
	Т	OTAL FUND	BALANCE	-19,211.97	-51,901.08
TOTAL	LIABI	LITIES + F	UND BALANCE	-19,211.97	-196,561.94

*** munis |P 5 |glbalsht

04/20/2023 1 mhaldeman	13:00		Lower Gwynedd Township BALANCE SHEET FOR 2023 3		
FUND: 04 F	TIRE HYDE	RANT FUND		NET CHANGE FOR PERIOD	ACCOUNT BALANCE
ASSETS					
	04100 04109 04130 04140	000 999 010 010	PLGIT 131802-1 PLGIT PRIME DUE FROM THE GEN'L FD. REAL ESTATE TAXES RECEIVABLE	98.56 173.31 2,162.26 .00	25,952.39 42,765.00 2,162.26 340.60
	1	TOTAL ASSE	IS	2,434.13	71,220.25
LIABILITIES	04230 04252	010 100	DUE TO GENERAL FUND DEFERRED INFLOW ON RE TAXES	-18,686.12	-20,115.75 -799.18
	I	TOTAL LIAB	ILITIES	-18,686.12	-20,914.93
FUND BALANCE	04185 04279 04294	000 000 000	REVENUE CONTROL FUND BALANCE EXPENDITURE CONTROL	-2,434.13 .00 18,686.12	-3,268.52 -65,722.92 18,686.12

16,251.99

-2,434.13

-50,305.32

-71,220.25

04279 000 04294 000 FUND BALANCE EXPENDITURE CONTROL TOTAL FUND BALANCE

TOTAL LIABILITIES + FUND BALANCE

|P 6 |glbalsht

🐝 munis

04/20/2023 13:00 mhaldeman			Lower Gwynedd Township BALANCE SHEET FOR 2023 3		
FUND: 05	RECREATION	FUND		NET CHANGE FOR PERIOD	ACCOUNT BALANCE
ASSETS					
	05100 05109	000 999	PLGIT 131809-2 PLGIT PRIME	558.91	147,170.15
	05130	010	DUE FROM THE GEN'L FD.	317.70 40,826.23	78,395.94 40,826.23
	05140	010	REAL ESTATE TAXES RECEIVABLE	.00	3,234.76
	TO	TAL ASSETS		41,702.84	269,627.08
LIABILITIES					
	05200	200	ACCOUNTS PAYABLE	136.93	.00
	05201 05230	000	ACCRUED WAGES PAYABLE DUE TO GENERAL FUND	8,886.47	.00
	05235	000	DUE TO PA REC & PARK SOC	-69,454.60	-349,472.46 37.05
	05252	100	DEFERRED INFLOW ON RE TAXES	.00	-7,591.91
	TOT	TAT TTADTT	TUTEC	60 101 00	

TOTAL LIABILITIES -60,431.20 -357,027.32 FUND BALANCE 05185 05279 05294 000 000 000 -42,182.58 .00 60,910.94 REVENUE CONTROL -52,597.31 3,725.14 136,272.41 FUND BALANCE EXPENDITURE CONTROL TOTAL FUND BALANCE 18,728.36 87,400.24 -269,627.08

TOTAL LIABILITIES + FUND BALANCE

🐝 munis a tyler erp solution |P 7 |glbalsht



-41,702.84

04/20/2023 mhaldeman	13:00		Lower Gwynedd Township BALANCE SHEET FOR 2023 3		
FUND: 08	SEWER FUI	ND		NET CHANGE FOR PERIOD	ACCOUNT BALANCE
ASSETS					
	08100 08106 088106 08816 00	100 400 008 009 012 013 014 0157 018 0192 0467 0192 0467 0309 0100 0467 0309 0100 0000 0000 0000 0000	PLGIT 131806-3 WSFS 7293 (OLD BNFCL 7293) SPAIN, 917 BRUSHTOWN ROAD 916 PENN OAK ROAD NORTH, COSTE CARRIAGES AT GWYNEDD 917 PENLL COUZZINS/CARRIAGES PI MONTGOMERYVILLE REAL ESTATE AMBLER YARDS SEWER ESCROW FOULKEWAYS SEWER CONSTUCTION VERSA ACQUISITIONS/SEWER PAONE SEWER PLANNING MODULE 1210 N. BETHLEHEM PIKE SEWER DESANTIS HOMES, LLC GILBERT STEVEN REX/411 N AVE HUNT SEAT DRIVE/SEWER ONLY SISTERS OF MERCY/SEWER LINE TRUIST 5323 (OLD BB&T 5323) PLGIT PRIME DUE FROM THE GENERAL FUND ACCOUNTS RECEIVABLE SEWER LINES MACHINERY & EQUIPMENT ACCUMULATED DEPRECIATION	4,794.38 .00 .23 .04 5.01 1.99 .28 .36 .91 .56 .33 .03 .31 .22 .23 .23 .23 .23 .23 .23 .23	$\begin{array}{c} 1,262,430.39\\ 108,486.03\\ 2,722.42\\ 444.01\\ 59,004.43\\ 23,409.20\\ 3,228.26\\ 4,158.24\\ 10,725.12\\ 6,620.86\\ 3,920.465\\ 3,920.45\\ 3,573.61\\ 5,005.59\\ 5,400.04\\ 5,320.41\\ 1,566,276.14\\ 268,675.38\\ 66,350.85\\ 421,272.58\\ 8,072.44\\ 19,695,064.91\\ 2,229,425.49\\ -19,094,832.50\end{array}$
		TOTAL ASSETS		2527052.10	0,004,045.07
LIABILITIES	08200 08200 08201 08230 08230 08250 08250 08250	200 300 010 090 000 001	ACCOUNTS PAYABLE ACCOUNTS PAYABLE MISC ACCRUED WAGES PAYABLE DUE TO GENERAL FUND DUE TO SEWER CAP. RESERVE TOTAL DEVELOPERS' ESCROW 08106 GWYNEDD GATE 0&M ESCROW	32.26 .00 11,027.25 -44,266.26 .00 -10.73 .00	.00 -32,920.80 -153,342.25 -99,630.50 -133,824.20 -19,401.79
	I	OTAL LIABII	LITIES	-33,217.48	
FUND BALANC	CE 08185 08279 08294		REVENUE CONTROL FUND BALANCE EXPENDITURE CONTROL	-8,298.29 .00 333,108.23	-794,632.32 -5,921,551.63 490,453.62
	Т	TOTAL FUND E	BALANCE	324,809.94	-6,225,730.33
TC	TAL LIABI	LITIES + FU	IND BALANCE	291,592.46	-6,664,849.87

tyler erp solution

|Lower Gwynedd Township |BALANCE SHEET FOR 2023 3 NET CHANGE

-15,679.46 -3,992,854.45

FUND: 09 S	EWER CAP	PITAL RESER	WE	NET CHANGE FOR PERIOD	ACCOUNT BALANCE
ASSETS					
	09100 09109 09130 09130	000 999 080 300	PLGIT 131819-9 PLGIT PRIME DUE FROM SEWER FUND DUE FROM CAPITAL RESERVE	102.04 15,577.42 .00 .00	26,869.67 3,843,854.28 99,630.50 22,500.00
	Т	OTAL ASSET	'S	15,679.46	3,992,854.45
LIABILITIES	09230	010	DUE TO THE GENERAL FUND	-5,370.00	-263,849.64
	Т	TOTAL LIABI	LITIES	-5,370.00	-263,849.64
FUND BALANCE			-		
	09185 09279 09294	000 000 000	REVENUE CONTROL FUND BALANCE EXPENDITURE CONTROL	-15,679.46 .00 5,370.00	-44,371.25 -3,690,003.56 5,370.00
	I	OTAL FUND	BALANCE	-10,309.46	-3,729,004.81

TOTAL LIABILITIES + FUND BALANCE

04/20/2023 13:00 mhaldeman

munis

|P 9 |glbalsht

04/20/2023 13 mhaldeman	:00	Lower Gwynedd Township BALANCE SHEET FOR 2023 3		
FUND: 16 AC	QUISITION	OF OPEN SPACE	NET CHANGE FOR PERIOD	ACCOUNT BALANCE
ASSETS				
		00 PLGIT 131814-4 99 PLGIT PRIME	179.48 8,652.44	47,359.62 2,135,060.20
	TOTA	L ASSETS	8,831.92	2,182,419.82
LIABILITIES	16230 0	10 DUE TO GENERAL FUND	.00	-15,889.76
	TOTA	L LIABILITIES	.00	-15,889.76
		00 REVENUE CONTROL 00 FUND BALANCE	-8,831.92	-24,988.76 -2,141,541.30
	TOTA	L FUND BALANCE	-8,831.92	-2,166,530.06
TOTA	L LIABILIT	IES + FUND BALANCE	-8,831.92	-2,182,419.82

|P 10 |glbalsht

munis a tyler erp solution

-

			and the second second second second		
04/20/2023 1 mhaldeman	3:00		Lower Gwynedd Township BALANCE SHEET FOR 2023 3	1	
FUND: 20 S	INKING	FUND		NET CHANGE FOR PERIOD	ACCOUNT BALANCE
ASSETS	20130	010	DUE FROM THE GEN'L FUND	.00	332.07
		TOTAL ASSETS		.00	332.07
FUND BALANCE	20279	000	FUND BALANCE	.00	-332.07
		TOTAL FUND BA	ALANCE	.00	-332.07
TOT.	AL LIAB	ILITIES + FUN	ND BALANCE	.00	-332.07

tyler erp solution

|P 11 |glbalsht

Lower Gwynedd Township BALANCE SHEET FOR 2023 3 04/20/2023 13:00 mhaldeman NET CHANGE ACCOUNT FUND: 30 CAPITAL RESERVE FUND FOR PERIOD BALANCE PLGIT 131807-6 PLGIT 131825-9 SAUK VALLEY BANK & TRUST PLGIT PRIME DUE FROM THE GEN'L FUND ACCOUNT RECEIVABLE 30100 30100 81,179.91 1,235,059.79 249,000.00 4,445,432.52 1,066.61 -542.34 000 308.30 4,690.44 30109 097 .00 18,015.35 1,066.61 30109 999 30130 010 30145 000 .00 TOTAL ASSETS 24,080.70 6,011,196.49 -

LIABILITIES	30230 30230 30252	010 090 500	DUE TO GENERAL FUND DUE TO SEWER CAP DEFERRED REVENUE - ARPA FUNDS	575,814.31 .00 -4,690.44	-436,921.03 -22,500.00 -1,235,059.79
	I	TOTAL LIABI	LITIES	571,123.87	-1,694,480.82
FUND BALANCE					
	30185 30279	000	REVENUE CONTROL FUND BALANCE	-619,390.26	-654,016.17 -3,686,885.19
	30294	000	EXPENDITURE CONTROL	24,185.69	24,185.69
	I	TOTAL FUND	-595,204.57	-4,316,715.67	
TOT	FAL LIABI	LITIES + F	UND BALANCE	-24,080.70	-6,011,196.49

ASSETS

🐝 munis

04/20/2023 1 mhaldeman	L3:00		Lower Gwynedd Township BALANCE SHEET FOR 2023 3		
FUND: 31 S	STORMWATE	R MANAGEMENT		NET CHANGE FOR PERIOD	ACCOUNT BALANCE
ASSETS					
	31100 31109 31130	000 999 010	PLGIT 131824-9 PLGIT PRIME DUE FROM GENERAL FUND	80.07 1,245.28 .00	21,082.71 307,281.75 247,740.31
	Т	OTAL ASSETS		1,325.35	576,104.77
LIABILITIES	31230	010	DUE TO GENERAL FUND	-4,526.80	-4,526.80
	Т	OTAL LIABILI	TIES	-4,526.80	-4,526.80
FUND BALANCE	31185 31279 31294	000 000 000	- REVENUE CONTROL FUND BALANCE EXPENDITURE CONTROL	-1,325.35 .00 4,526.80	-3,747.85 -574,856.92 7,026.80
	т	OTAL FUND BAI	ANCE	3,201.45	-571,577.97
TOT	TAL LIABI	LITIES + FUNI	BALANCE		-576,104.77

a tyler erp solution

|P 13 |glbalsht

04/20/2023 13:00 |Lower Gwynedd Township |BALANCE SHEET FOR 2023 3 mhaldeman NET CHANGE ACCOUNT FUND: 33 TRAFFIC IMPACT FUND FOR PERIOD BALANCE ASSETS 33100 33109 000 999 PLGIT 131818-6 PLGIT PRIME 952.31 5,395.70 250,756.35 1,331,433.06 127,006.64 33130 010 DUE FROM GENERAL FUND .00 TOTAL ASSETS 6,348.01 1,709,196.05 LIABILITIES

🐔 munis

a tyler erp solution

|P 14

glbalsht

33230 010 DUE TO THE GENERAL FUND -54,629.51 -54,629.51TOTAL LIABILITIES -54,629.51 -54,629.51 FUND BALANCE 33185 33279 000 REVENUE CONTROL -17,929.39 -1,691,266.66 54,629.51 -6,348.01 FUND BALANCE .00 33294 000 EXPENDITURE CONTROL 54,629.51 TOTAL FUND BALANCE 48,281.50 -1,654,566.54 TOTAL LIABILITIES + FUND BALANCE -1,709,196.05 -6,348.01

a tyler erp solution

04/20/2023 1 mhaldeman	3:00		Lower Gwynedd Township BALANCE SHEET FOR 2023 3		
FUND: 35 H	IGHWAY A	ID FUND		NET CHANGE FOR PERIOD	ACCOUNT BALANCE
ASSETS	laha sa				
	35100 35109	000 999	PLGIT 131801-8 PLGIT PRIME	390,705.23 1,075.97	399,430.70 265,504.42
	TC	OTAL ASSET	S	391,781.20	664,935.12
LIABILITIES	35230	010	DUE TO GENERAL FUND	-20,375.00	-26,902.77
	TC	OTAL LIABI	LITIES	-20,375.00	-26,902.77
FUND BALANCE	35185 35279 35294	000 000 000	REVENUE CONTROL FUND BALANCE EXPENDITURE CONTROL	-371,406.20 .00 .00	-373,434.78 -271,125.34 6,527.77
	TC	OTAL FUND	BALANCE	-371,406.20	-638,032.35
TOT	AL LIABII	LITIES + F	UND BALANCE	-391,781.20	-664,935.12

|P 15 |glbalsht

a tyler erp solution

|P 16 |glbalsht

04/20/2023 mhaldeman	13:00		Lower Gwynedd Township BALANCE SHEET FOR 2023 3		
FUND: 60	POLICE PE	ENSION FUNE		NET CHANGE FOR PERIOD	ACCOUNT BALANCE
ASSETS					
	60120 60120 60120 60120 60145 60149	161 162 163 167 000 001	US BK, CASH US BK, MU. FD. EQUITY US BK, MU. FD. FIXED US BK, JOINT VENTURES ACCOUNTS RECEIVABLE ACCRUED REVENUE	- 00 - 00 - 00 - 00 - 00 - 00	429,937.54 12,049,214.29 5,294,865.34 318,605.00 3,210.59 10.00
	I	TOTAL ASSET		.00	18,095,842.76
FUND BALANC	E 60279	000	- FUND BALANCE	.00	-18,095,842.76
	I	TOTAL FUND	BALANCE	.00	-18,095,842.76
TC	TAL LIABI	LITIES + E	UND BALANCE	.00	-18,095,842.76

* munis a tyler erp solution

|P 17 |glbalsht

04/20/2023 13:00 mhaldeman			Lower Gwynedd Township BALANCE SHEET FOR 2023 3		
FUND: 61 0	PEB FUNI)		NET CHANGE FOR PERIOD	ACCOUNT BALANCE
ASSETS					
	61120 61120 61120 61149	161 162 163 001	US BK, CASH US BK, MU. FD. EQUITY US BK, MU. FD. FIXED ACCRUED REVENUE	.00 .00 .00 .00	-460.11 663,521.64 298,120.19 .15
	Г	TOTAL ASSE	IS	.00	961,181.87
LIABILITIES	61230	010	DUE TO GENERAL FUND	-853.26	-24,158.68
	Т	TOTAL LIAB	ILITIES	-853.26	-24,158.68
FUND BALANCE	61279 61294	000	FUND BALANCE EXPENDITURE CONTROL	.00 853.26	-939,582.97 2,559.78
	I	OTAL FUND	BALANCE	853.26	-937,023.19
TOTAL LIABILITIES + FUND BALANCE				.00	-961,181.87

04/20/2023 mhaldeman	13:00		Lower Gwynedd Township BALANCE SHEET FOR 2023 3		
FUND: 65	MUNICIPAI	PENSION F	UND	NET CHANGE FOR PERIOD	ACCOUNT BALANCE
ASSETS	65120 65120 65120 65120 65149	161 162 163 167 001	US BK, CASH US BK, MU. FD. EQUITY US BK, MU. FD. FIXED US BK, JOINT VENTURES ACCRUED REVENUE	- 00 - 00 - 00 - 00 - 00	153,345.21 4,491,909.43 1,948,029.16 148,189.00 3.12
	Т	OTAL ASSET	s	.00	6,741,475.92
FUND BALANC	E 65279	000	FUND BALANCE	.00	-6,741,475.92
	Т	OTAL FUND	BALANCE	.00	-6,741,475.92
TO	TAL LIABI	LITIES + F	UND BALANCE	.00	-6,741,475.92

a tyler erp solution

|P 18 |glbalsht

*** munis a tyler erp solution

|P 19 |glbalsht

04/20/2023 mhaldeman	13:00		Lower Gwynedd Township BALANCE SHEET FOR 2023 3		
FUND: 67	ICMA DEFI	INED CONTR	IBUTION PLAN	NET CHANGE FOR PERIOD	ACCOUNT BALANCE
ASSETS					
	67120 67120 67120 67120 67120 67120	112 114 116 118 119 000	ICMA BOND MUTUAL FUNDS ICMA BALANCED MUTUAL FUNDS ICMA US EQUITY MUTUAL FUNDS ICMA INTERNAT EQ MUTUAL FUND ICMA REAL ESTATE FUNDS ACCOUNTS RECEIVABLE	- 00 - 00 - 00 - 00 - 00 - 00	7,047.86 65,574.33 90,976.11 4,369.39 6,671.88 1,340.83
	I	TOTAL ASSET		.00	175,980.40
FUND BALANC	E 67279	000	FUND BALANCE	.00	-175,980.40
	T	FOTAL FUND	BALANCE	.00	-175,980.40
TO	TAL LIABI	ILITIES + H	FUND BALANCE	.00	-175,980.40

** END OF REPORT - Generated by Melinda Haldeman **

Year to Date Budget Report

	er Gwynedd Towr R-TO-DATE BUDGE						P 1 glytdbud
FOR 2023 03							
ACCOUNTS FOR: 01 GENERAL FUND	ORIGINAL APPROP	REVISED BUDGET	YTD ACTUAL	MTD ACTUAL	ENCUMBRANCES	AVAILABLE BUDGET	PCT USED
01301 REAL ESTATE TAXES							
01301 100 CURRENT REAL ESTATE TAXE 01301 200 PRIOR YEAR REAL ESTATE T 01301 400 DELINQUENT REAL ESTATE T 01301 600 INTERIM REAL ESTATE TAXE	-1,040,000 0 -19,000 -10,000	-1,040,000 0 -19,000 -10,000	-104,601.03 201.72 -2,070.74 -815.92	-96,768.34 201.72 -650.44 .00	.00 .00 .00	-935,398.97 -201.72 -16,929.26 -9,184.08	10.1% 100.0% 10.9% 8.2%
TOTAL REAL ESTATE TAXES	-1,069,000	-1,069,000	-107,285.97	-97,217.06	.00	-961,714.03	10.0%
01310 LOCAL TAX ACT 511							
01310 100 REAL ESTATE TRANSFER TAX 01310 210 EARNED INCOME TAX - CURR 01310 310 MERCANTILE TAX CURRENT Y 01310 510 LOCAL SERVICES TAX 01310 810 BUS PRIVILEGE TAX CURREN	-650,000 -5,500,000 -290,000 -400,000 -320,000	-650,000 -5,500,000 -290,000 -400,000 -320,000	-229,534.38 -1,275,579.99 -43,110.70 -110,691.85 -66,497.31	-17,346.00 -264,773.71 -5,492.35 -1,231.91 -25,232.37	.00 .00 .00 .00	-420,465.62 -4,224,420.01 -246,889.30 -289,308.15 -253,502.69	35.3% 23.2% 14.9% 27.7% 20.8%
TOTAL LOCAL TAX ACT 511	-7,160,000	-7,160,000	-1,725,414.23	-314,076.34	.00		24.1%
01321 BUSINESS LICENSES & PRMTS							
01321 600 PLUMBERS LICENSE/REGSTRT 01321 610 TRANSIENT RETAILERS 01321 620 ELECTRICAL LICENSE 01321 640 GEN CONTRACTOR LICENSE 01321 800 CABLE TV FRANCHISE	-11,500 -150 -7,500 -11,500 -265,000	-11,500 -150 -7,500 -11,500 -265,000	-4,475.00 .00 -3,403.00 -2,375.00 -67,461.34	-600.00 .00 -765.00 -500.00 -32,112.30	.00 .00 .00 .00	-7,025.00 -150.00 -4,097.00 -9,125.00 -197,538.66	38.9% .0% 45.4% 20.7% 25.5%
TOTAL BUSINESS LICENSES & PRMTS	-295,650	-295,650	-77,714.34	-33,977.30	.00	-217,935.66	26.3%
01322 NON-BUSINESS LICENSE/PRMT							
01322 820 R.O.P ST. ENCROACHMEN	-12,000	-12,000	-4,145.00	-2,080.00	.00	-7,855.00	34.5%
TOTAL NON-BUSINESS LICENSE/PRMT	-12,000	-12,000	-4,145.00	-2,080.00	.00	-7,855.00	34.5%
01331 FINES							
01331 100 STATE VEHICLE VIOLATIONS	-4,000	-4,000	- 00	.00	.00	-4,000.00	.0%

i *

Lower Gwynedd Township YEAR-TO-DATE BUDGET REPORT

FOR 2023 03

1 1

ACCOUNTS FOR: 01 GENERAL FUND	ORIGINAL APPROP	REVISED BUDGET	YTD ACTUAL	MTD ACTUAL	ENCUMBRANCES	AVAILABLE BUDGET	PCT USED
01331 120 CTY VILATNS ORDNCS, STAT	-8,000	-8,000	-1,212.19	-465.16	.00	-6,787.81	15.2%
TOTAL FINES	-12,000	-12,000	-1,212.19	-465.16	.00	-10,787.81	10.1%
01341 INTEREST EARNINGS							
01341 000 INTEREST EARNINGS	-84,000	-84,000	-52,255.77	-19,669.33	.00	-31,744.23	62.2%
TOTAL INTEREST EARNINGS	-84,000	-84,000	-52,255.77	-19,669.33	.00	-31,744.23	62.2%
01342 RENTS & ROYALTIES							
01342 210 SEWER REV. LEASE 01342 220 BANK LEASE	-127,200 -147,963	-127,200 -147,963	-63,600.00 -36,176.70	.00 -12,058.90	- 00	-63,600.00 -111,786.30	50.0% 24.4%
TOTAL RENTS & ROYALTIES	-275,163	-275,163	-99,776.70	-12,058.90	.00	-175,386.30	36.3%
01354 STATE GRANTS							
01354 033 PA GRANTS FOR POLICE	-2,500	-2,500	.00	.00	.00	-2,500.00	.0%
TOTAL STATE GRANTS	-2,500	-2,500	.00	.00	.00	-2,500.00	.0%
01355 STATE SHARED REV & ENTLMT	_						
01355 010 PROPERTY TAXES, P.U.R.T. 01355 012 MUNI. PENSION SYS. STATE 01355 070 VOLUNTEER FIRE RELIEF AI 01355 080 ALCOHOLIC BEV(LIQUOR LIC	-7,500 -297,432 -137,473 -1,400	-7,500 -297,432 -137,473 -1,400	-00 -200.00	.00 .00 .00 -200.00	- 00 - 00 - 00 - 00	-7,500.00 -297,432.00 -137,473.00 -1,200.00	.0% .0% .0% 14.3%
TOTAL STATE SHARED REV & ENTLMT	-443,805	-443,805	-200.00	-200.00	.00	-443,605.00	.0%
01358 LOCAL GOVT ENTITLEMENTS							
01358 040 NMONTCO RECYCLING COMMIS	-24,300	-24,300	.00	.00	.00	-24,300.00	.0%

a tyler erp solution

|P 2 |glytdbud

**** munis: a tyler erp solution

|P 3 |glytdbud

.

04/20/2023 11:11 swiesner

.

1

ACCOUNTS FOR: 01 GENERAL FUND	ORIGINAL APPROP	REVISED BUDGET	YTD ACTUAL	MTD ACTUAL	ENCUMBRANCES	AVAILABLE BUDGET	PCT USED
TOTAL LOCAL GOVT ENTITLEMENTS	-24,300	-24,300	.00	.00	.00	-24,300.00	.0%
01361 DEPT EARNINGS-GEN GOVT							
01361 300 SUBDIVISION/DEVELPMNT FE 01361 330 ZONING HEARING BD FEES 01361 340 CONDITIONAL USE, REZONIN 01361 370 ADMIN FEE FOR ENGINEERIN	-10,000 -18,000 -1,500 -6,500	-10,000 -18,000 -1,500 -6,500	-6,100.00 -1,902.00	.00 -1,200.00 .00 -1,002.95	.00 .00 .00 .00	-10,000.00 -11,900.00 -1,500.00 -4,598.00	.0% 33.9% .0% 29.3%
TOTAL DEPT EARNINGS-GEN GOVT	-36,000	-36,000	-8,002.00	-2,202.95	.00	-27,998.00	22.2%
01362 DEPT EARNGS-PUBLIC SAFETY	_						
01362100SPECIAL POLICE SERVICES01362110SALE COPIES OF POLICE RE01362120SCHOOL RESOURCE OFFICER01362121CROSSING GUARD01362130SECURITY ALARM MONITORIN01362400SEWER LATERAL INSPECTION01362410BUILDING PERMITS01362420ELECTRICAL PERMITS01362420FIRE SAFETY INSPECTION01362420FIRE SAFETY INSPECTION01362620BASIN MAINTENANCE FEE	-5,000 -2,500 -145,637 -8,233 -2,500 -300,000 -300,000 -30,000 -67,000 -20,000	$\begin{array}{r} -5,000\\ -2,500\\ -145,637\\ -8,233\\ -2,500\\ -3,000\\ -300,000\\ -300,000\\ -30,000\\ -20,000\\ -20,000\\ 0\end{array}$	$\begin{array}{r} -2,847.50\\ -1,225.00\\ .00\\ -3,574.83\\ -652.72\\ -450.00\\ -90,250.52\\ -10,450.00\\ -16,335.00\\ -5,600.00\\ -85.00\end{array}$	$\begin{array}{r} & & & & & & & \\ & -315.00 \\ & & & & & & \\ & & & & & \\ & & -205.00 \\ & -90.00 \\ & -90.00 \\ & -90.00 \\ & -90.00 \\ & -90.00 \\ & -90.00 \\ & -7,340.00 \\ & -2,500.00 \\ & & & & \\ & & & & \\ \end{array}$	- 00 - 00 - 00 - 00 - 00 - 00 - 00 - 00	$\begin{array}{r} -2,152.50\\ -1,275.00\\ -145,637.00\\ -4,658.17\\ -1,847.28\\ -2,550.00\\ -209,749.48\\ -19,550.00\\ -50,665.00\\ -14,400.00\\ 85.00\end{array}$	57.0% 49.0% 43.4% 26.1% 30.1% 30.1% 34.8% 24.4% 28.0% 100.0%
TOTAL DEPT EARNGS-PUBLIC SAFETY	-583,870	-583,870	-131,470.57	-70,577.75	.00	-452,399.43	22.5%
01363 DEPT EARNGS-HGHWYS & STS	_						
01363 433 BRANDYWINE SIGNAL FEE	-3,900	-3,900	-3,990.00	.00	.00	90.00	102.3%
TOTAL DEPT EARNGS-HGHWYS & STS	-3,900	-3,900	-3,990.00	.00	.00	90.00	102.3%
01380 MISCELLANEOUS REVENUE	_						
01380 000 MISCELLANEOUS REVENUE	-2,500	-2,500	-1,126.96	-623.96	.00	-1,373.04	45.1%

a tyler erp solution

|P 4 |glytdbud

04/20/2023 11:11 swiesner

FOR 2023 03

4

1

ACCOUNTS FOR: 01 GENERAL FUND	ORIGINAL APPROP	REVISED BUDGET	YTD ACTUAL	MTD ACTUAL	ENCUMBRANCES	AVAILABLE BUDGET	PCT USED
TOTAL MISCELLANEOUS REVENUE	-2,500	-2,500	-1,126.96	-623.96	.00	-1,373.04	45.1%
01387 DONATION/CONTRIB/DVIT DIVIDEND							
01387 010 DVIT DIVIDENDS	-38,250	-38,250	.00	.00	.00	-38,250.00	.0%
TOTAL DONATION/CONTRIB/DVIT DIVID	-38,250	-38,250	.00	.00	.00	-38,250.00	.0%
01392 INTERFUND OPERING TRANS							
01392 080 TRANSFER FROM SEWER FUND	-7,877	-7,877	.00	.00	.00	-7,877.00	.0%
TOTAL INTERFUND OPERING TRANS	-7,877	-7,877	.00	.00	.00	-7,877.00	.0%
01400 GEN GOVT-LEGISLATIVE BODY							
01400 110 SALARY- ELECTED OFFICIAL 01400 153 DISABILITY & LIFE INS. 01400 156 HEALTH INSURANCE 01400 161 OASDI 01400 163 MEDICARE 01400 220 OPERATING SUPPLIES 01400 316 PROF SERV-NEWSLTR & WEB 01400 320 COMMUNICATION 01400 420 DUES & SUBSCRIPTIONS 01400 460 MEETINGS/CONFERENCES	$16,250 \\ 1,050 \\ 79,523 \\ 1,008 \\ 236 \\ 15,000 \\ 50,000 \\ 8,000 \\ 400 \\ 2,000$	$16,250 \\ 1,050 \\ 79,523 \\ 1,008 \\ 236 \\ 15,000 \\ 50,000 \\ 8,000 \\ 400 \\ 2,000$	$\begin{array}{r} 4,062.50\\ 275.25\\ 24,262.23\\ 251.90\\ 58.90\\ 413.82\\ 3,734.02\\ 1,596.98\\ 195.00\\ 245.00\end{array}$	$\begin{array}{r} 4,062.50\\ 183.50\\ 16,135.09\\ 251.90\\ 58.90\\ 310.00\\ 52.50\\ 864.56\\ .00\\ .00\end{array}$.00 .00 .00 .00 .00 .00 .00 .00	$12,187.50 \\774.75 \\55,260.77 \\756.10 \\177.10 \\14,586.18 \\46,265.98 \\6,403.02 \\205.00 \\1,755.00 \\1,755.00 \\$	25.0% 26.2% 30.5% 25.0% 7.5% 20.8% 70.0% 20.8% 20.8% 20.8% 20.8%
TOTAL GEN GOVT-LEGISLATIVE BODY	173,467	173,467	35,095.60	21,918.95	.00	138,371.40	20.2%
01401 GEN GOVT-EXECUTIVE							
01401 140 SALARY ADMIN STAFF 01401 153 DISABLITY & LIFE INS. 01401 156 HEALTH INSURANCE 01401 161 OASDI	260,700 5,845 8,851 16,163	260,700 5,845 8,851 16,163	48,176.12 1,072.88 6,682.09 2,986.57	15,386.32 563.30 3,057.91 947.60	- 00 - 00 - 00 - 00	212,523.88 4,772.12 2,168.91 13,176.43	18.5% 18.4% 75.5% 18.5%

**** munis

04/20/2023 11:11 swiesner

1.

FOR 2023 03

ACCOUNTS FOR: 01 GENERAL FUND	ORIGINAL APPROP	REVISED BUDGET	YTD ACTUAL	MTD ACTUAL	ENCUMBRANCES	AVAILABLE BUDGET	PCT USED
01401 163 MEDICARE 01401 164 I.C.M.A.DEFERRED COMP. 01401 187 INCENTIVE BONUS ACCOUNT 01401 200 SUPPLIES-OFFICE SUPPLIES 01401 320 COMMUNICATION 01401 340 ADVERTISING/PRINTING 01401 340 REPAIRS & MAINTENANCE 01401 420 DUES & SUBSCRIPTIONS 01401 460 MEETINGS/CONFERENCES	3,780 3,000 7,500 1,600 10,000 22,000 8,000 6,500	3,780 3,000 7,500 1,600 10,000 22,000 8,000 6,500	698.41 .00 537.15 199.32 6,521.05 8,340.41 3,243.74 .00	221.58 .00 121.15 66.44 4,906.33 2,901.36 358.74 .00	.00 .00 .00 .00 .00 .00 .00 .00	3,081.59 3,000.00 7,500.00 6,962.85 1,400.68 3,478.95 13,659.59 4,756.26 6,500.00	18.5% .0% 7.2% 12.5% 65.2% 37.9% 37.9% 40.5% .0%
TOTAL GEN GOVT-EXECUTIVE	361,439	361,439	78,457.74	28,530.73	.00	282,981.26	21.7%
01402 GEN GOVT-FINANCIAL ADMIN							
01402 140 PERS SERV- SALARY 01402 141 SALARY/ELECTED AUDITORS 01402 153 DISABILITY & LIFE INS. 01402 156 HEALTH INSURANCE 01402 161 OASDI 01402 161 MEDICARE 01402 310 PROFESSIONAL SERVICES 01402 311 PROFESSIONAL SERVICES-NO 01402 350 INSURANCE, BONDING 01402 370 MUNIS LICENSING & MAINTE 01402 420 DUES & SUBSCRIPTIONS 01402 460 MEETINGS/CONFERENCES	153,7507503,76042,4089,5332,22985,00026,00026,0005,0009,2006002,500	153,750 750 3,760 42,408 9,533 2,229 85,000 26,000 5,000 9,200 2,500	$12,444.14 \\ .00 \\ 569.32 \\ 7,999.75 \\ 681.12 \\ 176.60 \\ 68,767.88 \\ 2,608.46 \\ .00 \\ 9,433.48 \\ .00 \\ .00 \\ .00$	3,213.38 .00 441.21 6,849.79 107.29 42.41 39,769.10 2,608.46 .00 .00 .00	- 00 - 00 - 00 - 00 - 00 - 00 - 00 - 00	141,305.86 750.00 3,190.68 34,408.25 8,851.88 2,052.40 16,232.12 23,391.54 5,000.00 -233.48 600.00 2,500.00	8.1% .0% 15.1% 18.9% 7.9% 80.9% 10.0% 102.5% .0%
TOTAL GEN GOVT-FINANCIAL ADMIN	340,730	340,730	102,680.75	53,031.64	.00	238,049.25	30.1%
01403 GEN GOVT-TAX COLLECTION							
01403 110 SALARY-ELECTED TAX OFFIC 01403 121 COMMIS-APPT'D-BP/MERC CO 01403 122 COMMIS- EIT COLLECTION 01403 123 COMMIS-LST COLLECTION 01403 161 OASDI 01403 163 MEDICARE 01403 200 SUPPLIES	17,474 15,000 61,300 7,000 1,083 253 3,000	17,474 15,000 61,300 7,000 1,083 253 3,000	4,580.91 2,466.19 13,449.94 1,901.84 284.02 66.45 2,500.06	1,892.59 691.31 2,742.66 162.81 117.34 27.45 2,500.06	.00 .00 .00 .00 .00 .00	12,893.09 12,533.81 47,850.06 5,098.16 798.98 186.55 499.94	26.2% 16.4% 21.9% 27.2% 26.2% 26.3% 83.3%
TOTAL GEN GOVT-TAX COLLECTION	105,110	105,110	25,249.41	8,134.22	.00	79,860.59	24.0%

01404 GEN GOVT-LAW

nedd Township



🐝 munis

04/20/2023 11:11 swiesner

Lower Gwynedd Township YEAR-TO-DATE BUDGET REPORT

FOR 2023 03

ć.

ACCOUNTS FOR: 01 GENERAL FUND	ORIGINAL APPROP	REVISED BUDGET	YTD ACTUAL	MTD ACTUAL	ENCUMBRANCES	AVAILABLE BUDGET	PCT USED
01404 310 LEGAL SERVICES 01404 420 DUES & SUBCRIPTIONS	120,000 175	120,000 175	22,380.72 175.00	16,328.20 .00	.00	97,619.28 .00	18.7% 100.0%
TOTAL GEN GOVT-LAW	120,175	120,175	22,555.72	16,328.20	.00	97,619.28	18.8%
01408 GEN GOVT-ENGINEER							
01408 310 PROFESSIONAL SERVICES	135,000	135,000	26,616.90	26,616.90	.00	108,383.10	19.7%
TOTAL GEN GOVT-ENGINEER	135,000	135,000	26,616.90	26,616.90	.00	108,383.10	19.7%
01409 GEN GOVT-BUILDNGS & PLANT	_						
01409 140 WAGES- INTERIOR MAINTENA 01409 153 DISABLITY & LIFE INS. 01409 156 HEALTH INSURANCE 01409 161 OASDI 01409 163 MEDICARE 01409 220 SUPPLIES 01409 320 TELEPHONE 01409 360 UTILITIES 01409 370 REPAIRS & MAINTENANCE 01409 371 REPAIR/MAINT-LANDSCAPING	$\begin{array}{r} 43,532\\ 1,435\\ 24,359\\ 2,699\\ 14,000\\ 12,500\\ 44,000\\ 135,000\\ 0\end{array}$	$\begin{array}{r} 43,532\\ 1,435\\ 24,359\\ 2,699\\ 631\\ 14,000\\ 12,500\\ 44,000\\ 135,000\\ 0\end{array}$	10,263.40 -1,314.47 10,938.81 680.70 153.04 2,887.42 3,749.19 7,693.61 10,113.08 155.93	3,170.34 -1,433.97 9,048.49 172.68 37.31 1,493.77 3,282.51 3,950.85 6,194.24 155.93	- 00 - 00 - 00 - 00 - 00 - 00 - 00 - 00	33,268.60 2,749.47 13,420.19 2,018.30 477.96 11,112.58 8,750.81 36,306.39 124,886.92 -155.93	23.6% -91.69% 44.9% 224.6% 20.0% 30.5% 30.5% 17.5%
TOTAL GEN GOVT-BUILDNGS & PLANT	278,156	278,156	45,320.71	26,072.15	.00	232,835.29	16.3%
01410 GEN GOVT-POLICE	1.1						
01410 110 SALARY OF CHIEF & LIEUTE 01410 120 SALARY OF SERGEANT & COR 01410 130 SALARY OF PATROLMAN 01410 142 CROSSING GUARD SALARY 01410 150 DISPATCH & CLERK SALARY 01410 151 MECHANIC SALARY 01410 153 DISABILITY & LIFE INS. 01410 156 HEALTH INSURANCE 01410 158 POST-RETIREMENT HEALTH B	332,485 712,081 1,843,434 15,880 91,450 33,075 52,800 504,000 15,000	332,485 712,081 1,843,434 15,880 91,450 33,075 52,800 504,000 15,000	71,348.52 141,931.18 354,538.62 4,530.89 20,710.25 8,229.40 14,373.51 154,948.54 .00	19,022.32 41,032.18 98,139.58 1,687.98 6,594.26 2,507.59 9,582.34 104,212.24 .00	.00 .00 .00 .00 .00 .00 .00 .00	261,136.48 570,149.82 1,488,895.38 11,349.11 70,739.75 24,845.60 38,426.49 349,051.46 15,000.00	21.5% 19.2% 19.2% 28.5% 22.6% 24.9% 27.2% 30.7%

|P 6 |glytdbud

- **L**

.

FOR 2023 03

ACCOUNTS FOR: 01 GENERAL FUND		REVISED BUDGET	YTD ACTUAL	MTD ACTUAL	ENCUMBRANCES	AVAILABLE BUDGET	PCT USED
01410 161 OASDI 01410 163 MEDICARE 01410 163 MEDICARE 01410 174 EDUC. TUITION REIMBURSEM 01410 181 OVERTIME SGT. & CPL. 01410 182 OVERTIME SGT. & CPL. 01410 183 OVERTIME: SPECIAL EVENTS 01410 184 SPECIAL DETAIL 01410 187 UNUSED SICK LEAVE BONUS 01410 188 FESTIVE HOLIDAY PAY 01410 200 SUPPLIES 01410 201 CENTRAL MTG. CTY. S.W.A. 01410 220 OPER. SUP: DETECTIVE DIV 01410 238 UNIFORMS 01410 239 UNIFORM CLEANING 01410 310 PHYSICAL FITNESS 01410 311 PROF. SERVICES - PENSION 01410 370 VEHICLE MAINTENANCE 01410 370 VEHICLE MAINTENANCE 01410 374 FUEL/ GASOLINE/ DIESEL 01410 420 DUES & SUBSCRIPTIONS 01410 450 CONTRACTED SERVICES 01410 460 EDUCATN/MTGS/CONFS/TRAVL 01410 480 PUBLIC PROGRAMS	$\begin{array}{c} 8,706\\ 460\\ 125,0000\\ 70,5000\\ 117,5000\\ 10,224\\ 35,5000\\ 10,224\\ 35,5000\\ 10,0000\\ 40,0000\\ 10,5000\\ 10,000\\ 53,0000\\ 10,5000\\ 53,0000\\ 53,0000\\ 53,0000\\ 10,000\\ 53,0000\\ 10,000\\ 53,0000\\ 10,000\\ 53,0000\\ 10,000\\ 1$	$10,000 \\ 46,224 \\ 5,000 \\ 3,500 \\ 25,000 \\ 10,000 \\ 40,000 \\ 4,000 \\ 80,000 \\ 10,500 \\ 20,000 \\ 55,000 \\ 55,000 \\ 0,500 \\ 20,000 \\ 55,000 \\ 0,000 \\ 55,000 \\ 0,000 \\$	1,981.84 9,184.99 .00 5,824.83 23,773.64 4,023.50 10,324.71 4,000.00 2,979.01 1,359.43 4,000.76 217.30 1,322.00 7,710.00 2,155.96 6,020.12 8,866.14 1,500.00 6,166.58 3,427.00 2,000.89	585.67 2,334.46 2,698.41 5,181.21 888.49 -7,100.00 436.94 .00 2,269.88 90.00 2,269.88 90.00 2,005.81 677.85 1,322.00 7,710.00 7,710.00 7,710.00 2,359.91 3,111.65 .00 2,092.88 1,200.00 1,664.50	- 00 - 00 - 00 - 000 - 0	6,724.16 37,275.01 15,000.00 19,175.17 46,226.36 11,500.00 13,476.50 10,000.00 35,899.29 4,550.27 -500.00 22,020.999 8,640.57 35,919.24 2,782.70 2,678.00 72,290.000 8,344.04 13,979.88 46,133.86 2,500.00 46,833.42 21,573.00 7,999.11	22.88%%%%%%%%%%%%%%%%%%%%%%%%%%%%%%%%%%
TOTAL GEN GOVT-POLICE	4,198,595	4,198,595	877,979.34	312,375.25	.00	3,320,615.66	20.9%
01411 VOLUNTEER FIRE RELIEF AID	_						
01411 000 VOL.FIRE RELIEF AID CONT	137,473	137,473	.00	.00	.00	137,473.00	.0%
TOTAL VOLUNTEER FIRE RELIEF AID	137,473	137,473	.00	.00	.00	137,473.00	.0%
01412 AMBULANCE							
01412 520 AMBULANCE CONTRIBUTION	30,000	30,000	.00	.00	.00	30,000.00	.0%
TOTAL AMBULANCE	30,000	30,000	.00	.00	.00	30,000.00	.0%
01413 GEN GOVT-CODE ENFORCEMENT							
01413 200 OFFICE SUPPLIES	200	200	.00	.00	.00	200.00	.0%

**** munis a tyler erp solution

|P 7 |glytdbud

÷

|Lower Gwynedd Township |YEAR-TO-DATE BUDGET REPORT

FOR 2023 03

1 1

ACCOUNTS FOR: 01 GENERAL FUND	ORIGINAL APPROP	REVISED BUDGET	YTD ACTUAL	MTD ACTUAL	ENCUMBRANCES	AVAILABLE BUDGET	PCT USED
01413 311 PLUMBING INSPECTOR 01413 312 FIRE SAFETY INSPECTOR	20,000	20,000 14,000	912.50 -90.75	657.00 600.00	- 00 - 00	19,087.50 14,090.75	4.6% 6%
TOTAL GEN GOVT-CODE ENFORCEMENT	34,200	34,200	821.75	1,257.00	.00	33,378.25	2.4%
01414 GEN GOVT-PLANING & ZONING	_						
01414 140 SALARY BLDG & ZONING STA 01414 153 DISABILITY & LIFE INS. 01414 156 HEALTH INSURANCE 01414 161 OASDI 01414 163 MEDICARE 01414 200 OFFICE SUPPLIES 01414 310 PROF SERV- PLANNING & ZO 01414 311 PROF SERV- UCC INSPECTIN 01414 313 PROF SERV- ENGINEERING 01414 314 PROF SERV- LEGAL (ZHB) 01414 315 PROF SERV- LEGAL OTHER 01414 316 PROF SERV- GIS/PERMIT P 01414 340 ADVERTISNG/PRINTNG/BINDN 01414 460 MEETINGS/CONFERENCES	180,2502,42049,66511,1762,6142,500200,00050,00050,00020,00030,00015,0001,000	$180,250 \\ 2,420 \\ 49,665 \\ 11,176 \\ 2,614 \\ 2,5000 \\ 25,000 \\ 200,000 \\ 50,000 \\ 50,000 \\ 30,000 \\ 15,000 \\ 1,000 \\ $	$\begin{array}{c} 27,346.18\\ 604.92\\ 8,643.23\\ 1,622.84\\ 379.56\\ 598.25\\ 4,695.00\\ 29,302.50\\ 10,791.27\\ 400.00\\ 3,200.00\\ 643.22\\ 475.00 \end{array}$	$\begin{array}{r}9,250.02\\403.28\\6,752.91\\501.00\\117.18\\535.32\\4,695.00\\17,709.50\\10,791.27\\200.00\\3,200.00\\3,200.00\\225.00\end{array}$.00 .00 .00 .00 .00 .00 .00 .00 .00 .00	$152,903.82\\1,815.08\\41,021.77\\9,553.16\\2,234.44\\1,901.75\\20,305.00\\170,697.50\\39,208.73\\49,600.00\\20,000.00\\26,800.00\\14,356.78\\525.00$	15.0888 14.5888 14.5888 14.5888 14.6888 14.6888 10.3888 10.3888 10.3888 10.3888 10.3888 10.3888 10.3888 10.
TOTAL GEN GOVT-PLANING & ZONING	639,625	639,625	88,701.97	54,380.48	.00	550,923.03	13.9%
01415 GEN GOVT-EMERGNCY MANGMNT	-						
01415 200 SUPPLIES 01415 460 TRAINING	200 500	200 500	.00	.00	- 00 - 00	200.00	.0% .0%
TOTAL GEN GOVT-EMERGNCY MANGMNT	700	700	.00	.00	.00	700.00	.0%
01427 SANITATN-SOLID WASTE DISP	_						
01427 300 RECYCLING PROGRAM	8,000	8,000	.00	.00	.00	8,000.00	.0%
TOTAL SANITATN-SOLID WASTE DISP	8,000	8,000	-00	.00	.00	8,000.00	.0%
01430 PUB WORKS-HIGHWAY RDS STS	_					4	
01430 140 PERS SERV-SLRY HWY CREW	472,702	472,702	70,950.13	24,918.41	.00	401,751.87	15.0%

* munis a tyler ero solution

|P 8 |glytdbud

wier erp solution

04/20/2023 11:11 swiesner

FOR 2023 03

ACCOUNTS FOR: 01 GENERAL FUND	ORIGINAL APPROP	REVISED BUDGET	YTD ACTUAL	MTD ACTUAL	ENCUMBRANCES	AVAILABLE BUDGET	PCT USED
01430 153 DISABLITY & LIFE INS. 01430 156 HEALTH INSURANCE 01430 161 OASDI 01430 163 MEDICARE 01430 220 HWY MAINT-GEN SERV/SUPPL 01430 238 CLOTHING & UNIFORMS 01430 260 SMALL TOOLS/MINOR EQUIPM 01430 261 SMALL TOOLS - REPAIRS 01430 320 COMMUNICATION 01430 374 FUEL/ GASOLINE/ DIESEL 01430 450 CONTRACT SERV - MOWING 01430 460 MEETINGS/CONFERENCES	10,160 157,015 29,307 6,854 13,500 4,000 3,500 1,000 2,000 15,000 2,000	$10,160 \\ 157,015 \\ 29,307 \\ 6,854 \\ 13,500 \\ 4,000 \\ 3,500 \\ 1,000 \\ 2,000 \\ 18,000 \\ 15,000 \\ 2,000 \\ 15,000 \\ 2,000 \\ 15,000 \\ 2,000 \\ 15,000 \\ 2,000 \\ 15,000 \\ 2,000 \\ 15,000 \\ 2,000 \\ 15,000 \\ 2,000 \\ 15,000 \\ 2,000 \\ 15,000 \\ 2,000 \\ 15,000 \\ 2,000 \\ 15,000 \\ 2,000 \\ 15,000 \\ 2,000 \\ 15,000 \\ 2,000 \\ 15,000 \\ 2,000 \\ 10,000 \\ 1$	2,955.43 53,589.92 4,389.50 1,026.50 1,637.06 2,145.08 189.00 129.00 186.75 3,030.49 .00 271.40	$\begin{array}{c} 2,034.36\\ 39,564.08\\ 1,405.88\\ 328.75\\ 986.50\\ 2,015.15\\ 189.00\\ 129.00\\ 91.59\\ 1,803.88\\ .00\\ 271.40\end{array}$.00 .00 .00 .00 .00 .00 .00 .00 .00 .00	7,204.57 103,425.08 24,917.50 5,827.50 11,862.94 1,854.92 3,311.00 1,813.25 14,969.51 15,000.00 1,728.60	29.1% 34.1% 15.0% 12.1% 53.6% 12.9% 12.9% 12.9% 16.8% .0% 13.6%
TOTAL PUB WORKS-HIGHWAY RDS STS	735,038	735,038	140,500.26	73,738.00	.00	594,537.74	19.1%
01431 CLEANING STREETS & GUTTERS							
01431 450 CONTRACTED SERVICES	10,000	10,000	.00	.00	.00	10,000.00	.0%
TOTAL CLEANING STREETS & GUTTERS	10,000	10,000	.00	.00	.00	10,000.00	.0%
01432 PUBLC WORKS-SNOW/ICE REMV							
01432 140 SNOW/ICE REMOVAL-SALARY 01432 161 OASDI 01432 163 MEDICARE 01432 220 SNOW/ICE REMOVAL-SUPPLIE 01432 262 WINTER MAINT EQUIPMENT	40,000 0 4,000 4,000	40,000 0 4,000 4,000	3,827.47 232.69 54.42 26.99 255.74	597.62 37.04 8.67 .00 .00	.00 .00 .00 .00	36,172.53 -232.69 -54.42 3,973.01 3,744.26	9.6% 100.0% 100.0% .7% 6.4%
TOTAL PUBLC WORKS-SNOW/ICE REMV	48,000	48,000	4,397.31	643.33	.00	43,602.69	9.2%
01433 PUBLIC WORKS TRAFFIC	_						
01433 000 TRAFFIC SIGNALS 01433 010 STREET SIGNS 01433 200 TRAFFIC PAINT 01433 360 TRAFFIC SIGNAL UTILITIES	20,000 5,500 4,500 4,000	20,000 5,500 4,500 4,000	7,994.56 5,307.44 .00 729.75	7,359.56 3,816.90 .00 361.90	.00 .00 .00	12,005.44 192.56 4,500.00 3,270.25	40.0% 96.5% .0% 18.2%
TOTAL PUBLIC WORKS TRAFFIC	34,000	34,000	14,031.75	11,538.36	.00	19,968.25	41.3%

|P 9 |glytdbud

.

* munis: a tyler erp solution

04/20/2023 11:11 swiesner

|P 10 |glytdbud

ACCOUNTS FOR: 01 GENERAL FUND	ORIGINAL APPROP	REVISED BUDGET	YTD ACTUAL	MTD ACTUAL	ENCUMBRANCES	AVAILABLE BUDGET	PCT USED
01434 PUBLC WORKS-STREET LGHTNG	_						
01434 360 STREET LIGHT UTILITIES 01434 370 ST.LIGHT REPAIRS, MAINTE	2,500 1,200	2,500 1,200	369.63 .00	186.90 .00	- 00 - 00	2,130.37 1,200.00	14.8% .0%
TOTAL PUBLC WORKS-STREET LGHTNG	3,700	3,700	369.63	186.90	.00	3,330.37	10.0%
01436 STORM SEWERS AND DRAINS							
01436 245 STORM SEWER & DRAIN SUPP	17,500	17,500	7,999.28	7,999.28	.00	9,500.72	45.7%
TOTAL STORM SEWERS AND DRAINS	17,500	17,500	7,999.28	7,999.28	.00	9,500.72	45.7%
01437 PUBLC WORKS-REPR TOOL&MAC	_						
01437 151 WAGES- MECHANIC 01437 156 HEALTH INSURANCE 01437 161 OASDI 01437 163 MEDICARE 01437 200 MECHANIC/SHOP SUPPLIES 01437 261 REPAIR TOOLS AND MACH	37,800 12,992 2,344 548 6,000 17,500	37,800 12,992 2,344 548 6,000 17,500	6,485.48 8,412.75 415.54 97.18 2,538.64 2,595.91	690.53 6,572.84 32.81 7.68 1,358.67 1,364.69	.00 .00 .00 .00 .00	31,314.52 4,579.25 1,928.46 450.82 3,461.36 14,904.09	17.2% 64.8% 17.7% 17.7% 42.3% 14.8%
TOTAL PUBLC WORKS-REPR TOOL&MAC	77,184	77,184	20,545.50	10,027.22	.00	56,638.50	26.6%
01438 PUBLC WORKS-HIGHWAY MAINT							
01438 245 HIGHWAY MAINT SUPPLIES	15,500	15,500	3,563.50	3,132.85	.00	11,936.50	23.0%
TOTAL PUBLC WORKS-HIGHWAY MAINT	15,500	15,500	3,563.50	3,132.85	.00	11,936.50	23.0%
01461 CONSERVATION NATURAL RESOURCES							
01461 001 CONSERVATION EXPENSE	20,000	20,000	859.75	639.85	.00	19,140.25	4.3%
TOTAL CONSERVATION NATURAL RESOUR	20,000	20,000	859.75	639.85	.00	19,140.25	4.3%

🐁 munis

|P 11 |glytdbud

٠

04/20/2023 11:11 swiesner

Ň

.

ACCOUNTS FOR: 01 GENERAL FUND	ORIGINAL APPROP	REVISED BUDGET	YTD ACTUAL	MTD ACTUAL	ENCUMBRANCES	AVAILABLE BUDGET	PCT USED
01486 INSURANCE	_						
01486 351 LIABILITY-DVIT 01486 354 WORKER'S COMPENSATION	45,407 17,131	45,407 17,131	13,112.00 4,796.18	.00 497.24	.00	32,295.00 12,334.82	28.9% 28.0%
TOTAL INSURANCE	62,538	62,538	17,908.18	497.24	.00	44,629.82	28.6%
01487 EMPLOYEE BENEFITS	_						
01487 157 HEALTH CONTINGENCY 01487 158 Health Insurance Opt Out 01487 161 OASDI 01487 162 UNEMPLOYMENT COMPENSATIO 01487 163 MEDICARE 01487 197 DEFINED CONTRIBUTION PEN	8,775 52,958 1,855 300 768 22,647	8,775 52,958 1,855 300 768 22,647	360.00 00 330.71 00 77.41 4,785.52	-4,741.80 .00 .00 .00 1,283.42	- 00 - 00 - 00 - 00 - 00	8,415.00 52,958.00 1,524.29 300.00 690.59 17,861.48	4.1% .0% 17.8% .0% 10.1% 21.1%
TOTAL EMPLOYEE BENEFITS	87,303	87,303	5,553.64	-3,458.38	.00	81,749.36	6.4%
01491 PRIOR YEAR EXPENDITURE							
01491 000 REFUND PRIOR YEAR REVENU	2,000	2,000	.00	.00	.00	2,000.00	.0%
TOTAL PRIOR YEAR EXPENDITURE	2,000	2,000	.00	.00	.00	2,000.00	.0%
01492 INTERFUND OPERATING TRANS	_						
01492030TRANSFER TO FIRE PROTECT01492050TRANS TO RECREATION FUND01492300TRANS TO CAPITAL RESERVE01492330TRANSFER TO TRAFFIC IMPA01492600TRANS TO POLICE PENSION01492610TRANSFER TO OPEB FUND01492650TRANS TO NON-UNIF PENSIO	165,000 200,000 600,000 700,000 289,369 25,000 3,792	165,000 200,000 600,000 700,000 289,369 25,000 3,792	.00 600,000.00 .00 .00 .00	.00 600,000.00 .00 .00 .00	- 00 - 00 - 00 - 00 - 00 - 00 - 00	165,000.00 200,000.00 700,000.00 289,369.00 25,000.00 3,792.00	.0% .0% 100.0% .0% .0% .0%
TOTAL INTERFUND OPERATING TRANS	1,983,161	1,983,161	600,000.00	600,000.00	.00	1,383,161.00	30.3%
TOTAL GENERAL FUND	-392,221	-392,221	-93,385.04	700,441.42	.00	-298,835.96	23.8%
TOTAL REVENUES TOTAL EXPENSES		-10,050,815 9,658,594	-2,212,593.73 2,119,208.69	-553,148.75 1,253,590.17	.00	-7,838,221.27 7,539,385.31	

wier erp solution

04/20/2023 11:11 swiesner

ACCOUNTS FOR: 02 STREET LIGHT FUND	ORIGINAL APPROP	REVISED BUDGET	YTD ACTUAL	MTD ACTUAL	ENCUMBRANCES	AVAILABLE BUDGET	PCT USED
02301 REAL ESTATE TAXES							
02301 100 CURRENT REAL ESTATE TAXE	-16,800	-16,800	-3,182.23	-2,935.08	.00	-13,617.77	18.9%
TOTAL REAL ESTATE TAXES	-16,800	-16,800	-3,182.23	-2,935.08	.00	-13,617.77	18.9%
02341 INTEREST EARNINGS							
02341 000 INTEREST EARNINGS	-500	-500	-272.98	-97.06	.00	-227.02	54.6%
TOTAL INTEREST EARNINGS	-500	-500	-272.98	-97.06	.00	-227.02	54.6%
02434 PUBLC WORKS-STREET LGHTNG							
02434 371 R/M PEN AMBLER DISTRICT 02434 372 R/M PENLLYN DISTRICT 02434 373 R/M TREWELLYN ESTATE DIS 02434 374 R/M WOODED POND DISTRICT 02434 375 R/M FOXFIELD RESERVE DIS 02434 376 R/M POLO CLUB DISTRICT 02434 377 R/M BETHLEHEM DISTRICT 02434 378 R/M CEDAR HILL EST DISTR 02434 379 R/M GWYNEDD RESERVE DIST 02434 380 R/M GWYNEDD RESERVE DIST 02434 381 R/M WALNUT FARMS DISTRICT 02434 382 R/M GWYNN OAKS DISTRICT 02434 383 R/M WISTER WOOD DISTRICT	- 3,700 1,900 725 115 415 820 4,000 565 115 855 380 115 72	3,700 1,900 725 115 415 824 4,000 565 115 855 380 115 72	$\begin{array}{c} 419.21\\ 321.03\\ 89.00\\ 8.30\\ 75.73\\ 136.49\\ 348.14\\ 83.56\\ 16.65\\ 58.33\\ 58.30\\ 16.64\\ 13.28 \end{array}$	$\begin{array}{c} 212.26\\ 159.37\\ 44.23\\ 8.30\\ 37.71\\ 30.55\\ 172.15\\ 41.35\\ 8.32\\ 29.12\\ 28.51\\ 8.23\\ 6.64 \end{array}$.00 .00 .00 .00 .00 .00 .00 .00 .00 .00	$\begin{array}{c} 3,280.79\\ 1,578.97\\ 636.00\\ 106.70\\ 339.27\\ 687.51\\ 3,651.86\\ 481.44\\ 98.35\\ 796.67\\ 321.70\\ 98.36\\ 58.72 \end{array}$	1162 1162 1162 1162 1162 1168
TOTAL PUBLC WORKS-STREET LGHTNG	13,781	13,781	1,644.66	786.74	.00	12,136.34	11.9%
TOTAL STREET LIGHT FUND	-3,519	-3,519	-1,810.55	-2,245.40	.00	-1,708.45	51.5%
TOTAL REVENUES TOTAL EXPENSES	-17,300 13,781	-17,300 13,781	-3,455.21 1,644.66	-3,032.14 786.74	.00	-13,844.79 12,136.34	

00	munis:
0.00	
<u> </u>	a tyler ero solution

.

P 13 glytdbud

ACCOUNTS FOR: 03 FIRE PROTECTION FUND	ORIGINAL APPROP	REVISED BUDGET	YTD ACTUAL	MTD ACTUAL	ENCUMBRANCES	AVAILABLE BUDGET	PCT USED
03301 REAL ESTATE TAXES							
03301 100 CURRENT REAL ESTATE TAXE 03301 600 INTERIM REAL ESTATE TAXE	-199,400 -700	-199,400 -700	-20,041.52 -156.32	-18,540.77	.00 .00	-179,358.48 -543.68	10.1% 22.3%
TOTAL REAL ESTATE TAXES	-200,100	-200,100	-20,197.84	-18,540.77	.00	-179,902.16	10.1%
03341 INTEREST EARNINGS							
03341 000 INTEREST EARNINGS	-2,400	-2,400	-1,874.79	-671.20	.00	-525.21	78.1%
TOTAL INTEREST EARNINGS	-2,400	-2,400	-1,874.79	-671.20	.00	-525.21	78.1%
03392 INTERFUND OPERATING TRANSFER							
03392 010 TRANSFER FROM GENERAL FU	-165,000	-165,000	.00	.00	.00	-165,000.00	.0%
TOTAL INTERFUND OPERATING TRANSFE	-165,000	-165,000	.00	.00	.00	-165,000.00	.0%
03480 INTERGOVERNMENTAL EXPENSE	_						
03480 900 N PENN VOL FIRE CO 03480 910 WISSAHICKON VOL FIRE CO	60,750 141,750	60,750 141,750	.00	.00	.00	60,750.00 141,750.00	.0% .0%
TOTAL INTERGOVERNMENTAL EXPENSE	202,500	202,500	.00	.00	.00	202,500.00	.0%
03489 OTHER EXPENDITURES							
03489 351 LIABILITY INS - WISSAHIC 03489 354 WORKERS COMP - WISSAHICK 03489 355 WRKS COMP INS N.PENN 03489 900 CONTRIBUTION TO N. PENN 03489 910 CONTRIBUTION TO WISSAHIC	3,700 14,500 15,200 34,300 97,300	3,700 14,500 15,200 34,300 97,300	- 00 - 00 - 00 - 00 - 00	- 00 - 00 - 00 - 00 - 00	.00 .00 .00 .00 .00	3,700.00 14,500.00 15,200.00 34,300.00 97,300.00	- 0% - 0% - 0% - 0%
TOTAL OTHER EXPENDITURES	165,000	165,000	.00	.00	.00	165,000.00	.0%

Lower Gwynedd Township YEAR-TO-DATE BUDGET REPORT

FOR 2023 03

.

ACCOUNTS FOR: 03 FIRE PROTECT	'ION FUND	ORIGINAL APPROP	REVISED BUDGET	YTD ACTUAL	MTD ACTUAL	ENCUMBRANCES	AVAILABLE BUDGET	PCT USED
TOTAL FIRE PROTE	CTION FUND	0	0	-22,072.63	-19,211.97	.00	22,072.63	100.0%
	TOTAL REVENUES TOTAL EXPENSES	-367,500 367,500	-367,500 367,500	-22,072.63	-19,211.97 .00	.00	-345,427.37 367,500.00	

*** munis a tyler erp solution

|P 14 |glytdbud

1 1

1000	inis
0000	

|P 15 |glytdbud

04/20/2023 11:11 swiesner

. i.

.

ACCOUNTS FOR: 04 FIRE HYDRANT FUND	ORIGINAL APPROP	REVISED BUDGET	YTD ACTUAL	MTD ACTUAL	ENCUMBRANCES	AVAILABLE BUDGET	PCT USED
04301 REAL ESTATE TAXES							
04301 100 CURRENT REAL ESTATE TAXE 04301 600 INTERIM REAL ESTATE TAXE	-41,000 -200	-41,000	-2,502.74	-2,162.26	.00	-38,497.26 -199.88	6.1% .1%
TOTAL REAL ESTATE TAXES	-41,200	-41,200	-2,502.86	-2,162.26	.00	-38,697.14	6.1%
04341 INTEREST EARNINGS							
04341 000 INTEREST EARNINGS	-1,200	-1,200	-765.66	-271.87	.00	-434.34	63.8%
TOTAL INTEREST EARNINGS	-1,200	-1,200	-765.66	-271.87	.00	-434.34	63.8%
04411 GEN GOVT-FIRE							
04411 360 RENTAL HYDRANT SERVICE	42,700	42,700	18,686.12	18,686.12	.00	24,013.88	43.8%
TOTAL GEN GOVT-FIRE	42,700	42,700	18,686.12	18,686.12	.00	24,013.88	43.8%
TOTAL FIRE HYDRANT FUND	300	300	15,417.60	16,251.99	.00	-15,117.60	5139.2%
TOTAL REVENUES TOTAL EXPENSES	-42,400 42,700	-42,400 42,700	-3,268.52 18,686.12	-2,434.13 18,686.12	.00	-39,131.48 24,013.88	

	-		
0.0	nn)		2
000	000		9
~			

|Lower Gwynedd Township |YEAR-TO-DATE BUDGET REPORT

|P 16 |glytdbud

.

.

ACCOUNTS FOR: 05 RECREATION FUND	ORIGINAL APPROP	REVISED BUDGET	YTD ACTUAL	MTD ACTUAL	ENCUMBRANCES	AVAILABLE BUDGET	PCT USED
05301 REAL ESTATE TAXES	_						
05301 100 CURRENT REAL ESTATE TAXE 05301 600 INTERIM REAL ESTATE TAXE	-390,000 -1,500	-390,000 -1,500	-39,090.48 -337.25	-36,192.97 .00	- 00 - 00	-350,909.52 -1,162.75	10.0% 22.5%
TOTAL REAL ESTATE TAXES	-391,500	-391,500	-39,427.73	-36,192.97	.00	-352,072.27	10.1%
05341 INTEREST EARNINGS					4		
05341 000 INTEREST EARNING	-4,200	-4,200	-2,459.58	-876.61	.00	-1,740.42	58.6%
TOTAL INTEREST EARNINGS	-4,200	-4,200	-2,459.58	-876.61	.00	-1,740.42	58.6%
05361 DEPT EARNINGS-GEN GOVT							
05361 360 RECREATION IMPACT FEE	-24,340	-24,340	.00	.00	.00	-24,340.00	.0%
TOTAL DEPT EARNINGS-GEN GOVT	-24,340	-24,340	.00	.00	.00	-24,340.00	.0%
05367 CULTURE-RECREATION							
05367 300 PARK RESERVATIONS 05367 400 PROGRAM FEES 05367 410 PIKE FEST 05367 500 CONTRIBUTIONS 05367 800 SUMMER CAMP FEES 05367 900 TICKET SALE COMMISSION	-5,000 -2,000 -5,000 -12,000 -20,000 -200	-5,000 -2,000 -5,000 -12,000 -20,000 -200	-620.00 -6,695.00 -2,050.00 -1,395.00 75.00	-620.00 -3,168.00 -1,300.00 .00 .00	.00 .00 .00 .00 .00	-4,380.00 4,695.00 -2,950.00 -12,000.00 -18,605.00 -275.00	12.4% 334.8% 41.0% .0% 7.0% -37.5%
TOTAL CULTURE-RECREATION	-44,200	-44,200	-10,685.00	-5,088.00	.00	-33,515.00	24.2%
05387 CONTRIBUTION							
05387 100 FRIENDS OF PARKS & TRAIL	-100	-100	-25.00	-25.00	.00	-75.00	25.0%
TOTAL CONTRIBUTION	-100	-100	-25.00	-25.00	.00	-75.00	25.0%

vier erp solution

|P 17 |glytdbud

•

04/20/2023 11:11 swiesner

.

.

ACCOUNTS FOR: 05 RECREATION FUND	ORIGINAL APPROP	REVISED BUDGET	YTD ACTUAL	MTD ACTUAL	ENCUMBRANCES	AVAILABLE BUDGET	PCT USED
05392 INTERFUND OPERING TRANS							
05392 010 TRANS FROM GENERAL FUND	-200,000	-200,000	.00	.00	.00	-200,000.00	.0%
TOTAL INTERFUND OPERING TRANS	-200,000	-200,000	.00	.00	.00	-200,000.00	.0%
05437 REPAIR TOOLS & MACHINERY	_						
05437 370 REPAIR TOOLS & MACHINERY 05437 374 FUEL/ GASOLINE/ DIESEL	7,000 5,000	7,000 5,000	1,530.66 528.60	1,033.06 528.60	.00	5,469.34 4,471.40	21.9% 10.6%
TOTAL REPAIR TOOLS & MACHINERY	12,000	12,000	2,059.26	1,561.66	.00	9,940.74	17.2%
05451 CULTURE-RECREATION ADMIN	_						
05451 120 RECREATION ADMINSALARY 05451 153 DISABLITY & LIFE INS. 05451 156 HEALTH INSURANCE 05451 161 OASDI 05451 163 MEDICARE 05451 200 OFFICE SUPPLIES 05451 220 OPERATING SUPPLIES 05451 320 COMMUNICATION 05451 330 TRAVEL 05451 340 ADVERTISING & PRINTING 05451 420 DUES, SUB & MEMBERSHIPS 05451 460 MEETINGS/CONFERENCES	$\begin{array}{c} 94,534\\ 2,050\\ 37,490\\ 5,861\\ 1,371\\ 450\\ 100\\ 2,500\\ 100\\ 2,500\\ 100\\ 2,500\\ 100\\ 2,500\\ 1,500\end{array}$	94,534 2,050 37,490 5,861 1,371 450 100 2,500 100 2,500 1,500	$19,807.64 \\ 512.31 \\ 13,554.62 \\ 1,228.74 \\ 287.37 \\ 149.93 \\ 00 \\ 522.24 \\ 00 \\ 444.68 \\ 300.00 \\ .$	$5,942.28 \\ 341.54 \\ 10,354.10 \\ 368.92 \\ 86.29 \\ 29.74 \\ .00 \\ 252.43 \\ .00 \\ 17.50 \\ .0$	- 00 - 00 - 00 - 00 - 00 - 00 - 00 - 00	74,726.361,537.6923,935.384,632.261,083.63300.07100.001,977.76100.001,555.32150.001,500.00	21.0% 25.0% 36.2% 21.0% 33.3% 20.9% 20.9% 22.2% 66.7% .0%
TOTAL CULTURE-RECREATION ADMIN	148,406	148,406	36,807.53	17,392.80	.00	111,598.47	24.8%
05452 SUMMER CAMP							
05452 141 WAGES-SUMMER PROGRAM 05452 161 OASDI 05452 163 MEDICARE 05452 213 FIELD TRIPS	12,000 744 168 750	12,000 744 168 750	- 00 - 00 - 00 - 00	- 00 - 00 - 00 - 00	- 00 - 00 - 00 - 00	12,000.00 744.00 168.00 750.00	.0% .0% .0% .0%

Lower Gwynedd Township YEAR-TO-DATE BUDGET REPORT

FOR 2023 03

ACCOUNTS FOR: D5 RECREATION FUND	ORIGINAL APPROP	REVISED BUDGET	YTD ACTUAL	MTD ACTUAL	ENCUMBRANCES	AVAILABLE BUDGET	PCT USED
05452 221 SUPPLIES-SUMMER CAMP	1,000	1,000	.00	.00	.00	1,000.00	.0%
TOTAL SUMMER CAMP	14,662	14,662	.00	.00	.00	14,662.00	.0%
05453 RECREATION EVENTS							
05453 141 PIKE FEST CONTRACTED SRV 05453 247 PIKE FEST OPERATING SPPL 05453 300 EVENTS/ACTIVITIES	9,500 3,000 7,000	9,500 3,000 7,000	1,405.00 .00 619.59	1,405.00 .00 .00	- 00 - 00 - 00	8,095.00 3,000.00 6,380.41	14.8% .0% 8.9%
TOTAL RECREATION EVENTS	19,500	19,500	2,024.59	1,405.00	.00	17,475.41	10.4%
05454 PARKS							
05454 140 WAGES - PARK ATTENDANTS 05454 141 WAGES-MAINTENANCE 05454 153 DISABILITY & LIFE INS. 05454 156 HEALTH INSURANCE 05454 161 OASDI 05454 163 MEDICARE 05454 220 OPERATING SUPPLIES BLDGS 05454 220 OPERATING SUPPLIES BLDGS 05454 221 ATHLETIC FIELD MAINTENAN 05454 238 CLOTHING & UNIFORMS 05454 250 PLAYGROUNDS - MULCH & RE 05454 320 COMMUNICATION 05454 361 UTILITIES 05454 372 MATERIALS & SUPPLIES PAR 05454 373 PARK BUILDING MAINTENANC 05454 380 RENTALS - EQUIPMENT 05454 450 CONTRACTED SERVICES 05454 450 CONTRACTED SERVICES 05454 460 CONFERENCE, TRAINING 05454 720 REPAIRS & IMPROVEMENT	18,500198,1164,18523,67012,2832,8734,50015,0001,7508,0001,00014,00014,00014,00014,0005,5004,00065,7711,50025,000	$18,500 \\198,116 \\4,185 \\23,670 \\12,283 \\2,873 \\4,500 \\15,000 \\1,750 \\8,000 \\1,000 \\1,000 \\1,000 \\1,000 \\1,000 \\1,000 \\1,000 \\1,000 \\1,000 \\1,000 \\1,000 \\1,000 \\1,000 \\1,000 \\1,000 \\1,000 \\1,000 \\25,000 \\25,000 \\25,000 \\25,000 \\1,000 \\25,000 \\1,0$	1,137.67 49,854.23 970.05 12,565.12 3,148.94 736.47 00 6,247.60 1,115.93 106.68 354.96 1,049.00 120.00 981.80 4,104.65	$\begin{array}{c} 637.78\\ 12,307.21\\ 684.65\\ 10,176.84\\ 730.28\\ 170.80\\ .00\\ 6,247.60\\ 1,115.93\\ .00\\ 39.63\\ 1,608.63\\ .00\\ 354.96\\ 940.00\\ .00\\ 656.80\\ 2,873.64\end{array}$	- 00 - 00 - 00 - 000 - 0	$\begin{array}{c} 17,362.33\\ 148,261.77\\ 3,214.95\\ 11,104.88\\ 9,134.06\\ 2,136.53\\ 4,500.00\\ 8,752.40\\ 634.07\\ 8,000.00\\ 877.56\\ 11,114.67\\ 5,393.32\\ 4,65.04\\ 2,951.00\\ 180.00\\ 65,771.00\\ 518.20\\ 20,895.35\end{array}$	6.25%%%%%%%%%%%%%%%%%%%%%%%%%%%%%%%%%%%%
TOTAL PARKS	410,948	410,948	85,500.87	38,544.75	.00	325,447.13	20.8%
05456 YOUTH PROGRAMS							
05456 210 SUPPLIES - YOUTH PROGRAM	100	100	.00	.00	.00	100.00	.0%

• munis

|P 18 |glytdbud

**** munis

|P 19 |glytdbud

04/20/2023 11:11 swiesner

.

ORIGINAL APPROP	REVISED BUDGET	YTD ACTUAL	MTD ACTUAL	ENCUMBRANCES	AVAILABLE BUDGET	PCT USED
1,000	1,000	.00	.00	.00	1,000.00	.0%
1,100	1,100	.00	.00	.00	1,100.00	.0%
1,000 500	1,000	1,215.00	.00	.00 .00	-215.00 500.00	121.5% .0%
1,500	1,500	1,215.00	.00	.00	285.00	81.0%
6,986 7,907	6,986 7,907	937.00 3,968.26	.00 1,984.13	.00	6,049.00 3,938.74	13.4% 50.2%
. 14,893	14,893	4,905.26	1,984.13	.00	9,987.74	32.9%
4,000 10,000 868 203	4,000 10,000 868 203	155.70 .00 .00	-1,194.30 .00 .00	.00 .00 .00	3,844.30 10,000.00 868.00 203.00	3.9% .0% .0%
						23.3%
						12.3%
						-///.6%
	-664,340 653,580	-52,597.31 136,272.41	-42,182.58 60,910.94	- 00	-611,742.69 517,307.59	
	APPROP 1,000 1,100 1,000 1,000 1,500 1,500 1,500 6,986 7,907 14,893 4,000 10,000 868 203 15,500 30,571 -10,760 ES -664,340	APPROP BUDGET 1,000 1,000 1,100 1,100 1,000 1,000 1,000 1,000 1,000 1,000 1,000 1,000 1,500 1,500 1,500 1,500 1,500 1,500 14,893 14,893 4,000 4,000 10,000 10,000 868 203 203 15,500 30,571 30,571 -10,760 -10,760 ES -664,340	APPROP BUDGET YTD ACTUAL 1,000 1,000 .00 1,100 1,100 .00 1,000 1,000 .00 1,000 1,000 1,215.00 1,500 1,500 1,215.00 1,500 1,500 1,215.00 1,907 7,907 3,968.26 14,893 14,893 4,905.26 4,000 4,000 155.70 10,000 10,000 .00 203 203 .00 15,500 15,500 3,604.20 30,571 30,571 3,759.90 -10,760 -10,760 83,675.10 ES -664,340 -52,597.31	APPROP BUDGET YTD ACTUAL MTD ACTUAL 1,000 1,000 .00 .00 1,100 1,100 .00 .00 1,000 1,000 1,215.00 .00 1,000 1,500 1,215.00 .00 1,500 1,500 1,215.00 .00 1,500 1,500 1,215.00 .00 1,500 1,500 1,215.00 .00 1,500 1,500 1,215.00 .00 1,500 1,500 1,215.00 .00 1,500 1,500 1,215.00 .00 1,500 1,500 1,215.00 .00 14,893 14,893 4,905.26 1,984.13 4,000 16,000 .00 .00 203 203 .00 .00 203 203 .00 .00 30,571 3,604.20 1,216.90 30,571 30,571 3,759.90 22.60 -10,760 -10,760 </td <td>$\begin{tabular}{ c c c c c c c c c c c c c c c c c c c$</td> <td>APPROP BUDGET YTD ACTUAL MTD ACTUAL ENCUMBRANCES BUDGET 1,000 1,000 .00 .00 .00 .00 1,000.00 1,100 1,100 .00 .00 .00 .00 1,000.00 1,000 1,000 .00 .00 .00 .00 1,100.00 1,000 1,000 1,215.00 .00 .00 .00 500.00 1,500 1,500 1,215.00 .00 .00 .00 500.00 1,500 1,500 1,215.00 .00 .00 .00 285.00 4,907 7,907 3,968.26 1,984.13 .00 3,938.74 14,893 14,893 4,905.26 1,984.13 .00 9,987.74 4,0000 4,000 155.70 -1,194.30 .00 .00 .688.00 203 .00 .00 .00 .00 .00 .00 .00 .00 .00 .00 .00 .00</td>	$\begin{tabular}{ c c c c c c c c c c c c c c c c c c c$	APPROP BUDGET YTD ACTUAL MTD ACTUAL ENCUMBRANCES BUDGET 1,000 1,000 .00 .00 .00 .00 1,000.00 1,100 1,100 .00 .00 .00 .00 1,000.00 1,000 1,000 .00 .00 .00 .00 1,100.00 1,000 1,000 1,215.00 .00 .00 .00 500.00 1,500 1,500 1,215.00 .00 .00 .00 500.00 1,500 1,500 1,215.00 .00 .00 .00 285.00 4,907 7,907 3,968.26 1,984.13 .00 3,938.74 14,893 14,893 4,905.26 1,984.13 .00 9,987.74 4,0000 4,000 155.70 -1,194.30 .00 .00 .688.00 203 .00 .00 .00 .00 .00 .00 .00 .00 .00 .00 .00 .00

* munis a tyler erp solution

04/20/2023 11:11 swiesner

|Lower Gwynedd Township |YEAR-TO-DATE BUDGET REPORT

|P 20 |glytdbud

ACCOUNTS FOR: 08 SEWER FUND	ORIGINAL APPROP	REVISED BUDGET	YTD ACTUAL	MTD ACTUAL	ENCUMBRANCES	AVAILABLE BUDGET	PCT USED
08341 INTEREST EARNINGS							
08341 000 INTEREST EARNINGS	-35,000	-35,000	-16,655.38	-5,932.10	.00	-18,344.62	47.6%
TOTAL INTEREST EARNINGS	-35,000	-35,000	-16,655.38	-5,932.10	.00	-18,344.62	47.6%
08361 DEPT EARNINGS-GEN GOVT							
08361 370 ADMIN FEE FOR ENGINEERIN 08361 450 GIS PARCEL INTEGRATION F	-600 -300	-600 -300	.00	.00	.00	-600.00 -300.00	.0% .0%
TOTAL DEPT EARNINGS-GEN GOVT	-900	-900	.00	.00	.00	-900.00	.0%
08364 DEPT EARNGS-SANITATION							
08364 110 SEWER CONNECTION PERMITS 08364 111 TAP IN FEE 08364 120 SEWER USE CHARGE 08364 130 BY-PASS METER CHARGES	-7,800 -155,568 -2,700,000 -3,900	-7,800 -155,568 -2,700,000 -3,900	-500.00 -5,556.00 -771,320.94 .00	.00 -5,556.00 3,189.81 .00	.00 .00 .00	-7,300.00 -150,012.00 -1,928,679.06 -3,900.00	6.4% 3.6% 28.6% .0%
TOTAL DEPT EARNGS-SANITATION	-2,867,268	-2,867,268	-777,376.94	-2,366.19	.00	-2,089,891.06	27.1%
08383 ASSESSMENT CHARGES							
08383 100 SEWER ASSESSMENTS	-1,000	-1,000	-600.00	.00	.00	-400.00	60.0%
TOTAL ASSESSMENT CHARGES	-1,000	-1,000	-600.00	.00	.00	-400.00	60.0%
08402 GEN GOVT-FINANCIAL ADMIN							
08402 310 FINANCIAL SERVICES	20,000	20,000	7,216.85	231.13	.00	12,783.15	36.1%
TOTAL GEN GOVT-FINANCIAL ADMIN	20,000	20,000	7,216.85	231.13	.00	12,783.15	36.1%
08404 GEN GOVT-LAW	_						
08404 310 LEGAL SERVICE	15,000	15,000	-4,055.76	2,720.00	.00	19,055.76	-27.0%

* munis:

|P 21 |glytdbud

04/20/2023 11:11 swiesner

.

ACCOUNTS FOR: 08 SEWER FUND	ORIGINAL APPROP	REVISED BUDGET	YTD ACTUAL	MTD ACTUAL	ENCUMBRANCES	AVAILABLE BUDGET	PCT USED
TOTAL GEN GOVT-LAW	15,000	15,000	-4,055.76	2,720.00	.00	19,055.76	-27.0%
08408 GEN GOVT-ENGINEER							
08408 310 ENGINEERING SERVICES	30,000	30,000	.00	.00	.00	30,000.00	.0%
TOTAL GEN GOVT-ENGINEER	30,000	30,000	.00	.00	.00	30,000.00	.0%
08409 GEN GOVT-BUILDNGS & PLANT	_						
08409 383 RENTAL OF BUILDING	127,200	127,200	63,600.00	.00	.00	63,600.00	50.0%
TOTAL GEN GOVT-BUILDNGS & PLANT	127,200	127,200	63,600.00	.00	.00	63,600.00	50.0%
08429 GENERAL EXP -WASTEWTR COLL							
08429 130 SALARY ADMIN 08429 140 SALARIES & WAGES 08429 151 WAGES- VEHICLE MECHANIC 08429 161 OASDI 08429 163 MEDICARE 08429 20 OPERATING SUPPLIES 08429 238 UNIFORMS 08429 300 AMBLER WASTEWATER TREATM 08429 300 COMMUNICATIONS 08429 300 COMMUNICATIONS 08429 300 FUBLIC UTILITY SERVICES 08429 360 FUBLIC UTILITY SERVICES 08429 371 REPAIR/MAINT PUMPING STA 08429 372 REP/MNT MANHOLES & LINES 08429 373 REP/MNT VEHICLES, EQUIPM 08429 374 FUEL/ GASOLINE/ DIESEL 08429 450 CONTRACTED SERVICES 08429 730 TREATMENT PLANT CAPITAL	140,335214,91823,6251,46534330,0005,80017,46417,00030,00025,00025,00020,00020,000320,000	$140,335 \\ 214,918 \\ 23,625 \\ 1,465 \\ 343 \\ 30,000 \\ 2,500 \\ 950,000 \\ 5,800 \\ 17,464 \\ 17,000 \\ 30,000 \\ 25,000 \\ 20,000 \\ 7,000 \\ 60,000 \\ 320,000 \\ 320,000 \\ \end{array}$	$\begin{array}{c} 20,549.42\\ 27,528.43\\ 3,460.14\\ 3,365.19\\ 840.18\\ 12,650.84\\ 858.86\\ 264,828.29\\ 1,426.92\\ 4,682.00\\ 3,020.86\\ 4,981.37\\ .00\\ 12,203.32\\ 1,004.10\\ 26,510.00\\ .00\\ \end{array}$	$\begin{array}{c} 7,604.24\\ 844.26\\ 462.92\\ 822.11\\ 245.33\\ 9,021.46\\ 815.56\\ 264,828.29\\ 567.83\\ .00\\ 1,978.29\\ 1,185.00\\ .00\\ 7,837.73\\ 1,004.10\\ 8,862.50\\ .00\\ \end{array}$	- 00 - 00 - 00 - 00 - 00 - 00 - 00 - 00	119,785.58 $187,389.57$ $20,164.86$ $-1,900.19$ -497.18 $17,349.16$ $1,641.14$ $685,171.71$ $4,373.08$ $12,782.00$ $13,979.14$ $25,018.63$ $25,000.00$ $7,796.68$ $5,995.90$ $33,490.00$ $320,000.00$	$\begin{array}{c} 14.6\%\\ 5\%\\ 228.6\%\\ 2245.24\%\\ 434.24\%\\ 245.24\%\\ 245.24\%\\ 17.6\%\\ 16.0\%\\ 14.3\%\\ 44.2\%\\ 14.3\%\\ 20\%$
TOTAL GENERAL EXP -WASTEWTR COLL	1,865,450	1,865,450	387,909.92	306,079.62	.00	1,477,540.08	20.8%
08486 INSURANCE	_						
08486 354 WORKER'S COMPENSATN CNTR	1,318	1,318	661.36	330.68	.00	656.64	50.28

a tyler erp solution

04/20/2023 11:11 swiesner

Lower Gwynedd Township YEAR-TO-DATE BUDGET REPORT

|P 22 |glytdbud

FOR 2023 03

.

ACCOUNTS	FOR: SEWER FUND	ORIGINAL APPROP	REVISED BUDGET	YTD ACTUAL	MTD ACTUAL	ENCUMBRANCES	AVAILABLE BUDGET	PCT USED
TOTA	L INSURANCE	1,318	1,318	661.36	330.68	.00	656.64	50.2%
08487 EMP	LOYEE BENEFITS							
08487 153 08487 156 08487 157 08487 158 08487 161 08487 163 08487 197	HEALTH INSURANCE HEALTH CONTINGENCY FUND	7,445 96,781 2,225 2,616 162 38 6,246	7,445 96,781 2,225 2,616 162 38 6,246	1,208.32 31,272.48 45.34 .00 .00 2,595.11	623.59 23,217.73 -772.60 .00 .00 .00 678.08	- 00 - 00 - 00 - 00 - 00 - 00	6,236.68 65,508.52 2,179.66 2,616.00 162.00 38.00 3,650.89	16.2% 32.3% 2.0% .0% .0% 41.5%
TOTA	L EMPLOYEE BENEFITS	115,513	115,513	35,121.25	23,746.80	.00	80,391.75	30.4%
08492 INT	ERFUND OPERATNG TRANS							
08492 010 08492 090	TRANS TO GENERAL FUND TRANSFER TO SEWER CAP RE	7,877 600,000	7,877 600,000	.00	- 00 - 00	.00	7,877.00 600,000.00	.0% .0%
TOTA	L INTERFUND OPERATNG TRANS	607,877	607,877	.00	.00	.00	607,877.00	.0%
TOTA	L SEWER FUND	-121,810	-121,810	-304,178.70	324,809.94	.00	182,368.70	249.7%
	TOTAL REVENUES TOTAL EXPENSES		-2,904,168 2,782,358	-794,632.32 490,453.62	-8,298.29 333,108.23	.00	-2,109,535.68 2,291,904.38	

**** munis

04/20/2023 11:11 swiesner P 23 glytdbud

ACCOUNTS FOR: 09 SEWER CAPITAL RESERVE	ORIGINAL APPROP	REVISED BUDGET	YTD ACTUAL	MTD ACTUAL	ENCUMBRANCES	AVAILABLE BUDGET	PCT USED
09341 INTEREST EARNINGS	_						
09341 000 INTEREST EARNINGS	-84,000	-84,000	-44,371.25	-15,679.46	.00	-39,628.75	52.8%
TOTAL INTEREST EARNINGS	-84,000	-84,000	-44,371.25	-15,679.46	.00	-39,628.75	52.8%
09392 TRANSFER FROM							
09392 080 TRANSFER FROM SEWER FUND	-600,000	-600,000	.00	.00	.00	-600,000.00	.0%
TOTAL TRANSFER FROM	-600,000	-600,000	.00	.00	.00	-600,000.00	.0%
09409 BUILDING AND PLAN	_						
09409 700 CAPITAL IMPROVEMENT BUIL	12,500	12,500	.00	.00	.00	12,500.00	.0%
TOTAL BUILDING AND PLAN	12,500	12,500	.00	.00	.00	12,500.00	.0%
09429 PUBLC WORKS-WASTEWTR COLL							
09429 740 CAPITAL PURCHASES	70,000	70,000	.00	.00	.00	70,000.00	.0%
TOTAL PUBLC WORKS-WASTEWTR COLL	70,000	70,000	.00	.00	.00	70,000.00	.0%
09439 CONSTRUCTION & REBUILDING							
09439 000 INFRASTRUCTURE REBUILDIN	542,000	542,000	5,370.00	5,370.00	.00	536,630.00	1.0%
TOTAL CONSTRUCTION & REBUILDING	542,000	542,000	5,370.00	5,370.00	.00	536,630.00	1.0%
TOTAL SEWER CAPITAL RESERVE	-59,500	-59,500	-39,001.25	-10,309.46	.00	-20,498.75	65.5%
TOTAL REVENUES TOTAL EXPENSES	-684,000 624,500	-684,000 624,500	-44,371.25 5,370.00	-15,679.46 5,370.00	.00 .00	-639,628.75 619,130.00	

* munis

04/20/2023 11:11 swiesner

|P 24 |glytdbud

. .

FOR: ACQUISITION OF OPEN SPACE	ORIGINAL APPROP	REVISED BUDGET	YTD ACTUAL	MTD ACTUAL	ENCUMBRANCES	AVAILABLE BUDGET	PCT USED
TEREST EARNINGS	_						
0 INTEREST EARNING	-48,000	-48,000	-24,988.76	-8,831.92	.00	-23,011.24	52.1%
AL INTEREST EARNINGS	-48,000	-48,000	-24,988.76	-8,831.92	.00	-23,011.24	52.1%
PROVEMENTS TO OPENSPACE							
0 PROF SERVICES - PLANNING	65,000	65,000	.00	.00	.00	65,000.00	.0%
AL IMPROVEMENTS TO OPENSPACE	65,000	65,000	.00	.00	.00	65,000.00	.0%
AL ACQUISITION OF OPEN SPACE	17,000	17,000	-24,988.76	-8,831.92	.00	41,988.76	-147.0%
TOTAL REVENUES TOTAL EXPENSES	-48,000 65,000	-48,000 65,000	-24,988.76 .00	-8,831.92 .00	.00	-23,011.24 65,000.00	
	ACQUISITION OF OPEN SPACE TEREST EARNINGS 0 INTEREST EARNING AL INTEREST EARNINGS PROVEMENTS TO OPENSPACE 0 PROF SERVICES - PLANNING AL IMPROVEMENTS TO OPENSPACE AL ACQUISITION OF OPEN SPACE TOTAL REVENUES	ACQUISITION OF OPEN SPACE APPROP TEREST EARNINGS -48,000 0 INTEREST EARNING -48,000 AL INTEREST EARNINGS -48,000 PROVEMENTS TO OPENSPACE -48,000 0 PROF SERVICES - PLANNING 65,000 AL IMPROVEMENTS TO OPENSPACE 65,000 AL ACQUISITION OF OPEN SPACE 17,000 TOTAL REVENUES -48,000	ACQUISITION OF OPEN SPACE APPROP BUDGET TEREST EARNINGS 0 INTEREST EARNING -48,000 -48,000 AL INTEREST EARNINGS -48,000 -48,000 PROVEMENTS TO OPENSPACE 0 PROF SERVICES - PLANNING 65,000 65,000 AL IMPROVEMENTS TO OPENSPACE 65,000 65,000 AL ACQUISITION OF OPEN SPACE 17,000 17,000 TOTAL REVENUES -48,000 -48,000	ACQUISITION OF OPEN SPACE APPROP BUDGET VID ACTUAL TEREST EARNINGS 0 INTEREST EARNING -48,000 -24,988.76 AL INTEREST EARNINGS -48,000 -48,000 -24,988.76 PROVEMENTS TO OPENSPACE 0 PROF SERVICES - PLANNING 65,000 65,000 .00 AL IMPROVEMENTS TO OPENSPACE 65,000 65,000 .00 AL ACQUISITION OF OPEN SPACE 17,000 17,000 -24,988.76 TOTAL REVENUES -48,000 -48,000 -24,988.76	ACQUISITION OF OPEN SPACE APPROP BUDGET YTD ACTUAL MTD ACTUAL TEREST EARNINGS -48,000 -48,000 -24,988.76 -8,831.92 0 INTEREST EARNINGS -48,000 -48,000 -24,988.76 -8,831.92 AL INTEREST EARNINGS -48,000 -48,000 -24,988.76 -8,831.92 PROVEMENTS TO OPENSPACE -48,000 -65,000 .00 .00 0 PROF SERVICES - PLANNING 65,000 65,000 .00 .00 AL IMPROVEMENTS TO OPENSPACE 65,000 65,000 .00 .00 AL ACQUISITION OF OPEN SPACE 17,000 17,000 -24,988.76 -8,831.92 TOTAL REVENUES -48,000 -48,000 -24,988.76 -8,831.92	ACQUISITION OF OPEN SPACE APPROP BUDGET YTD ACTUAL MTD ACTUAL ENCOMBRANCES TEREST EARNINGS -48,000 -48,000 -24,988.76 -8,831.92 .00 AL INTEREST EARNINGS -48,000 -48,000 -24,988.76 -8,831.92 .00 PROVEMENTS TO OPENSPACE -48,000 -48,000 -24,988.76 -8,831.92 .00 0 PROF SERVICES - PLANNING 65,000 65,000 .00 .00 .00 AL IMPROVEMENTS TO OPENSPACE 65,000 65,000 .00 .00 .00 AL ACQUISITION OF OPEN SPACE 17,000 17,000 -24,988.76 -8,831.92 .00 TOTAL REVENUES -48,000 -48,000 -24,988.76 -8,831.92 .00	ACQUISITION OF OPEN SPACE APPROP BUDGET YTD ACTUAL MTD ACTUAL ENCOMBRANCES BUDGET TEREST EARNINGS -48,000 -48,000 -24,988.76 -8,831.92 .00 -23,011.24 AL INTEREST EARNINGS -48,000 -48,000 -24,988.76 -8,831.92 .00 -23,011.24 PROVEMENTS TO OPENSPACE -48,000 -48,000 -24,988.76 -8,831.92 .00 -23,011.24 0 PROF SERVICES - PLANNING 65,000 65,000 .00 .00 65,000.00 AL IMPROVEMENTS TO OPENSPACE 65,000 65,000 .00 .00 .00 65,000.00 AL ACQUISITION OF OPEN SPACE 17,000 17,000 -24,988.76 -8,831.92 .00 41,988.76 TOTAL REVENUES -48,000 -24,988.76 -8,831.92 .00 -23,011.24

				1.0	Land	• m	unis: er erp solution
	ower Gwynedd Towns EAR-TO-DATE BUDGET						P 25 glytdbud
FOR 2023 03							
ACCOUNTS FOR: 30 CAPITAL RESERVE FUND	ORIGINAL APPROP	REVISED BUDGET	YTD ACTUAL	MTD ACTUAL	ENCUMBRANCES	AVAILABLE BUDGET	PCT USED
30341 INTEREST EARNINGS							
30341 000 INTEREST EARNINGS	-100,000	-100,000	-54,016.17	-19,390.26	.00	-45,983.83	54.0%
TOTAL INTEREST EARNINGS	-100,000	-100,000	-54,016.17	-19,390.26	.00	-45,983.83	54.0%
30354 CAPITAL, OPERATING GRANTS							
30354 090 GROWING GREENER PLUS GRA	-203,120	-203,120	.00	.00	.00	-203,120.00	.0%
TOTAL CAPITAL, OPERATING GRANT	s -203,120	-203,120	.00	.00	.00	-203,120.00	.0%
30391 FIXED ASSETS PROCEEDS							
30391 000 SALE OF FIXED ASSETS	-25,000	-25,000	.00	.00	.00	-25,000.00	.0%
TOTAL FIXED ASSETS PROCEEDS	-25,000	-25,000	.00	.00	.00	-25,000.00	.0%
30392 INTERFUND OPERATING TRANS							
30392 010 INTERFUND OPERATING TRAN	-600,000	-600,000	-600,000.00	-600,000.00	.00	.00	100.0%
TOTAL INTERFUND OPERATING TRAN	rs -600,000	-600,000	-600,000.00	-600,000.00	.00	.00	100.0%
30401 GEN GOVT-EXECUTIVE							
30401 700 ADMIN. CAP. PURCHASES 30401 900 EXPENDITURES - ARPA FUNI	12,852	12,852 1,080,000	.00 .00	-00	.00	12,852.00 1,080,000.00	.0% .0%
TOTAL GEN GOVT-EXECUTIVE	1,092,852	1,092,852	.00	.00	.00	1,092,852.00	.0%
30407 DATA PROCESSING							
30407 740 COMPUTER SYSTEM UPGRADES	5 14,100	14,100	.00	.00	.00	14,100.00	.0%

1

.

* munis

|P 26 |glytdbud

04/20/2023 11:11 swiesner

PORT

FOR 2023 03

ACCOUNTS FOR: 30 CAPITAL RESERVE FUND	ORIGINAL APPROP	REVISED BUDGET	YTD ACTUAL	MTD ACTUAL	ENCUMBRANCES	AVAILABLE BUDGET	PCT USED
TOTAL DATA PROCESSING	14,100	14,100	.00	.00	.00	14,100.00	.0%
30409 GEN GOVT-BUILDNGS & PLANT	20. ×						
30409 721 IMPROVEMENT TO TWP. PROP	125,000	125,000	270.00	270.00	.00	124,730.00	.2%
TOTAL GEN GOVT-BUILDNGS & PLANT	125,000	125,000	270.00	270.00	.00	124,730.00	.2%
30410 GEN GOVT-POLICE							
30410 700 POLICE CAP. IMPROVEMENT	204,000	204,000	.00	.00	.00	204,000.00	.0%
TOTAL GEN GOVT-POLICE	204,000	204,000	.00	.00	.00	204,000.00	.0%
30430 PUB WORKS-HIGHWAY RDS STS	_						
30430 700 CAPITAL PURCHASE, HIGHWA	113,000	113,000	.00	.00	.00	113,000.00	.0%
TOTAL PUB WORKS-HIGHWAY RDS STS	113,000	113,000	.00	.00	.00	113,000.00	.0%
30439 CONSTRUCTION & REBUILDING	_						
30439 000 INFRASTRUCTURE REBUILDIN 30439 300 PROFESSIONAL SERVICES 30439 721 OLD BETHLEHEM PIKE CULVE 30439 722 PEDESTRIAN BRIDGES	4,000 50,000 530,000	4,000 50,000 530,000	.00 7,142.54 848.29 450.00	.00 7,142.54 848.29 450.00	.00 .00 .00	4,000.00 42,857.46 -848.29 529,550.00	.0% 14.3% 100.0% .1%
TOTAL CONSTRUCTION & REBUILDING	584,000	584,000	8,440.83	8,440.83	.00	575,559.17	1.4%
30454 PARKS							
30454 600 PARK IMPROVEMENTS	589,000	589,000	15,474.86	15,474.86	.00	573,525.14	2.6%
TOTAL PARKS	589,000	589,000	15,474.86	15,474.86	.00	573,525.14	2.6%

· ·

					Cardon .		IUNIS'
04/20/2023 11:11 swiesner	Lower Gwynedd Towns YEAR-TO-DATE BUDGET	ship I REPORT					P 27 glytdbud
FOR 2023 03							
ACCOUNTS FOR: 30 CAPITAL RESERVE FUND	ORIGINAL APPROP	REVISED BUDGET	YTD ACTUAL	MTD ACTUAL	ENCUMBRANCES	AVAILABLE BUDGET	PCT USED
30492 INTERFUND OPERATING TRANS							
30492 310 TRANSFER TO STORM WATE	R 203,120	203,120	.00	.00	.00	203,120.00	.0%
TOTAL INTERFUND OPERATING TR	ANS 203,120	203,120	.00	.00	.00	203,120.00	.0%
TOTAL CAPITAL RESERVE FUND	1,996,952	1,996,952	-629,830.48	-595,204.57	.00	2,626,782.48	-31.5%
TOTAL REV TOTAL EXP		-928,120 2,925,072	-654,016.17 24,185.69	-619,390.26 24,185.69	.00 .00	-274,103.83 2,900,886.31	

.

.

2

view munis

04/20/2023 11:11 swiesner

Lower Gwynedd Township YEAR-TO-DATE BUDGET REPORT

|P 28 |glytdbud

1

ACCOUNTS FOR: 31 STORMWATER MANAGEMENT	ORIGINAL APPROP	REVISED BUDGET	YTD ACTUAL	MTD ACTUAL	ENCUMBRANCES	AVAILABLE BUDGET	PCT USED
31341 INTEREST EARNINGS							
31341 000 INTEREST EARNINGS	-7,200	-7,200	-3,747.85	-1,325.35	.00	-3,452.15	52.1%
TOTAL INTEREST EARNINGS	-7,200	-7,200	-3,747.85	-1,325.35	.00	-3,452.15	52.1%
31387 CONTRIBUTIONS							
31387 100 TREE CONTRIBUTION 31387 200 STORMWATER FEES	-361,500	-361,500 -90,000	-00	- 00	.00 .00	-361,500.00 -90,000.00	.0% .0%
TOTAL CONTRIBUTIONS	-451,500	-451,500	.00	.00	.00	-451,500.00	.0%
31392 INTERFUND OPERATING TRANS							
31392 300 TRANSFER FROM CAPITAL RE	-203,120	-203,120	.00	.00	.00	-203,120.00	.0%
TOTAL INTERFUND OPERATING TRANS	-203,120	-203,120	.00	.00	.00	-203,120.00	.0%
31446 STORMWATER MANAGEMENT	_						
31446 001 COMPLIANCE REQUIREMENTS 31446 101 SWM PROJECTS 31446 102 SWM REPAIRS & UPGRADES 31446 104 SWM OTHER 31446 450 CONTRACTED SERVICES	60,000 69,500 300,000 15,000 4,000	60,000 69,500 300,000 15,000 4,000	5,759.30 1,267.50 .00 .00	3,259.30 1,267.50 .00 .00	.00 .00 .00 .00	54,240.70 68,232.50 300,000.00 15,000.00 4,000.00	9.6% 1.8% .0% .0%
TOTAL STORMWATER MANAGEMENT	448,500	448,500	7,026.80	4,526.80	.00	441,473.20	1.6%
TOTAL STORMWATER MANAGEMENT	-213,320	-213,320	3,278.95	3,201.45	.00	-216,598.95	-1.5%
TOTAL REVENUES TOTAL EXPENSES	-661,820 448,500	-661,820 448,500	-3,747.85 7,026.80	-1,325.35 4,526.80	.00	-658,072.15 441,473.20	

www.munis

04/20/2023 11:11 swiesner Lower Gwynedd Township YEAR-TO-DATE BUDGET REPORT |P 29 |glytdbud

.

ACCOUNTS FOR: 33 TRAFFIC IMPACT FUND	ORIGINAL APPROP	REVISED BUDGET	YTD ACTUAL	MTD ACTUAL	ENCUMBRANCES	AVAILABLE BUDGET	PCT USED
33341 INTEREST EARNED							
33341 000 INTEREST EARNED	-36,000	-36,000	-17,929.39	-6,348.01	.00	-18,070.61	49.8%
TOTAL INTEREST EARNED	-36,000	-36,000	-17,929.39	-6,348.01	.00	-18,070.61	49.8%
33354 GRANTS	_						
33354 001 GREEN LIGHT GO/ARLE GRAN 33354 003 MULTIMODAL GRANT PHASE 2	-430,035 -1,964,316	-430,035 -1,964,316	- 00 - 00	.00	.00	-430,035.00 -1,964,316.00	.0% .0%
TOTAL GRANTS	-2,394,351	-2,394,351	.00	.00	.00	-2,394,351.00	.0%
33357 COUNTY AND LOCAL GRANTS	_						
33357 190 LOCAL PROJECT CONTRIBUTI	-45,000	-45,000	.00	.00	.00	-45,000.00	.0%
TOTAL COUNTY AND LOCAL GRANTS	-45,000	-45,000	-00	.00	.00	-45,000.00	.0%
33361 GENERAL GOVERNMENT	_						
33361 360 IMPACT FEE	-361,500	-361,500	.00	.00	.00	-361,500.00	.0%
TOTAL GENERAL GOVERNMENT	-361,500	-361,500	.00	.00	.00	-361,500.00	.0%
33392 INTERFUND OPERATING TRANSFERS							
33392 010 TRANSFER FROM GENERAL FU	-700,000	-700,000	.00	.00	.00	-700,000.00	.0%
TOTAL INTERFUND OPERATING TRANSFE	-700,000	-700,000	.00	.00	.00	-700,000.00	.0%
33402 GEN GOVT-FINANCIAL ADMIN	_						
33402 400 TRAFFIC ACT 209 STUDY	60,000	60,000	10,883.11	10,883.11	.00	49,116.89	18.1%

**** munis a tyler erp solution

04/20/2023 11:11 swiesner

|Lower Gwynedd Township |YEAR-TO-DATE BUDGET REPORT

|P 30 |glytdbud

.

ACCOUNTS FOR: 33 TRAFFIC IMPACT FUND	ORIGINAL APPROP	REVISED BUDGET	YTD ACTUAL	MTD ACTUAL	ENCUMBRANCES	AVAILABLE BUDGET	PCT USED
TOTAL GEN GOVT-FINANCIAL ADMIN	60,000	60,000	10,883.11	10,883.11	.00	49,116.89	18.1%
33433 PUBLIC WORKS - TRAFFIC							
33433 200 MULTIMODAL PHASE 2 EXPEN	3,065,000	3,065,000	38,393.02	38,393.02	.00	3,026,606.98	1.3%
TOTAL PUBLIC WORKS - TRAFFIC	3,065,000	3,065,000	38,393.02	38,393.02	.00	3,026,606.98	1.3%
33439 CONSTRUCTION & REBUILDING							
33439 000 INFRASTRUCTURE REBUILDIN	690,445	690,445	5,353.38	5,353.38	.00	685,091.62	.8%
TOTAL CONSTRUCTION & REBUILDING	690,445	690,445	5,353.38	5,353.38	.00	685,091.62	.8%
TOTAL TRAFFIC IMPACT FUND	278,594	278,594	36,700.12	48,281.50	.00	241,893.88	13.2%
TOTAL REVENUES TOTAL EXPENSES	-3,536,851 3,815,445	-3,536,851 3,815,445	-17,929.39 54,629.51	-6,348.01 54,629.51	.00	-3,518,921.61 3,760,815.49	
TOTAL REVENUES	-3,536,851	-3,536,851	-17,929.39	-6,348.01	.00	-3,518,921.61	13.

							nunis [.]
04/20/2023 11:11 I swiesner Y	Lower Gwynedd Towns YEAR-TO-DATE BUDGET	hip REPORT					P 31 glytdbud
FOR 2023 03 ACCOUNTS FOR: 35 HIGHWAY AID FUND	ORIGINAL APPROP	REVISED BUDGET	YTD ACTUAL	MTD ACTUAL	ENCUMBRANCES	AVAILABLE BUDGET	PCT USED
35341 INTEREST EARNINGS							
35341 000 INTEREST EARNINGS	-16,000	-16,000	-4,567.27	-2,538.69	.00	-11,432.73	28.5%
TOTAL INTEREST EARNINGS	-16,000	-16,000	-4,567.27	-2,538.69	.00	-11,432.73	28.5%
35355 STATE SHARED REV & ENTLMT							
35355 050 MOTOR VEHICLE FUEL TAXES	-363,634	-363,634	-368,867.51	-368,867.51	.00	5,233.51	101.4%
TOTAL STATE SHARED REV & ENTLM	MT -363,634	-363,634	-368,867.51	-368,867.51	.00	5,233.51	101.4%
35432 SNOW & ICE REMOVAL							
35432 200 SUPPLIES	30,000	30,000	6,527.77	.00	.00	23,472.23	21.8%
TOTAL SNOW & ICE REMOVAL	30,000	30,000	6,527.77	.00	.00	23,472.23	21.8%
35439 CONSTRUCTION & REBUILDING							
35439 000 HIGHWAY CONST & REBUILD	I 483,000	483,000	.00	.00	.00	483,000.00	.0%
TOTAL CONSTRUCTION & REBUILDIN	NG 483,000	483,000	.00	.00	.00	483,000.00	.0%
TOTAL HIGHWAY AID FUND	133,366	133,366	-366,907.01	-371,406.20	.00	500,273.01	-275.1%
TOTAL REVEN TOTAL EXPEN		-379,634 513,000	-373,434.78 6,527.77	-371,406.20	.00	-6,199.22 506,472.23	

5

P

.

Lower Gwynedd Township YEAR-TO-DATE BUDGET REPORT

**** munis a tyler erp solution

|P 32 |glytdbud

101

ACCOUNTS FOR: 61 OPEB FUND	ORIGINAL APPROP	REVISED BUDGET	YTD ACTUAL	MTD ACTUAL	ENCUMBRANCES	AVAILABLE BUDGET	PCT USED
61487 EMPLOYEE BENEFITS							
61487 100 OPEB PENSION BENEFIT	0	0	2,559.78	853.26	.00	-2,559.78	100.0%
TOTAL EMPLOYEE BENEFITS	0	0	2,559.78	853.26	.00	-2,559.78	100.0%
TOTAL OPEB FUND	0	0	2,559.78	853.26	.00	-2,559.78	100.0%
TOTAL EXPENSES	0	0	2,559.78	853.26	.00	-2,559.78	

					A state	Land		nunis [.]
04/20/2023 11:11 swiesner	Lower YEAR-T	Gwynedd Town O-DATE BUDGE	ship T REPORT					P 33 glytdbud
FOR 2023 03								
		ORIGINAL APPROP	REVISED BUDGET	YTD ACTUAL	MTD ACTUAL	ENCUMBRANCES	AVAILABLE BUDGET	PCT USED
	GRAND TOTAL	1,625,082	1,625,082	-1,340,542.87	105,358.40	.00	2,965,624.87	-82.5%

.

\$,

** END OF REPORT - Generated by Steve Wiesner **

LOWER GWYNEDD TOWNSHIP BOARD OF SUPERVISORS REGULAR MEETING TUESDAY, APRIL 11, 2023

SUPERVISORS:

Danielle A. Duckett, Chairman Michael Twersky, Vice Chair Janine Martin Kathleen Hunsicker Tessie McNeely

STAFF:

Mimi Gleason, Interim Township Manager Jamie Worman, Assistant Township Manager Michelle Farzetta, Administrative Assistant Neil Stein, Esq., Solicitor Fred Zollers, Director Public Works Mike Gargan, Police Lieutenant Melinda Haldeman, Finance Director Jim Hersh, Township Engineer, Gilmore Associates Chad Dixson, Traffic Engineer, McMahon a Bowman Company

Call to Order and Pledge of Allegiance

The Chair called the hybrid meeting to order at 7:00pm at the Lower Gwynedd Township Building and virtually on Zoom and led those in attendance in the pledge of allegiance.

ANNOUNCEMENTS AND PRESENTATIONS

The Board of Supervisors met in executive session prior to tonight's meeting to discuss matters of personnel and litigation.

PUBLIC COMMENTS

There was no public comment made.

BUILDING AND ZONING

Presentation of Gwynedd Mercy Academy High School Land Development (#22-07LD)

Christen Pionzio from HRMM&L spoke on behalf of Gwynedd Mercy High School. The proposed project is to construct a 20,000 square foot addition and associated improvements. The space would be used for programs, a cafeteria, counseling space and storage. Ms. Pionzio went over the review letters from the Fire Marshal, Gilmore and McMahon. The Fire Marshal asked for a sprinkler system in the proposed addition and to retrofit sprinklers into the existing building. He also asked for

Board of Supervisors Minutes April 11, 2023

sidewalk connections around the building in case of an evacuation. Last he asked for a remote hook up for water. McMahon has asked for stop bars and paint markings at the entrance of Evans Road. No traffic impact study was needed, as enrollment is not increasing.

There was an extensive conversation regarding the existing trail system and sidewalks.

Gwynedd Mercy is asking for a waiver for sidewalks and trails along Sumneytown Pike and Evans Road. Gwynedd Mercy would like to continue to use the existing trail connections on both the high school and university property. The purpose of this is to keep unwanted visitors off the campus. Several supervisors are concerned about this waiver request as it could cause a problem in the future with walkability plans for the township. Mr. Stein suggested offering an easement for future trail installation. Ms. Pionzio said she would need to speak with her clients and the Sisters of Mercy, as part of the fields used by the high school where sidewalks and/or trails could be installed is owned by them. Mr. Twersky suggested going back to her clients and working on a possible easement. There was then a discussion regarding the street trees along Evans Road. Ms. Pionzio stated that the numbers match what is required, however they are asking for a partial waiver, as the trees are not in the proper formation. When asked if more trees could be added representatives stated that it might be possible to add 5-8 trees off the entrance drive. Ms. Pionzio is going to speak with the Board of Directors for Gwynedd Mercy High School and will return at the next BOS meeting.

Resolution 2022-29: Wissahickon School District Turf Field (#22-04LD)Extension

The Wissahickon School District received preliminary/final approval of land development application #22-04, a plan to remove existing baseball and softball fields and replace them with synthetic turf fields in December 2022. All applicable fees and escrows must be paid within 90 days of the resolution date. The school district is requesting a sixty-day extension so they can finalize financing for the project. Ms. Duckett made a motion, seconded by Ms. McNeely to approve the extension. Motion passed 5-0.

GENERAL BUSINESS

Discussion About Tax Credits for Volunteer Firefighters

Ms. Gleason explained that in an effort to gain more participation within the volunteer fire companies we are looking to provide an earned income tax credit to up to \$1000 to those eligible for Lower Gwynedd tax credits. To qualify for the credit volunteers must be "active" within the Wissahickon and North Penn Fire companies. There are neighboring municipalities who currently offer this tax credit. After some discussion among the BOS, they felt that this would be a good starting point to gain volunteers and show appreciation for the volunteer firefighters. Ms. Duckett made a motion authorizing Mr. Stein to draft an ordinance for the EIT tax credit for volunteer fire fighters, seconded by Mr. Twersky. Motion passed 5-0. Ms. Gleason stated that she will work with the fire companies on the criteria that needs to be met in order to be eligible for this credit via a resolution. Mr. Stein stated that he has also started working on necessary criteria.

Proclamation to Celebrate Arbor Day on April 28, 2023 as Part of the Arbor Day Foundation's Tree City USA Program

Ms. Duckett stated that as a Tree City we will celebrate Arbor Day again on April 28th of this year. Ms. Hunsicker made a motion, seconded by Ms. Duckett to approve the celebration. Motion passed 5-0. Ms. McNeely thanked Ms. Worman for helping with the Tree City process.

Authorize Opioid Settlement Fund Agreement

Ms. Gleason explained that in 2022 the township executed agreements for participation in the opioid settlement. There is another round of funding available that the county is again asking municipalities to participate in the settlement. Ms. Duckett made a motion, seconded by Ms. Martin to sign the participation agreements. Motion passed 5-0.

Authorize Contract with Sewer Specialty Services in the amount of \$51,764 for Cleaning, Televising and Repair of Sanitary Sewer Lines

Gilmore Associates has solicited a quote from Sewer Specialty Services for cleaning, inspection and repairs of the sanitary sewer collection and conveyance system for infiltration and inflow. Mr. Hersh stated that they will be working on a portion of Brookside Avenue and Francis Avenue. They will then move to the Village of Penllyn, Wissahickon, Trewellyn and Gwynedd Avenue. The total cost for this service will not exceed \$51,674.00. Ms. Duckett made a motion, seconded by Mr. Twersky to approve this contract with Sewer Specialty Services. Motion passed 5-0.

Authorize Purchase of Audio/Visual Equipment from Delco Solutions LLC in the amount of \$7,400 for the Caucus Meeting Room

Ms. Worman explained that recently more committees have been using the Caucus room for meetings. This room does not have the proper equipment to facilitate the virtual component of these meetings. This is becoming an issue as staff has a difficult time preparing minutes and residents have problems participating in the meetings virtually. Delco Solutions installed the current system we have in both meeting areas. They have provided us with a proposal for \$7,400 to install an HD conference room system, camera, and microphones, which are necessary to equip the Caucus room with video conferencing amenities. This project was not in the budget, but there are funds available that can be allocated to this project. Ms. Martin mentioned that having the public attend meetings in the Caucus room can be difficult as they ae not necessarily comfortable sitting around the table. She asked if it would be possible to get some information on having a set up for smaller groups in the main room. Possibly a table up front with microphones for committee members and then the public could sit in the audience. Mr. Twersky asked staff if they felt equipment would be needed in the Fishbowl, which is a separate staff meeting room. Staff did not feel that would be necessary. There was also concern about the quality of the screens on each side of the main boardroom. They would like to have these also looked at when Delco comes out. Ms. Worman said she would follow up with Delco Solutions and see what options are available for the monitors. Ms. Duckett made a motion, seconded by Ms., Hunsicker to approve the proposal for the audio/visual upgrades to the Caucus room. Motion passed 5-0.

Approval of minutes - March 22, 2023

The BOS received the minutes from the March 22, 2023 meeting. There were no questions or comments. Ms. Duckett made a motion, seconded by Ms. McNeely to approve the minutes. Motion passed 4-0. (Ms. Hunsicker abstained due to her absence at that meeting.)

COMMITTEE REPORTS

No committees had met since the last BOS meeting.

Ms. McNeely congratulated the EAC on their successful battery collection event. She also called out Maureen Nunn and Rich Valiga for all their help with both the EAC and the Planning Commission.

Board of Supervisors Minutes April 11, 2023

Ms. Duckett asked about any upcoming events for Earth Day. Ms. Gleason stated that there will be a few trail clean ups this month. Check the website for dates.

STAFF UPDATES

Pen-Ambler Park Remediation Update

Mr. Zollers stated that they will begin working on drainage improvements at Pen-Ambler Park in May. During this time the parking lot will be closed. The project should take about a week, weather permitting. Mr. Hersh said the parking lot will then be paved in the fall.

Website Format Changes

Ms. Worman showed the changes that were made to the website homepage. A couple of the new features include color coded tabs at the bottom of the scrolling billboard making it easier for residents to locate information, and a more visually appealing layout.

Ms. Worman also stated that the County approved both grant extensions.

Ms. Gleason welcomed Melinda Haldeman the new Finance Director to the township.

SUPERVISORS COMMENTS

There were no comments for Ms. McNeely, Ms. Hunsicker or Ms. Martin.

Mr. Twersky reminded everyone that Little League Opening Day is this upcoming Saturday April 15th. He thanked public works for all their help getting the fields prepped. The Little League is very happy.

Ms. Duckett echoed Mr. Twersky's comments about opening day and invited everyone to come out.

Adjournment Time

Ms. Duckett made a motion at 8:15 to Adjourn the meeting, seconded by Ms. McNeely. Motion passed 5-0.

Respectfully submitted,

Michelle Farzetta Administrative Assistant